AGENDA B-5 February 2021



# ALASKA DEPARTMENT OF FISH AND GAME REPORT TO THE NORTH PACIFIC FISHERY MANAGEMENT COUNCIL

## **Fisheries**

Fisheries managed by the State of Alaska since the last Council report includes those for crab, scallop, and groundfish.

## Aleutian Islands Golden King Crab

The 2020/21 Aleutian Islands commercial golden king crab fishery opened August 1, 2020. The total allowable catch (TAC) for this stock is 6.61 million pounds and is apportioned east and west of 174° W longitude. For the 2020/21 fishing year the eastern TAC is 3.65 million pounds and the western TAC is 2.96 million pounds. Ten percent of the eastern Aleutian Islands golden king crab TAC is allocated to the Community Development Quota (CDQ) fishery and ten percent of the western Aleutian Islands golden king crab TAC is allocated to the Adak Community Allocation (ACA) fishery. To date, 3.5 million pounds have been harvested by three vessels in the eastern area and 1.6 million pounds have been harvested by three vessels in the eastern area (Figure 1). ACA harvest is confidential and is not included in the reported harvest. AIGKC fisheries close by regulation on April 30, 2021.

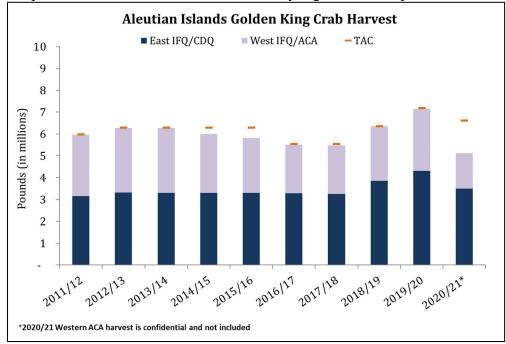
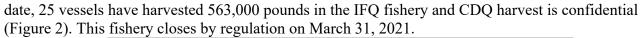


Figure 1. Aleutian Islands golden king crab harvest; 2011/12 – 2020/21 seasons.

## Eastern Bering Sea Tanner Crab

The 2020/21 Bering Sea District Tanner crab fishery opened on October 15, 2020, in the western area (West of 166° W longitude) with a TAC of 2.348 million pounds. A portion of this TAC, 234,800 pounds, is allocated to CDQ fisheries. The eastern area will remain closed for the 2020/21 season. To



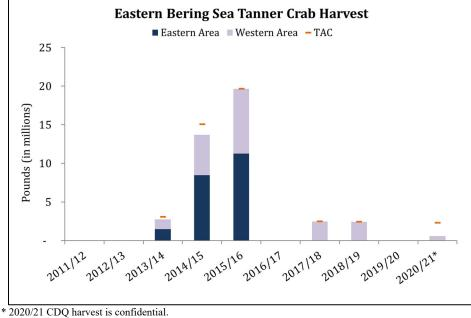
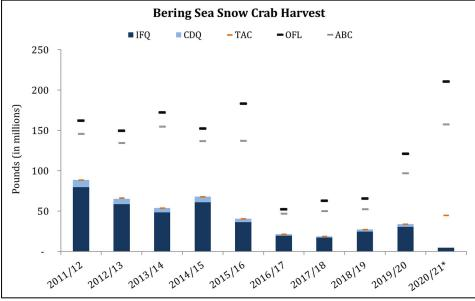


Figure 2. Eastern Bering Sea Tanner crab harvest; 2011/12 – 2020/21 seasons.

#### **Bering Sea Snow Crab**

The Bering Sea snow crab fishery opened on October 15, 2020 and will remain open through May 15, 2021 in the Eastern Subdistrict (between 166° W and 173° W longitude) and through May 31, 2020 in the Western Subdistrict (west of 173° W longitude). The 2020/21 snow crab TAC is 45.0 million pounds. Ten percent of the Bering Sea snow crab TAC is allocated to CDQ fisheries. To date, 27 vessels have harvested 4.6 million pounds in the IFQ fishery (10% of the total TAC) and CDQ harvest is confidential (Figure 3).



\* 2020/21 CDQ harvest is confidential.

Figure 3. Eastern Bering Sea Tanner crab harvest; 2011/12 – 2020/21 seasons.

## Scallop

Weathervane scallop fisheries in the Yakutat, Kodiak, Alaska Peninsula, Dutch Harbor, and the Bering Sea registration areas opened on July 1, 2020. The cumulative guideline harvest level (GHL) for the 2020/21 season is 277,500 pounds of shucked meats (Table 1). To date 226,130 pounds of shucked meats have been harvested, 82% of the 2020/21 GHL (Figure 4).

			Bycatch Limits (number of crab)	
<b>Registration Area</b>	District/Management Unit	GHL (pounds of shucked meat)	Tanner Crab	King Crab
Yakutat		145,000	N/A	N/A
Prince William	East Kayak Subsection	Closed for the 2020/21 season	N/A	N/A
Sound	West Kayak Subsection	Closed for the 2020/21 season	N/A	N/A
Cook Inlet	Kamishak Bay District	Closed for the 2020/21 season	N/A	N/A
Kodiak	Northeast District	15,000	9,000	25
	Shelikof District	40,000	20,000	25
	Southwest District	35,000	17,500	25
	Southeast District	15,000	9,000	25
	Semidi Islands District <sup>1</sup>	Exploratory Area (Commissioner's Permit)		
Alaska Peninsula	160° to 161° W. long	7,500	3,750	25
	Unimak Bight <sup>1</sup>	7,500	3,750	25
Dutch Harbor	Bering Sea waters	5,000	5,000	10
	Pacific Ocean waters	Closed for the 2020/21 season	N/A	N/A
Bering Sea			65,000	500
		7,500	C.opilio & hybrids	
			300,000	
Commissioner's Per				

Table 1. Weathervane scallop guideline harvest level and bycatch limits, by area for 2020/21.

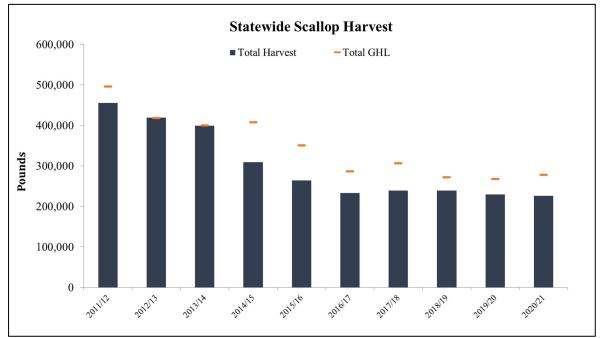


Figure 4. Statewide weathervane scallop harvest, 2011/12 - 2020/21.

## **Pacific Cod**

State-water Pacific cod fisheries are established in the Prince William Sound, Cook Inlet, Kodiak, Chignik, South Alaska Peninsula, and Bering Sea/Aleutian Islands Management Areas. Guideline Harvest Levels (GHLs) are calculated as a percentage of area ABCs and 2021 GHLs are as follows:

State Water Pacific Cod Guideline Harvest Level									
State Management Area	ABC and GHL percentage in regulation		Gear	2021 GHL (pounds)	2021 GHL (mt)				
Prince William Sound	EGOA - 25%		Jig/Pot	164,107	74				
			Longline	929,937	422				
Chignik	 CGOA - 25%	8.75%	Jig	263,428	119				
Chighik			Pot	2,370,849	1,075				
Kodiak		12.50%	Jig	1,881,626	853				
Noulak	COOA - 25%	12.30%	Pot	1,881,626	853				
Cook Inlet		3.75%	Jig	169,348	77				
			Pot	959,639	435				
South Alaska Peninsula	WGOA - 30%		Jig	792,267	359				
South Alaska Fellilisula			Pot	4,489,514	2,036				
Dutch Harbor Subdistrict	Bering Sea - 10%		Jig	100,000	45				
			Pot	27,292,000	12,379				
Aleutian Islands Subdistrict*	Aleutian Islands	- 39%	All	15,000,000	6,804				

\*AI Subdistrict GHL is capped at 15 million pounds (6,804 mt)

## Alaska Board of Fisheries

On January 25, 2021, the Board of Fisheries (Board) approved postponing its 2020/2021 meetings to 2021/2022 with dates to be determined at the March 8, 2021 Board meeting. The Board also approved keeping its current 2021/2022 meeting schedule as planned.

The postponed 2020/2021 meetings include those for Southeast and Yakutat Finfish and Shellfish, Prince William Sound/Upper Copper and Upper Susitna Rivers Finfish and Shellfish, and Statewide Shellfish (except Prince William Sound, Southeast, and Yakutat, but including Prince William Sound shrimp). Emerging issues for these meetings may be submitted as agenda change requests by August 23, 2021.

The Board extended the call for proposals for the scheduled 2021/2022 meetings until May 10, 2021 for Bristol Bay Finfish; Arctic, Yukon, Kuskokwim Finfish; Alaska Peninsula, Bering Sea, Aleutian Islands, and Chignik Finfish; and Statewide Finfish issues.