

Bering Strait

Marine Life and Subsistence Use Data Synthesis

NPFMC Ecosystem Committee – March 17, 2015
Henry Huntington (Pew Charitable Trusts)
Brandon Ahmasuk (Kawerak)
Chris Krenz (Oceana)

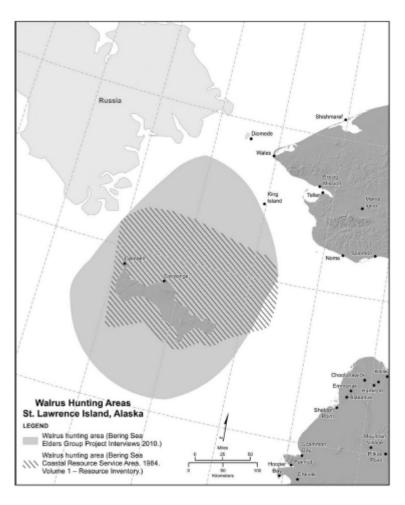
Subsistence harvest levels


| Village | Population | Per capita | Total |
|----------|------------|------------|------------|
| Akutan | 81 | 148 kg | 11,988 kg |
| Togiak | 801 | 137 kg | 68,637 kg |
| Emmonak | 788 | 218 kg | 171,184 kg |
| Savoonga | 695 | 403 kg | 280,085 kg |

(From Fall et al., 2013, DSR II; Bering Sea Project)

Times dozens of villages

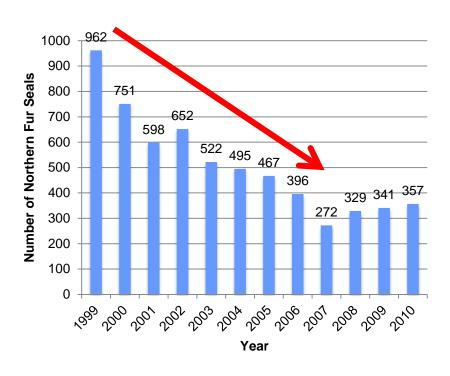
Subsistence use areas

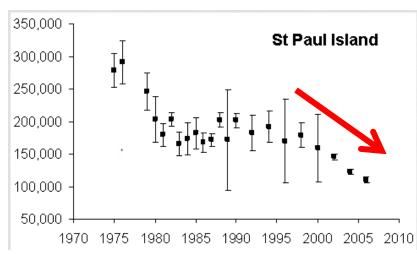




(Huntington et al. 2013, DSR II; Bering Sea Project)

Fur seal harvests in St. Paul





(Left: Harvest data from Aleut Community of St. Paul Island, Alaska Tribal Government, Ecosystem Conservation Office)

(Right: Pup count data from NOAA 2007, Lowell Fritz, ed.)

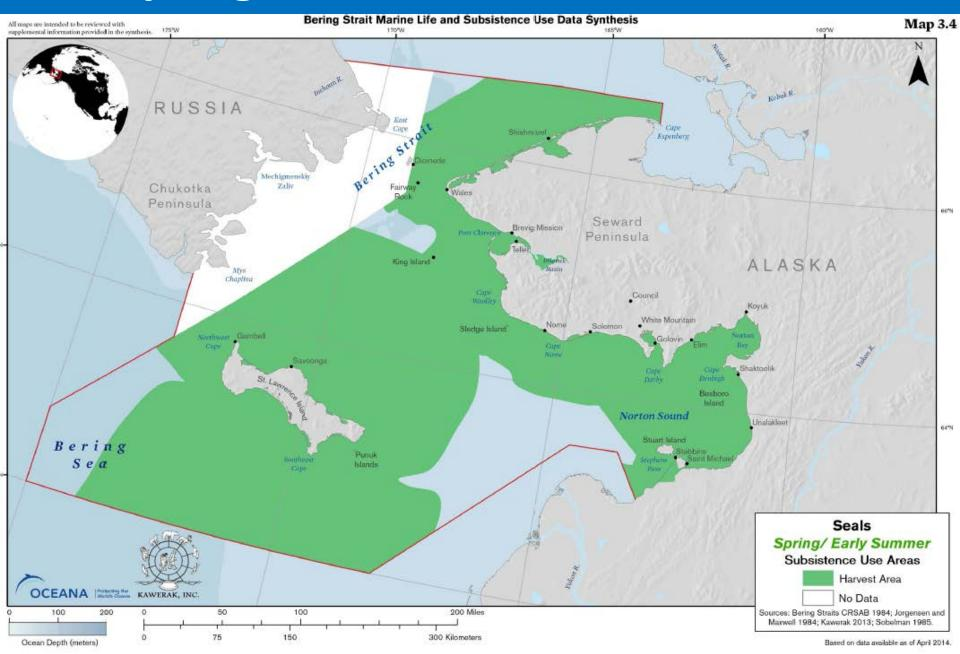


Bering Strait hunters with a bearded seal Photo Credit: Lily Gadamus

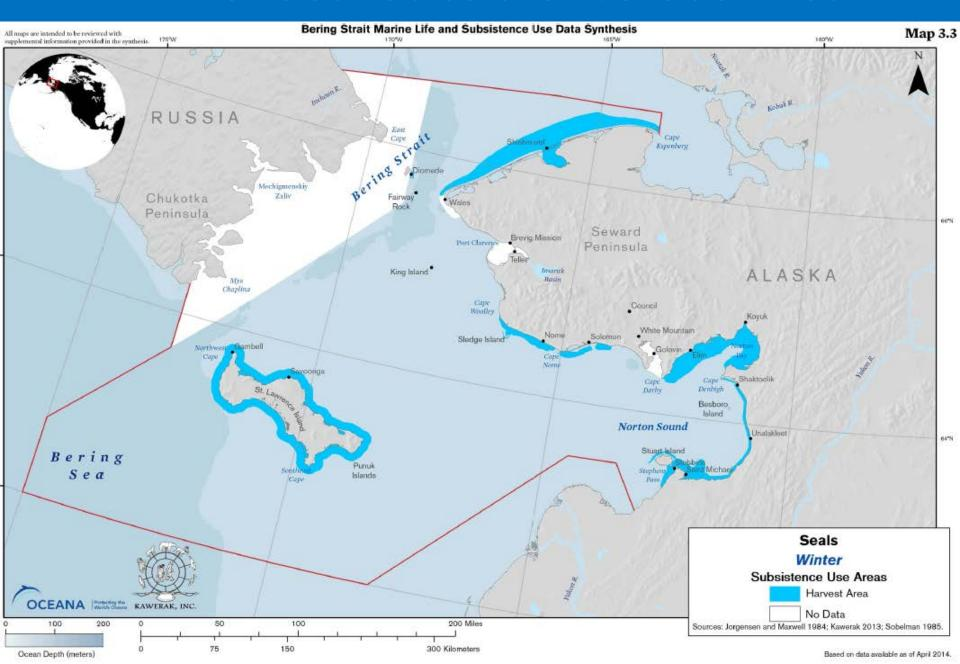
Background

- Collaboration between Oceana and Kawerak's Ice Seal and Walrus Project
 - ISWP scope = those animals, subsistence, sea ice
- Information sources include: TEK, western science, previous syntheses, Audubon's IBAs, some new studies, and a lot of old information.
- Includes Oceana analyses for multi-species and ecosystem high abundance areas

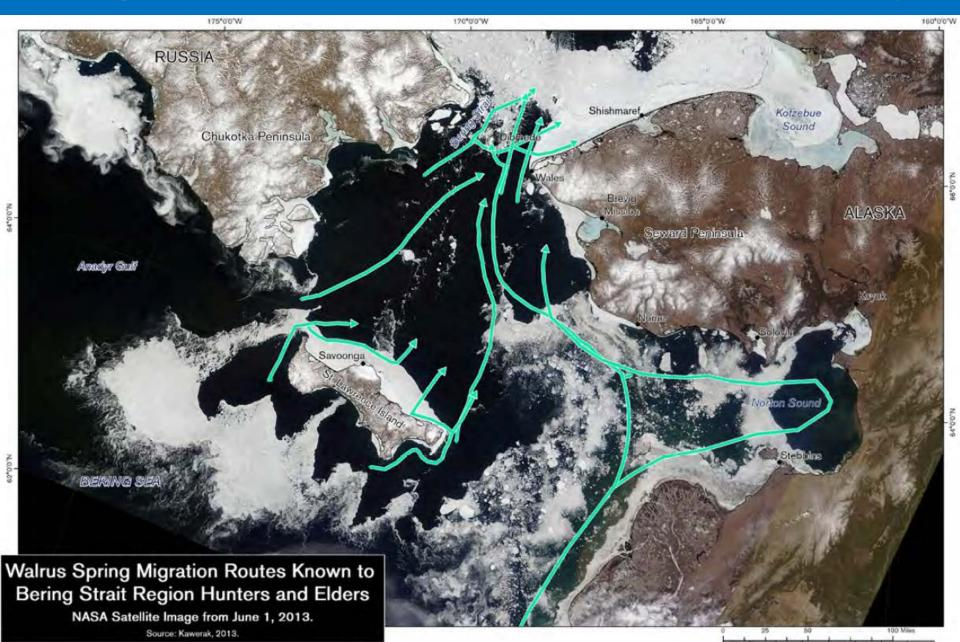
Spring Seal Subsistence Use Area



Winter Seal Subsistence Use Area



Migrations and Flow of Productivity



A Dynamic Region

Sea ice is important habitat that changes from day to day, week to week, and year to year

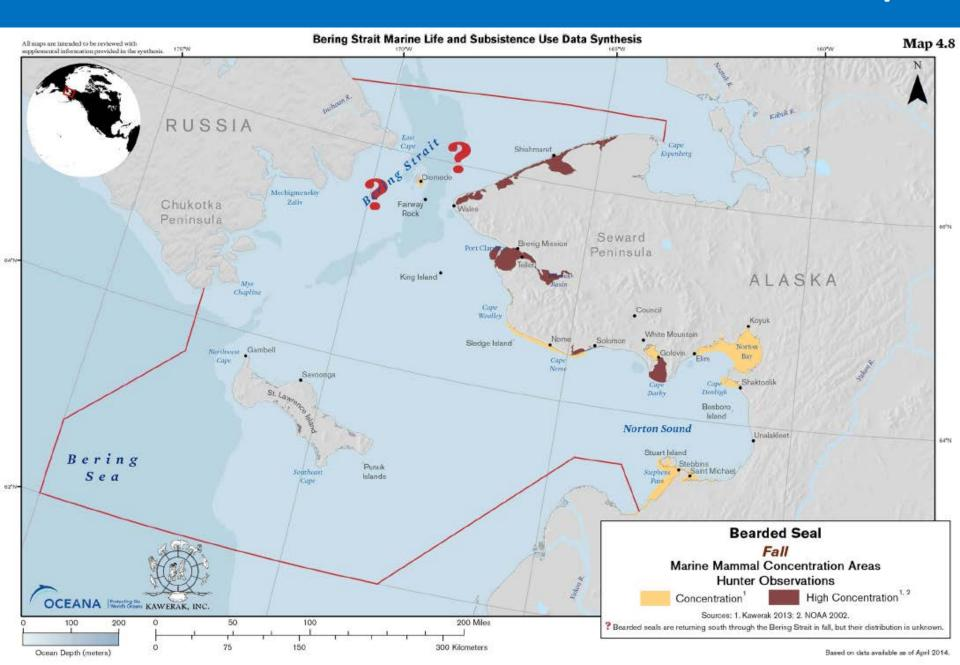
May 28, 2010

June 1, 2013






Fall Bearded Seal Concentration Areas and Data Gaps



Bering Sea Productivity is a Shared Resource

Animal migrations and ocean currents connect Bering Strait to other areas.

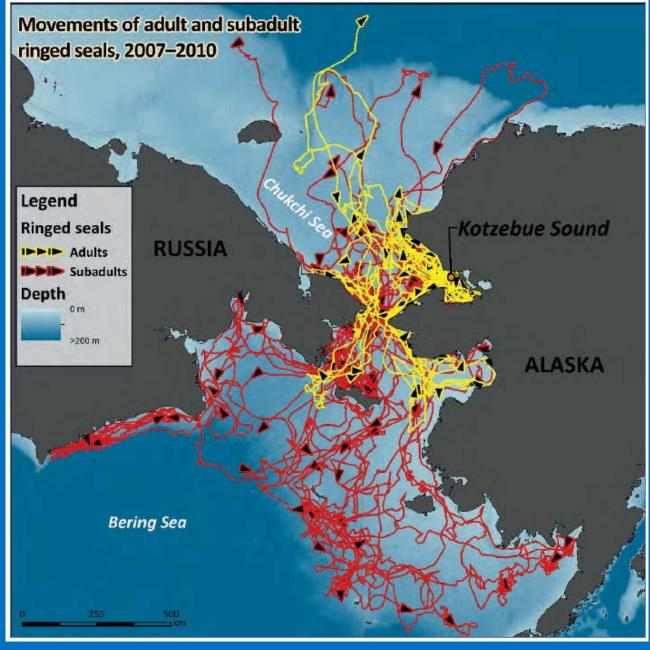


Bering Sea Productivity is a Shared Resource

Animal migrations and ocean currents connect Bering Strait to other areas.







Subadult ringed seals tagged in Kotzebue Sound use the southern **Bering Sea** during winter

Source - Kotzebue Marine Mammal News 2012 (Kotzebue IRA)

Important spotted seal pupping and breeding area (H) is located in the southern Bering Sea (marginal sea ice)

Other animals



Other migrations also connect the Bering Strait region to other areas







How should shared resources be taken into consideration?

Subsistence mapping and TEK documentation projects are occurring around the Bering Sea (and elsewhere)

http://alaskasubsistenceusemapping.org

A Proactive Approach Is Needed

