Appendix A to the Environmental Assessment for Amendment to the Fishery Management Plan for the Groundfish of the Bering Sea and Aleutian Islands Area

Proposed amendment to the BSAI Groundfish FMP - amendment text for updating EFH description, fishing effects, non-fishing impacts to EFH, and updating EFH research objectives (EFH Omnibus Amendment).

Make the following changes to Section 4, Section 6, Appendix A, Appendix D, Appendix E, Appendix F, and Appendix H of the Fishery Management Plan for Groundfish of the Bering Sea/Aleutian Islands Management Area. When edits to existing sections are proposed, words indicated with strikeout (e.g., *strikeout*) should be deleted from the FMP, and words that are underlined (e.g., <u>underlined</u>) should be inserted into the FMP. Instructions are italicized and highlighted. Note, instructions reference four supplemental files: Appendix D, Appendix E, Appendix F, and Appendix H.

1. In Section 4.2.1, replace Figures 4-13 and 4-15 with the updated figures:

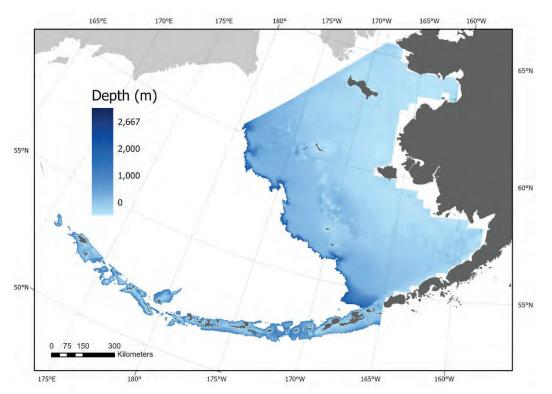
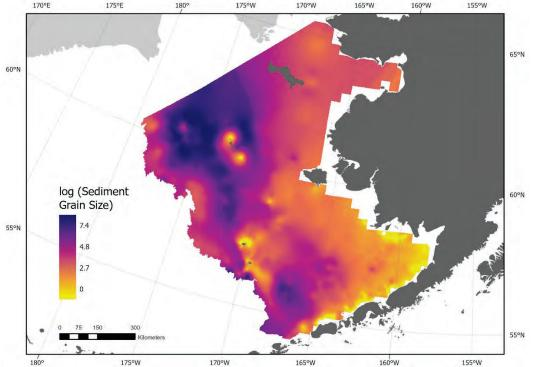


Figure 4-13 Bathymetric map of the BSAI



170°E 175°E 180° 175°W 170°W 165°W 160°W 155°W

Figure 4-15 Surface sediment textural characteristics in the Eastern Bering Sea

2. In Section 4.2.2, make the following edits to the existing text:

4.2.2 Essential Fish Habitat Definitions

EFH is defined in the Magnuson-Stevens Fishery Conservation and Management Act (Magnuson-Stevens Act) as "those waters and substrate necessary to fish for spawning, breeding, feeding, or growth to maturity." EFH for groundfish species is described for FMP-managed species by life stage. General distribution is a subset of a species' total population distribution, and is identified as the distribution of 95 percent of the species population, for a particular life stage, if life history data are available for the species. Where information is insufficient and a suitable proxy cannot be inferred, EFH is not described. General distribution is used to describe EFH for all stock conditions whether or not higher levels of information exist, because the available higher level data are not sufficiently comprehensive to account for changes in stock distribution (and thus habitat use) over time.

EFH is described for FMP-managed species by life stage as general distribution using guidance from the EFH Final Rule (50 CFR 600.815), including the EFH Level of Information definitions. New analytical tools are used and recent scientific information is incorporated for each life history stage from updated scientific habitat assessment reports (See Appendix F to-NMFS 2005, NPFMC and NMFS 2010, and Simpson et al. 2017, and Harrington et al. 2023). EFH descriptions include both text (Section 4.2.2.2 and Appendix D) and maps (Section 4.2.2.3 and Appendix E), if information is available for a species' particular life stage. These descriptions are risk averse, supported by scientific rationale, and account for changing oceanographic conditions, regime shifts, and the seasonality of migrating fish stocks.

EFH descriptions are interpretations of the best scientific information. In support of this information, a thorough review of FMP species is contained in the Environmental Impact Statement for Essential Fish Habitat Identification and Conservation (NMFS 2005) in Section 3.2.1, Biology, Habitat Usage, and Status of Magnuson-Stevens Act Managed Species and detailed by life history stage in Appendix F: EFH Habitat Assessment Reports. This EIS was supplemented in 2010, and 2017, and 2023 by the 5-year review cycle, which periodically re-evaluates EFH descriptions and fishing and non-fishing impacts on EFH in light of new information (NPFMC and NMFS 2010, and Simpson et al. 2017, Harrington et al. 2023).

3. In Section 4.2.2.1, replace Table 4-9 and the associated table caption and text with the following revised table, caption, and text:

A summary of the habitat information levels for each species is listed in Table 4-9.

Table 4-9 lists the levels of EFH information available as a result of the 2023 EFH Review for species and species complexes for which EFH is currently identified in the BSAI FMP. Shark EFH was not updated during the 2023 review.

Table 4-9The levels of EFH information available as a result of the 2023 EFH Review, for species and
species complexes in the BSAI FMP.

| | | | Life | e Stage | | |
|---------------------------------------|-----|--------|------------------------------|------------------------------|----------|-------|
| Species/Complex | Egg | Larvae | Early Juvenile pelagic | Early Juvenile settled | Subadult | Adult |
| Alaska plaice | 1 | 1 | 0 | 2 | 2 | 2 |
| Arrowtooth flounder | 1 | 1 | 1 | 2 | 2 | 2 |
| Atka mackerel | 1 | 1 | 1 | 0 | 2 | 2 |
| Flathead sole/Bering flounder complex | 0 | 0 | 0 | 0 | 2 | |
| Bering flounder | 0 | 0 | 0 | 0 | 2 | 2 |
| Flathead sole | 1 | 1 | 1 | 2 | 2 | 2 |
| Greenland turbot | 1 | 1 | 1 | 0 | 2 | 2 |
| Kamchatka flounder | 1 | 1 | 1 | 0 | 2 | 2 |
| Northern rock sole | 0 | 1 | 1 | 2 | 2 | 2 |
| Northern rockfish | 1 | 1 | 1 | 0 | 2 | 2 |
| Octopus | 0 | 0 | | 0 | 0 | |
| Giant octopus | 0 | 0 | | 0 | 2 | |
| Other flatfish complex | 1 | 1 | 1 | 0 | 2 | |
| Butter sole | 0 | 0 | 0 | 0 | 2 | |
| Deepsea sole | 0 | 0 | 0 | 0 | 2 | |
| Dover sole | 0 | 0 | 0 | 0 | 2 | 2 |
| English sole | 0 | 0 | 0 | 1 | 1 | 2 |
| Longhead dab | 0 | 0 | 0 | 0 | 2 | |
| Rex sole | 0 | 0 | 0 | 2 | 2 | 2 |
| Sakhalin sole | 0 | 0 | 0 | 0 | 2 | 2 |
| Southern rock sole | 0 | 0 | 0 | 1 | 2 | 2 |
| Starry flounder | 0 | 0 | 0 | 1 | 2 | 2 |
| Other rockfish complex | 1 | 1 | 1 | 0 | 2 | |
| Dusky rockfish | 1 | 1 | 1 | 0 | 2 | 2 |
| Harlequin rockfish | 1 | 1 | 1 | 0 | 2 | 2 |
| Shortspine thornyhead | 0 | 0 | 0 | 0 | 2 | 2 |
| Pacific cod | 0 | 1 | 1 | 3 | 2 | 2 |
| Pacific ocean perch | 1 | 1 | 1 | 2 | 2 | 2 |

| | | | Lif | e Stage | | |
|--------------------------------|-----|--------|------------------------------|------------------------------|----------|-------|
| Species/Complex | Egg | Larvae | Early Juvenile pelagic | Early Juvenile settled | Subadult | Adult |
| Rougheye/Blackspotted rockfish | | | | | | |
| complex | 1 | 1 | 1 | 0 | 2 | 2 |
| Sablefish | 0 | 0 | 0 | 2 | 2 | 2 |
| Shortraker rockfish | 1 | 1 | 1 | 0 | 2 | 2 |
| Skate complex | 1 | 1 | | 1 | 2 | |
| Alaska skate | 0 | 0 | | 0 | 2 | 2 |
| Aleutian skate | 0 | 0 | | 0 | 2 | 2 |
| Bering skate | 0 | 0 | | 0 | 2 | 2 |
| Big skate | 0 | 0 | | 0 | 2 | 0 |
| Mud skate | 0 | 0 | | 0 | 2 | 2 |
| Whiteblotched skate | 0 | 0 | | 0 | 2 | 2 |
| Walleye pollock | 1 | 1 | 1 | 3 | 2 | 2 |
| Yellowfin sole | 1 | 1 | 1 | 2 | 2 | 2 |

4. In Section 4.2.2.2, replace 4.2.2.2.1 through 4.2.2.2.30 with the revised text below. Note that the order of species has been revised to be alphabetical. Remove sections on Forage Fish, Grenadier, Sculpin, and Squid because they are in the ecosystem component.

4.2.2.2.1 Alaska plaice

- **Eggs:** EFH for Alaska plaice eggs is the general distribution area for this life stage, located in pelagic waters along the entire <u>continental</u> shelf (0 to 200 m <u>depth</u>) and upper slope (200 to 500 m <u>depth</u>) throughout the BSAI in the spring, as depicted in Figure E 93.
- Larvae: EFH for Alaska plaice larvae is the general distribution area for this life stage. Pelagic larvae are primarily collected from depths greater than 200 m, with the majority occurring over bottom depths ranging from 50 to 100 m. Densities of preflexion stage larvae are concentrated at depths 10 to 20 m, as depicted in Figure E 94.
- Settled Early Juveniles: No EFH description determined. Insufficient information is available. EFH for settled early juvenile Alaska plaice is the general distribution area for this life stage, located in the lower portion of the water column along the inner (0 to 50 m depth), and middle (50 to 100 m depth) continental shelf throughout the BSAI wherever there are substrates consisting of sand and mud (Laman et al. 2022).
- Subadults:Late Juveniles: No EFH description determined. Insufficient information is available. EFH
for subadult Alaska plaice is the general distribution area for this life stage, located in
the lower portion of the water column along the inner (0 to 50 m depth), middle (50 to
100 m depth), and outer (100 to 200 m depth) continental shelf, and mainly east of the
200 m isobath (Laman et al. 2022).

Adults: EFH for adult Alaska plaice is the general distribution area for this life stage, located in the lower portion of the water column along the inner (0 to 50 m<u>depth</u>), middle (50 to 100 m<u>depth</u>), and outer (100 to 200 m<u>depth</u>) <u>continental</u> shelf throughout the BSAI wherever there are softer substrates consisting of sand and mud, as depicted in Figures E-89 through E-92.

4.2.2.2.2 Arrowtooth flounder

Eggs: No EFH description determined. Insufficient information is available.

- Larvae: EFH for larval arrowtooth flounder is the general distribution area for this life stage, found in epipelagic waters located in demersal habitat throughout the <u>continental</u> shelf (0 to 200 m <u>depth</u>) and upper slope (200 to 500 m <u>depth</u>), as <u>depicted in Figures E 60</u> and <u>E 66</u>.
- **Settled Early Juveniles:** EFH for <u>settled</u> early juvenile arrowtooth flounder is the general distribution area for this life stage, located in demersal habitat of the inner (0 to 50 m<u>depth</u>) and middle (50 to 100 m<u>depth</u>) <u>continental</u> shelf, as depicted in Figures E 59 and E 65. In the EBS, settled early juvenile EFH areas were concentrated in the middle shelf domain to the upper continental slope (Laman et al. 2022).
- Subadults: Late Juveniles: EFH for subadult late juvenile arrowtooth flounder is the general distribution habitat related density area for this life stage, located in the lower portion of the water column along the inner (0 to 50 m depth), middle (50 to 100 m depth), and outer (100 to 200 m depth) continental shelf and upper slope (200 to 500 m) throughout the BSAI wherever there are softer-substrates consisting of gravel, sand, and mud, as depicted in Figures E - E-59 and E-65. Subadults are broadly dispersed over the continental shelf and slope with hot spots in deeper waters (Laman et al. 2022). In the AI, EFH for subadult arrowtooth flounder is similar to adults and has large hot spots around Unalaska and Atka islands (Harris et al. 2022).
- Adults: EFH for adult arrowtooth flounder is the <u>general distribution habitat related density</u> area for this life stage, located in the lower portion of the water column along the inner (0 to 50 <u>depth</u>), middle (50 to 100 m <u>depth</u>), and outer (100 to 200 m <u>depth</u>) <u>continental</u> shelf and upper slope (200 to 500 m <u>depth</u>) throughout the BSAI wherever there are softer substrates consisting of gravel, sand, and mud, <u>as depicted in Figures E 55 through E 58 and E 61 through E 64</u>.

4.2.2.2.3 Atka mackerel

- **Eggs:** EFH for Atka mackerel eggs is the general distribution area for this life stage, located in demersal habitat along the <u>continental</u> shelf (0 to 200 m <u>depth</u>). There are widespread observations of nesting sites throughout the Aleutian Islands; however observations are not complete for the entire area, as <u>depicted in Figure E 200</u>.
- Larvae: EFH for larval Atka mackerel is the general distribution area for this life stage, located in epipelagic waters (0 to 200 m depth) along the <u>continental</u> shelf (0 to 200 m), upper slope (200 to 500 m), and intermediate slope (500 to 1000 m) throughout the <u>Aleutian Islands</u> BSAI, as depicted in Figure E 191.

Settled Early Juveniles: No EFH description determined. Insufficient information is available.

<u>Subadults:</u> Late Juveniles: EFH for <u>subadult late juvenile</u> Atka mackerel is the general distribution area for this life stage, located in the entire water column, from sea surface to the sea floor, along the inner (0 to 50 m <u>depth</u>), middle (50 to 100 m <u>depth</u>), and outer <u>continental</u> shelf (100 to 200 m <u>depth</u>) throughout the <u>Aleutian Islands and the southern Bering Sea</u> BSAI wherever there are in areas with substrates of gravel and rock and in vegetated areas of

kelp, as depicted in Figure E-201. EFH for subadult Atka mackerel is similar to adult Atka mackerel in the AI (Harris et al. 2022).

Adults: EFH for adult Atka mackerel is the <u>general distribution habitat related density</u> area for this life stage, located in the entire water column, from sea surface to the sea floor, along the inner (0 to 50 m<u>depth</u>), middle (50 to 100 m<u>depth</u>), and outer <u>continental</u> shelf (100 to 200 m<u>depth</u>) throughout the <u>Aleutian Islands BSAI and southern Bering Sea generally where wherever</u> there are substrates of gravel and rock and in vegetated areas of kelp. Habitat-related densities of Atka mackerel are available, usually at depths less than 200 m and generally over rough, rocky and uneven bottom near areas where tidal currents are swift, as depicted in Figure E 192 through E 199.

4.2.2.2.4 Flathead sole/Bering flounder complex

This section describes EFH for the Flathead sole/Bering flounder complex, which includes the following two species:

Bering flounder, and Flathead sole.

Eggs: No EFH description determined. Insufficient information is available.

Larvae: No EFH description determined. Insufficient information is available.

Settled Early Juveniles: No EFH description determined. Insufficient information is available.

- Subadults:EFH for the subadult life stage is the general distribution area in the eastern Bering Sea.The core EFH areas reflect the combination of the two species at this life stage in that
they extend along the middle continental shelf from Bristol Bay on to the outer domain
and up to the northern extent of the area (Laman et al. 2022).
- Adults:
 EFH for the subadult life stage is the general distribution area in the eastern Bering Sea.

 Core EFH and EFH hot spots for this life stage extend from Bristol Bay across the middle and outer continental shelf domains, but exclude the inner shelf except along the Alaska Peninsula (Laman et al. 2022).

4.2.2.2.4.1 Bering flounder

| Eggs: | No EFH description determined. Insufficient information is available. |
|-------|---|
| | • |

Larvae: No EFH description determined. Insufficient information is available.

Settled Early Juveniles: No EFH description determined. Insufficient information is available.

- Subadults:EFH for the subadult life stage is the general distribution area that extends southward
from the U.S.-Russia Convention Line and northern extent of the EBS/NBS well into
the southern third of the EBS. Subadults showed prevalence in Norton Sound compared
to adult Bering flounder (Laman et al. 2022).
- Adults:EFH for the adult life stage is the general distribution area that extends southward from
the U.S.-Russia Convention Line and northern extent of the EBS/NBS well into the
southern third of the EBS (Laman et al. 2022).

4.2.2.2.4.2 Flathead sole

- **Eggs:** EFH for flathead sole eggs is the general distribution area for this life stage, located in pelagic waters along the entire <u>continental</u> shelf (0 to 200 m<u>depth</u>) and slope (200 to 3,000 m<u>depth</u>) throughout the BSAI in the spring, as depicted in Figures E 120 and E 125.
- Larvae: EFH for larval flathead sole is the general distribution area for this life stage, located in pelagic waters along the entire <u>continental</u> shelf (0 to 200 m<u>depth</u>) and slope (200 to 3,000 m<u>depth</u>) throughout the BSAI, as depicted in Figure E-115.
- **Settled Early Juveniles:** EFH for <u>settled</u> early juvenile flathead sole is the <u>general distribution habitat</u>related density area for this life stage, located in the lower portion of the water column along the inner (0 to 50 m_depth) and middle (50 to 100 m_depth) <u>continental</u> shelf throughout the BSAI wherever there are softer substrates consisting of sand and mud, as depicted in Figures E-114 and E-126.
- Subadults:Late Juveniles:EFH for subadult late juvenile-flathead sole is the general distribution habitat-
related density-area for this life stage, located in the lower portion of the water column
along the inner (0 to 50 m_depth), middle (50 to 100 m_depth), and outer (100 to 200 m
depth) continental_shelf throughout the BSAI wherever there are softer substrates
consisting of sand and mud, as_depicted in Figures E-114 and E-126. EFH for subadult
flathead sole is found in areas with depths < 300 m in the AI and along the continental
slope in deeper waters in the EBS (Harris et al. 2022, Laman et al. 2022).
- Adults: EFH for adult flathead sole is the <u>general distribution habitat related density</u> area for this life stage, located in the lower portion of the water column along the inner (0 to 50 m <u>depth</u>), middle (50 to 100 m <u>depth</u>), and outer (100 to 200 m <u>depth</u>) <u>continental shelf</u> throughout the BSAI wherever there are softer substrates consisting of sand and mud, as depicted in Figure E 116 through E 119 and E 121 through E 124.

4.2.2.2.5 Greenland turbot

Eggs: No EFH description determined. Insufficient information is available.

- Larvae: EFH for larval Greenland turbot is the general distribution area for this life stage, located principally in <u>benthypelagic bathypelagic</u> waters along the outer <u>continental</u> shelf (100 to 200 m<u>depth</u>) and slope (200 to 3,000 m<u>depth</u>) throughout the BSAI and seasonally abundant in the spring, as <u>depicted in Figure E 49</u>.
- **Settled** Early Juveniles: EFH for <u>settled</u> early juvenile Greenland turbot is the general distribution area for this life stage, located in the lower and middle portion of the water column along the inner (0 to 50 m_depth), middle (50 to 100 m_depth), and outer (100 to 200 m_depth) <u>continental</u> shelf and upper slope (200 to 500 m_depth) throughout the BSAI wherever there are softer substrates consisting of mud and sandy mud, as depicted in Figures E-48 and E 54.
- Subadults:Late Juveniles:EFH for settled early late juvenile Greenland turbot is the general distribution
habitat related density area for this life stage, located in the lower and middle portion of
the water column along the inner (0 to 50 m_depth), middle (50 to 100 m_depth), and
outer (100 to 200 m_depth) continental shelf and upper slope (200 to 500 m_depth)
throughout the BSAI wherever there are softer substrates consisting of mud and sandy
mud, as depicted in Figures E-48 and E-54. EFH for subadult Greenland turbot extends
in the EBS from the southern middle shelf domain to the north and onto the outer shelf
domain and continental slope (Laman et al. 2022).
- Adults: EFH for late adult Greenland turbot is the <u>general distribution habitat related density</u> area for this life stage, located in the lower and middle portion of the water column along the

outer <u>continental</u> shelf (100 to 200 m<u>depth</u>), upper slope (200 to 500 m<u>depth</u>), and lower slope (500 to 1,000 m<u>depth</u>) throughout the BSAI wherever there are softer substrates consisting of mud and sandy mud, as depicted in Figures E 44 through E 47 and E 50 through E 53.

4.2.2.2.6 Kamchatka flounder

Eggs: No EFH description determined. Insufficient information is available.

- Larvae: No EFH description determined. Insufficient information is available.
- <u>Settled</u> Early Juveniles: EFH for <u>settled</u> early juvenile Kamchatka flounder is the general distribution area for this life stage, located in demersal habitat of the middle (50 to 100 m<u>depth</u>) and outer (100 to 200 m<u>depth</u>) <u>continental</u> shelf, as depicted in Figures E-71 and E-76.
- <u>Subadults:</u> Late Juveniles: EFH for <u>subadult</u> late juvenile Kamchatka flounder is the general distribution area for this life stage, located in the lower portion of the water column along the middle (50 to 100 m_depth), and outer (100 to 200 m_depth) <u>continental</u> shelf and upper slope (200 to 500 m_depth) throughout the BSAI wherever there are softer substrates consisting of gravel, sand, and mud, <u>as_depicted in Figure E-71 and E-76.</u> Subadult EFH is constrained to the EBS middle and outer shelf domains, though there were AI hot spots around Atka Island, between Attu and Agattu islands, and Petrel Bank (Harris et al. 2022).
- Adults: EFH for adult Kamchatka flounder is the general distribution area for this life stage, located in the lower portion of the water column along the middle (50 to 100 m <u>depth</u>), and outer (100 to 200 m <u>depth</u>) <u>continental</u> shelf and slope waters down to 600 m <u>depth</u> throughout the BSAI wherever there are softer substrates consisting of gravel, sand, and mud, as depicted in Figure E 67 through E 70 and E 72 through E 75.

4.2.2.2.7 Northern rock sole

Eggs: No EFH description determined. Insufficient information is available.

- Larvae: EFH for larval northern rock sole is the general distribution area for this life stage, located in pelagic waters along the entire <u>continental</u> shelf (0 to 200 m<u>depth</u>) and upper slope (200 to 1,000 m<u>depth</u>) throughout the BSAI, as depicted in Figures E 82 and E 88.
- **Settled Early Juveniles:** EFH for <u>settled</u> early juvenile northern rock sole is the general distribution area for this life stage, located in the lower portion of the water column along the inner (0 to 50 m depth), middle (50 to100 m depth), and outer (100 to 200 m depth) continental shelf throughout the BSAI wherever there are softer-substrates consisting of sand, gravel, and cobble. Upon settlement in nearshore areas from 1-40 m deep, juveniles preferentially select sediment suitable for feeding on meiofaunal prey and burrowing for protection but may be prevented from settling inshore by the seasonal inner front. Juveniles are separate from the adult population, remaining in shallow areas until they reach approximately 150-200 emm. Most likely are habitat generalists on abundant physical habitat, as depicted in Figures E-81 and E-87.
- <u>Subadults:</u> Late Juveniles: EFH for subadult late juvenile northern rock sole is the general distribution area for this life stage, located in the lower portion of the water column along the inner (0 to 50 m depth), middle (50 to100 m depth), and outer (100 to 200 m depth) continental shelf throughout the BSAI wherever there are softer substrates consisting of sand, gravel, and cobble, as depicted in Figures E 81 and E 87. Subadult EFH covers the EBS shelf, the NBS, and all areas in the AI shallower than 300 m (Harris et al. 2022, Laman et al. 2022).

Adults: EFH for adult northern rock sole is the general distribution area for this life stage, located in the lower portion of the water column along the inner (0 to 50 m<u>depth</u>), middle (50 to 100 m<u>depth</u>), and outer (100 to 200 m<u>depth</u>) <u>continental</u> shelf throughout the BSAI wherever there are softer substrates consisting of sand, gravel, and cobble, as depicted in Figures E 77 through E 80 and E 83 through E 86.

4.2.2.2.8 Northern rockfish

Eggs: No EFH description determined. Insufficient information is available.

Larvae: No EFH description determined. Insufficient information is available.

- **Settled Early Juveniles:** EFH for <u>settled</u> early juvenile northern rockfish is the general distribution area for this life stage, located throughout the water column along the entire <u>continental</u> shelf (0 to 200 m<u>depth</u>), as depicted in Figure E 147.
- <u>Subadults: Late Juveniles:</u> EFH for <u>subadult late juvenile</u> northern rockfish is the <u>general distribution</u> <u>habitat related density</u> area for this life stage, located in the middle and lower portions of the water column along the outer <u>continental</u> shelf (100 to 200 m<u>depth</u>) throughout the BSAI, wherever there are substrates of cobble and rock, as depicted in Figure E-147. <u>Subadult EFH is common throughout the AI, with hot spots around Buldir Strait and</u> Stalemate Bank (Harris et al. 2022).
- Adults: EFH for adult northern rockfish is the <u>general distribution</u> habitat related density area for this life stage, located in the middle and lower portions of the water column along the outer <u>continental</u> shelf (100 to 200 m <u>depth</u>) throughout the BSAI wherever there are substrates of cobble and rock, as depicted in Figures E-139 through E-146. <u>Much of the</u> <u>high-quality EFH is located in the western AI at relatively shallow depths.</u>
- 4.2.2.2.9 Octopus: <u>Giant octopus</u>

Eggs: No EFH description determined. Insufficient information is available.

Larvae: No EFH description determined. Insufficient information is available.

Settled Early Juveniles: No EFH description determined. Insufficient information is available.

Subadults: Late Juveniles: No EFH description determined. Insufficient information is available.

Adults: EFH for adult octopus is the <u>general distribution</u> habitat related density area for this life stage, located in demersal habitat throughout the intertidal, subtidal, <u>continental</u> shelf (0 to 200 m <u>depth</u>), and slope (200 to 2,000 m <u>depth</u>), as <u>depicted in Figures E 268 through E 275</u>.

4.2.2.2.10 Other Flatfish Complex Species

This section describes EFH for the Other flatfish complex. In the EBS, all seven species and their life stages are combined to form a single composite species complex to model EFH. In the AI, some subadults could be separated from adults, with the abundance maps being very similar. The Other flatfish complex species include— Butter sole,

Deepsea sole, Dover sole, English sole, Longhead dab, Rex sole, Sakhalin sole, Southern rock sole, and Starry flounder.

Eggs: No EFH description determined. Insufficient information is available.

Larvae: No EFH description determined. Insufficient information is available.

Settled Early Juveniles: No EFH description determined. Insufficient information is available.

- Subadults:The primary hotspot for subadults in the AI is the high density area in the eastern AI.With the exception of some deeper habitats, most of the area qualifies as EFH; however,
this is mostly due to rex sole, which are very common throughout the entire region
(Harris et al. 2022).
- Adults:Like subadults, a large EFH hotspot is located in the eastern AI, representing the area of
high density of southern rock sole and rex sole. In the western AI, most EFH occurs at
greater depths and mirrors the distribution of rex sole (Harris et al. 2022).

4.2.2.2.10.1 Butter sole

Eggs: No EFH description determined. Insufficient information is available.

Larvae: No EFH description determined. Insufficient information is available.

Settled Early Juveniles: No EFH description determined. Insufficient information is available.

Subadults: No EFH description determined. Insufficient information is available.

Adults:Butter sole EFH is distributed along the Alaska Peninsula and throughout Bristol Bay as
well as from north of Nunivak Island out to St. Matthew Island (Laman et al. 2022).

4.2.2.2.10.2 Deepsea sole

Eggs: No EFH description determined. Insufficient information is available.

Larvae: No EFH description determined. Insufficient information is available.

Settled Early Juveniles: No EFH description determined. Insufficient information is available.

Subadults: No EFH description determined. Insufficient information is available.

Adults:Deepsea sole EFH is distributed across the deeper depths of the continental slope in the
EBS. Core EFH and EFH hotspots are scattered throughout the range of their distribution
(Laman et al. 2022).

4.2.2.2.10.3 Dover sole

| Eggs: No EFH description determined. Insufficient informati | on is available. |
|---|------------------|
|---|------------------|

Larvae: No EFH description determined. Insufficient information is available.

- <u>Settled</u> Early Juveniles: EFH for <u>settled</u> early juvenile Dover sole is the general distribution area for this life stage, located in demersal habitat of the inner (0 to 50 m<u>depth</u>) and middle (50 to 100 m<u>depth</u>) <u>continental</u> shelf, as depicted in Figures E-110 and E-113.
- <u>Subadults:</u> Late Juveniles: EFH for <u>subadult late juvenile</u> Dover sole is the <u>general distribution habitat</u> related density area for this life stage, located in the lower portion of the water column along the middle (50 to 100 m<u>depth</u>), and outer (100 to 200 m<u>depth</u>) <u>continental</u> shelf and upper slope (200 to 500 m<u>depth</u>) throughout the BSAI wherever there are substrates consisting of sand and mud, <u>as depicted in Figures E 110 and E 113</u>. <u>Subadult EFH</u> ranges from the middle shelf domain in the southern EBS into the Bering Canyon and north along the continental slope (Laman et al. 2022). In the AI, subadult Dover sole EFH is in moderately deep areas around 200 – 300 m depth, though it also includes some shallow, nearshore areas (Harris et al. 2022).
- Adults: EFH for adult Dover sole is the <u>general distribution habitat related density</u> area for this life stage, located in the lower portion of the water column along the middle (50 to 100 m<u>depth</u>) and outer (100 to 200 m<u>depth</u>) <u>continental</u> shelf, and upper (200 to 500 m<u>depth</u>) and intermediate (500 to 1000 m<u>depth</u>) slope throughout the BSAI wherever there are substrates consisting of sand and mud, as depicted in Figures E 107 through E 109 and E 111 through E 112.
- 4.2.2.2.10.4 English sole
- Eggs: No EFH description determined. Insufficient information is available.

Larvae: No EFH description determined. Insufficient information is available.

Settled Early Juveniles: No EFH description determined. Insufficient information is available.

Subadults: No EFH description determined. Insufficient information is available.

Adults:The EFH area for English sole is localized to the areas near shore around Unalaska and
Umnak islands, with a smaller area near Atka Island. All EFH hot spots for English sole
occur close to shore, with the overall EFH extending into deeper water up to 300 m depth
(Harris et al. 2022).

| Longhead dab |
|---|
| No EFH description determined. Insufficient information is available. |
| No EFH description determined. Insufficient information is available. |
| Juveniles: No EFH description determined. Insufficient information is available. |
| No EFH description determined. Insufficient information is available. |
| Longhead dab EFH extends into the middle continental shelf domain across their range |
| in the EBS, but is primarily located over the inner shelf (Laman et al. 2022). |
| |

4.2.2.2.10.6 Rex sole

- **Eggs:** EFH for rex sole eggs is the general distribution area for this life stage, located in epipelagic waters throughout the <u>continental shelf</u> (0 to 200 m <u>depth</u>) and upper slope (200 to 300 m <u>depth</u>), as depicted in Figures E-99 and E-105.
- Larvae: No EFH description determined. Insufficient information is available.
- <u>Settled</u> Early Juveniles: EFH for <u>settled</u> early juvenile rex sole is the general distribution area for this life stage, located in demersal habitat of the inner (0 to 50 m<u>depth</u>) and middle (50 to 100 m <u>depth</u>) <u>continental</u> shelf, as depicted in Figures E 100 and E 106.
- <u>Subadults:</u> Late Juveniles: EFH for <u>subadult late juvenile</u> rex sole is the <u>general distribution habitat</u> related density area for this life stage, located in the lower portion of the water column along the inner (0 to 50 m <u>depth</u>), middle (50 to 100 m <u>depth</u>), and outer (100 to 200 m <u>depth</u>) <u>continental</u> shelf throughout the BSAI wherever there are substrates consisting of gravel, sand, and mud, as <u>depicted in Figures E 100 and E 106</u>. <u>Subadult EFH focused</u> on the outer shelf domain and shelf break of the EBS, Bristol Bay, and in AI areas shallower than 300 m (Harris et al. 2022, Laman et al. 2022).
- Adults: EFH for adult rex sole is the <u>general distribution habitat related density</u> area for this life stage, located in the lower portion of the water column along the inner (0 to 50 m<u>depth</u>), middle (50 to 100 m<u>depth</u>), and outer (100 to 200 m<u>depth</u>) <u>continental</u> shelf throughout the BSAI wherever there are substrates consisting of gravel, sand, and mud, as depicted in Figures E 95 through E 98 and E 101 through 104.

4.2.2.2.10.7 Sakhalin sole

Eggs: No EFH description determined. Insufficient information is available.

Larvae: No EFH description determined. Insufficient information is available.

Settled Early Juveniles: No EFH description determined. Insufficient information is available.

- Subadults:Subadult Sakhalin EFH extends from the northern extent of the EBS into Norton Sound
and to south of Nunivak Island in the central EBS over the inner and middle continental
shelf domains (Laman et al. 2022).
- Adults:Adult EFH does not extend as far south as that of subadults. For both subadult and adultlife stages, core EFH and EFH hotspots are largely restricted to the NBS surrounding St.Lawrence Island (Laman et al. 2022).

4.2.2.2.10.8 Southern rock sole

Eggs: No EFH description determined. Insufficient information is available.

- Larvae: EFH for Southern rock sole larvae is the general distribution area for this life stage. Larvae are located in the pelagic waters along the entire <u>continental</u> shelf (0 to 200m <u>depth</u>) and upper slope (200 to 1,000m) throughout the BSAI, as depicted in Figure E-262.
- **Settled Early Juveniles:** EFH for <u>settled</u> early juvenile Southern rock sole is the general distribution area for this life stage, located in the lower portion of the water column within nearshore bays and along the inner (0 to 50 m<u>depth</u>), middle (50 to 100 m<u>depth</u>), and outer (100 to 200 m<u>depth</u>) <u>continental</u> shelf throughout the BSAI wherever there are soft substrates consisting mainly of sand, as depicted in Figures E-261 and E-267.

| <u>Subadults: La</u> Adults: | te Juveniles: EFH for subadult late juvenile Southern rock sole is the general distribution area for this life stage, located in the lower portion of the water column within nearshore bays and along the inner (0 to 50 m_depth), middle (50 to 100 m_depth), and outer (100 to 200 m_depth) continental shelf throughout the BSAI wherever there are soft substrates consisting mainly of sand, as depicted in Figures E 261 and E 267. Subadult EFH is in shallow continental shelf habitats with hotspots around Unalaska and Atka islands (Harris et al. 2022). EFH for adult Southern rock sole is the general distribution area for this life stage, located in the lower portion of the water column along the inner (0 to 50 m_depth), middle (50 to 100 m_depth), and outer (100 to 200 m_depth) continental shelf throughout the BSAI wherever there are soft-substrates consisting mainly of sand, as depicted in Figures E 261 and E 267. Subadult EFH is in shallow continental shelf habitats with hotspots around Unalaska and Atka islands (Harris et al. 2022). |
|---------------------------------|---|
| 4.2.2.2.10.9 | Starry flounder |
| Eggs: | No EFH description determined. Insufficient information is available. |
| Larvae: | No EFH description determined. Insufficient information is available. |
| Settled Early | Juveniles: No EFH description determined. Insufficient information is available. |
| Subadults: | Subadult starry flounder EFH is constrained to the inner EBS continental shelf domain and Bristol Bay (Laman et al. 2022). |
| <u>Adults:</u> | Adult starry flounder EFH extends farther offshore on to the middle continental shelf domain with contiguous patches of EFH around offshore islands. For both subadult and adult life stages, EFH hotspots are located adjacent to shore while core EFH areas were offshore of those hotspots (Laman et al. 2022). |

4.2.2.2.11 Other Rockfish Complex

This section describes EFH for the Other rockfish complex. Of the rockfishes that could contribute to EFH for the other rockfish stock complex in the BSAI, only shortspine thornyhead was caught in sufficient prevalence to parameterize a species distribution model. Therefore, shortspine thornyhead EFH suffices as the proxy for the Other rockfish complex in the BSAI at this time. The Other rockfish complex species include— Dusky rockfish, Harlequin rockfish, and

Shortspine thornyhead.

4.2.2.2.11.1 Dusky Rockfish

Eggs: No EFH description determined. Insufficient information is available.

Larvae: No EFH description determined. Insufficient information is available.

Settled Early Juveniles: EFH for settled early juvenile dusky rockfish is the general distribution area for this life stage, located in the pelagic waters along the entire <u>continental</u> shelf (0 to 200 m <u>depth</u>) and slope (200 to 3,000 m <u>depth</u>) throughout the BSAI, as <u>depicted in Figure E-180</u>.

<u>Subadults:</u> Late Juveniles: EFH for <u>subadult</u> late juvenile dusky rockfish is the <u>general distribution</u> habitat related density area for this life stage, located in the middle and lower portions

| | of the water column along the outer <u>continental</u> shelf (100 to 200 m <u>depth</u>) and upper slope (200 to 500 m <u>depth</u>) throughout the BSAI wherever there are substrates of cobble, rock, and gravel, as <u>depicted in Figure E 180</u> . <u>Subadult EFH is concentrated east of 170°</u> <u>W in the AI (Harris et al. 2022)</u> . |
|---------------|---|
| Adults: | EFH for adult dusky rockfish is the <u>general distribution</u> habitat related density area for this life stage, located in the middle and lower portions of the water column along the outer <u>continental</u> shelf (100 to 200 m <u>depth</u>) and upper slope (200 to 500 m <u>depth</u>) throughout the BSAI wherever there are substrates of cobble, rock, and gravel , as depicted in Figure E-172 through E-175 and E-176 through 179. |
| 4.2.2.2.11.2 | Harlequin Rockfish |
| Eggs: | No EFH description determined. Insufficient information is available. |
| Larvae: | No EFH description determined. Insufficient information is available. |
| Settled Early | Juveniles: No EFH description determined. Insufficient information is available. |
| Subadults: | No EFH description determined. Insufficient information is available. |
| Adults: | Most of the area south of the AI along the edge of the continental slope is designated as EFH hotspots (Harris et al. 2022). |
| 4.2.2.2.11.3 | Thornyhead Rockfish (Shortspine) |
| Eggs: | No EFH description determined. Insufficient information is available. |

Larvae: No EFH description determined. Insufficient information is available.

Settled Early Juveniles: EFH for settled early juvenile thornyhead rockfish is the general distribution habitat related density area for this life stage, located in epipelagic waters along the middle and outer continental shelf (50 to 200 m depth) and upper to lower slope (200 to 1,000 m depth) throughout the BSAI, as depicted in Figures E-181 and E-190.

- Subadults: Late Juveniles: EFH for subadult late juvenile thornyhead rockfish is the general distribution habitat related density area for this life stage, located in the lower portion of the water column along the middle and outer continental shelf (50 to 200 m depth) and upper to lower slope (200 to 1,000 m depth) throughout the BSAI wherever there are substrates of mud, sand, rock, sandy mud, muddy sand, cobble, and gravel, as depicted in Figures E-181 and E-190. Subadult EFH includes the continental slope and submarine canyon systems (Laman et al. 2022). Almost all AI EFH areas were at depths greater than 300 m (Harris et al. 2022).
- Adults: EFH for adult thornyhead rockfish is the general distribution habitat related density area for this life stage, located in the lower portion of the water column along the middle and outer continental shelf (50 to 200 m depth) and upper to lower slope (200 to 1,000 m depth) throughout the BSAI wherever there are substrates of mud, sand, rock, sandy mud, muddy sand, cobble, and gravel, as depicted in Figure E-182 through E-189.

4.2.2.2.12 Pacific Cod

Eggs: No EFH description determined. Insufficient information is available. Pacific cod eggs, which are demersal, are rarely encountered during surveys in the BSAI.

- Larvae: EFH for larval Pacific cod is the <u>general distribution habitat related density</u> area for this life stage, located in epipelagic waters along much of the middle (50 to 100 m <u>depth</u>) and outer (100 to 200 m <u>depth</u>) Eastern Bering Sea (EBS) <u>continental</u> shelf, with hotspots in the vicinity of the middle shelf north of Unimak Pass and the Pribilof Islands. The <u>general distribution habitat related density</u> area of larval Pacific cod in the Aleutian Islands (AI) is unknown, as <u>depicted in Figures E 20 and E 26</u>.
- **Settled** Early Juveniles: EFH for <u>settled</u> early juvenile Pacific cod is the <u>general distribution habitat</u>related density area for this life stage, centered over the middle (50 to 100 m depth) EBS <u>continental</u> shelf between the Pribilof Islands and the Alaska Peninsula and broadly similar to the <u>general distribution habitat</u> related density area for larval Pacific cod, but not extending as far north. The <u>general distribution habitat</u> related density area of <u>settled</u> early juvenile Pacific cod in the AI is unknown, as depicted in Figures E-19 and E-25.
- <u>Subadults:</u> Late Juveniles: EFH for subadult late juvenile Pacific cod is the general distribution habitatrelated density area for this life stage, including nearly all of the EBS <u>continental</u> shelf (0 to 200 m<u>depth</u>) and upper slope (200 to 500 m<u>depth</u>), with highest abundances in the inshore portions of the central and southern domains of the EBS shelf, and broadly throughout the AI at depths up to 500 m, as depicted in Figures E 19 and E 25. <u>Subadult</u> EFH is widely distributed across the BSAI, with hot spots around Unimak Pass, the Andreanot Islands, and Attu Island (Harris et al. 2022, Laman et al. 2022).
- Adults: EFH for adult Pacific cod is the <u>general distribution habitat related density</u> area for this life stage, including nearly all of the EBS <u>continental</u> shelf and slope, with highest abundances in the central and northern domains over the middle (50 to 100 m <u>depth</u>) and outer (100 to 200 m <u>depth</u>) shelf, and broadly throughout the AI at depths up to 500 m, as depicted in Figures E-15 through E-18 and E-21 through E-24.
- 4.2.2.2.13 Pacific Ocean Perch
- **Eggs:** No EFH description determined. Insufficient information is available.
- Larvae: EFH for larval Pacific ocean perch is the general distribution area for this life stage, located in pelagic waters along the middle and outer <u>continental</u> shelf (50 to 200 m <u>depth</u>) and slope (200 to 3,000 m <u>depth</u>) throughout the BSAI, as depicted in Figures E 132 and E 138.
- <u>Settled</u> Early Juveniles: EFH for <u>settled</u> early juvenile Pacific ocean perch is the general distribution area for this life stage, located <u>at depths < 200 m in complex substrates</u>. throughout the water column along the entire shelf (0 to 200 m), as depicted in Figures E-131 and E-137.
- <u>Subadults:</u> Late Juveniles: EFH for <u>subadult late juvenile</u> Pacific ocean perch is the <u>general distribution</u> habitat related density area for this life stage, located in the middle to lower portion of the water column at depths < 300 m along middle shelf (50 to 100 m), outer shelf (100 to 200 m), and upper slope (200 to 500 m) throughout the BSAI wherever there are substrates consisting of boulders, cobble, gravel, mud, sandy mud, or muddy sand, as depicted in Figures E-131 and E-137. <u>Subadult EFH is in offshore areas of the AI and the</u> <u>outer continental shelf, shelf break, and upper continental slope of the EBS (Harris et al.</u> <u>2022</u>, Laman et al. 2022).
- Adults:EFH for adult Pacific ocean perch is the general distribution habitat related density area
for this life stage, located in the lower portion of the water column along the outer
continental shelf (100 to 200 m depth) and upper slope (200 to 500 m depth) throughout
the BSAI wherever there are substrates consisting of cobble, gravel, mud, sandy mud, or
muddy sand, as depicted in Figures E 127 through E 130 and E 133 through E 136.

4.2.2.2.14 Rougheye/Blackspotted rockfish complex

- **Eggs:** No EFH description determined. Insufficient information is available.
- Larvae: No EFH description determined. Insufficient information is available.
- **Settled Early Juveniles:** EFH for <u>settled early juvenile rougheye/blackspotted/rougheye</u> rockfish is the general distribution area for this life stage, located in pelagic waters throughout the middle and outer (50 to 200 m <u>depth</u>) <u>continental shelf and slope (200 to 3,000 m <u>depth</u>), as depicted in Figures E 166 and E 171.</u>
- **Subadults:** Late Juveniles: EFH for subadult late juvenile_rougheye/blackspotted/rougheye rockfish is the general distribution area for this life stage, located in the lower portion of the water column along the upper <u>continental</u> slope (200 to 500 m<u>depth</u>) regions throughout the BSAI wherever there are substrates consisting of mud, sand, sandy mud, muddy sand, rock, cobble, and gravel, as <u>depicted in Figure E 166</u>. Subadult EFH is primarily the southern outer shelf domain and upper continental slope of the EBS, and much of the AI region including shallower waters (Harris et al. 2022, Laman et al. 2022).
- Adults: EFH for adult <u>rougheye/blackspotted/rougheye</u> rockfish is the <u>general distribution</u> habitat related density area for this life stage, located in the lower portion of the water column along the upper <u>continental</u> slope (200 to 500 m<u>depth</u>) regions throughout the BSAI wherever there are substrates consisting of mud, sand, sandy mud, muddy sand, rock, cobble, and gravel, as depicted in Figures E 162 through E 165 and E 167 through E 170.

4.2.2.2.15 Sablefish

- **Eggs:** No EFH description determined. Insufficient information is available. Scientific information notes the rare occurrence of sablefish eggs in the BSAI.
- Larvae: No EFH description determined. Insufficient information is available.
- **Settled Early Juveniles:** No EFH description determined. Information is insufficient. Early juveniles have generally been observed in inshore water, bays, and passes, and on shallow shelf pelagic and demersal habitat, as depicted in Figures E 31 and E 36.
- <u>Subadults:</u> Late Juveniles: EFH for <u>subadult late juvenile</u> sablefish is the general distribution area for this life stage, located in the lower portion of the water column, varied habitats, generally softer substrates, and deep <u>continental</u> shelf gulleys along the slope (200 to 1,000 m <u>depth</u>) throughout the BSAI, as <u>depicted in Figures E 31 and E 36</u>. <u>Subadult EFH is</u> <u>similar to adults though it extends into shallower waters in the AI region (Harris et al. 2022, Laman et al. 2022).</u>
- Adults: EFH for adult sablefish is the general distribution area for this life stage, located in the lower portion of the water column, varied habitats, generally softer substrates, and deep <u>continental</u> shelf gulleys along the slope (200 to 1,000 m <u>depth</u>) throughout the BSAI, as depicted in Figures E-27 through E-30 and E-32 through E-35.

4.2.2.2.16 Sharks

The species representatives for sharks are:

| Lamnidae: | <u>Salmon shark (Lamna ditropis),</u> |
|-------------------|--|
| <u>Squalidae:</u> | Sleeper shark (Somniosus pacificus), and |
| • | Spiny dogfish (Squalus suckleyi). |

Shark EFH was not updated during the 2023 review.

4.2.2.2.17 Shortraker Rockfish

- **Eggs:** No EFH description determined. Insufficient information is available.
- Larvae: No EFH description determined. Insufficient information is available.
- Settled Early Juveniles: EFH for settled early juvenile shortraker rockfish is the general distribution area for this life stage, located in pelagic waters throughout the middle and outer (50 to 200 m_depth) continental shelf and slope (200 to 3,000 m_depth), as depicted in Figures E-152 and E-157.
- Subadults:Late Juveniles:EFH for subadult late juvenile shortraker rockfish is the general distribution
habitat related density area for this life stage, located in the lower portion of the water
column along the outer continental shelf (100 to 200 m depth) and upper slope (200 to
500 m depth) regions throughout the BSAI wherever there are substrates consisting of
mud, sand, sandy mud, muddy sand, rock, cobble, and gravel, Figures E-152 and E-157.
Subadult EFH is constrained to the upper continental slope in deeper waters of the EBS
and between depths of 300 500 m in the AI (Harris et al. 2022, Laman et al. 2022).
- Adults: EFH for adult shortraker rockfish is the <u>general distribution habitat related density</u> area for this life stage, located in the lower portion of the water column along the outer <u>continental</u> shelf (100 to 200 m<u>depth</u>) and upper slope (200 to 500 m<u>depth</u>) regions throughout the BSAI wherever there are substrates consisting of mud, sand, sandy mud, muddy sand, rock, cobble, and gravel, as depicted in Figures E-148 through E-151 and E-153 through E-156.

4.2.2.2.18 Skate Complex

This section describes EFH for the Skate Complex. The Skate complex species include-

<u>Alaska skate,</u> <u>Aleutian skate,</u> <u>Bering skate,</u> <u>Big skate,</u> <u>Mud skate, and</u> <u>Whiteblotched skate.</u>

| Eggs: | No EFH description determined. Insufficient information is available. |
|-------------------------|---|
| Larvae: | Not applicable, skates emerge from egg fully formed. |
| <u>Settled Early Ju</u> | veniles: No EFH description determined. Insufficient information is available. |
| Subadults: | The core EFH areas and EFH hot spots for subadults of this complex are primarily located over the central EBS and along the continental slope in association with submarine canyons (Laman et al. 2022). In the AI, EFH for the skate complex is high east of Atka Island and around the Islands of Four Mountains, as well as areas further west along the slope, and generally tends to be high in most areas with a moderate depth |
| Adults: | (Harris et al. 2022). Core EFH areas for adults of this complex are very similar, but unlike subadults is more prominent in areas with shallow or moderate bottom depths. |
| | prominent in areas with sharlow of moderate bottom depuis. |

4.2.2.2.18.1 Alaska skate

- **Eggs:** No EFH description determined. Insufficient information is available.
- Larvae: Not applicable, skates emerge from egg fully formed.
- **Settled Early Juveniles:** EFH for <u>settled early</u> juvenile skates is the general distribution area for this life stage, located in the lower portion of the water column on the <u>continental</u> shelf (0 to 200 m<u>depth</u>) and the upper slope (200 to 500 m<u>depth</u>) throughout the BSAI wherever there are of substrates of mud, sand, gravel, and rock, as depicted in Figures E 225 and E 232.
- <u>Subadults:</u> Late Juveniles: EFH for <u>subadult late juvenile</u> skates is the <u>general distribution habitat related</u> <u>density</u> area for this life stage, located in the lower portion of the water column on the <u>continental</u> shelf (0 to 200 m<u>depth</u>) and the upper slope (200 to 500 m<u>depth</u>) throughout the BSAI wherever there are of substrates of mud, sand, gravel, and rock, as depicted in Figures E 225 and E 232. Subadult EFH for subadult Alaska skates is across the EBS shelf and in shallow areas between 174° W and 179° E in the AI (Harris et al. 2022, Laman et al. 2022).
- Adults: EFH for adult skates is the <u>general distribution</u> habitat related density area for this life stage, located in the lower portion of the water column on the <u>continental</u> shelf (0 to 200 m<u>depth</u>) and the upper slope (200 to 500 m<u>depth</u>) throughout the BSAI wherever there are of substrates of mud, sand, gravel, and rock, as depicted in Figure E-221 through E-224 and E-226 through E-231.

4.2.2.2.18.2 Aleutian skate

- **Eggs:** No EFH description determined. Insufficient information is available.
- **Larvae:** Not applicable, skates emerge from egg fully formed.
- **Settled Early Juveniles:** EFH for <u>settled early</u> juvenile skates is the general distribution area for this life stage, located in the lower portion of the water column on the <u>continental</u> shelf (0 to 200 m<u>depth</u>) and the upper slope (200 to 500 m<u>depth</u>) throughout the BSAI wherever there are of substrates of mud, sand, gravel, and rock, as depicted in Figures E 237 and E 242.
- Subadults: Late Juveniles: EFH for subadults late juvenile skates is the general distribution habitat related density area for this life stage, located in the lower portion of the water column on the continental shelf (0 to 200 m depth) and the upper slope (200 to 500 m depth) throughout the BSAI wherever there are of substrates of mud, sand, gravel, and rock, as depicted in Figures E 237 and E 242. Subadult EFH is the outer shelf domain and continental slope in deeper waters, with a large core area near Unimak Pass (Harris et al. 2022, Laman et al. 2022).
- Adults: EFH for adult skates is the <u>general distribution habitat related density</u> area for this life stage, located in the lower portion of the water column on the <u>continental</u> shelf (0 to 200 m <u>depth</u>) and the upper slope (200 to 500 m <u>depth</u>) throughout the BSAI wherever there are of substrates of mud, sand, gravel, and rock, as depicted in Figures E 233 though E 236 and E 238 through E 241.

4.2.2.2.18.3 Bering skate

- **Eggs:** No EFH description determined. Insufficient information is available.
- **Larvae:** Not applicable, skates emerge from egg fully formed.
- **Settled Early Juveniles:** EFH for <u>settled early juvenile</u> skates is the general distribution area for this life stage, located in the lower portion of the water column on the <u>continental</u> shelf (0 to 200 m<u>depth</u>) and the upper slope (200 to 500 m<u>depth</u>) throughout the BSAI wherever there are of substrates of mud, sand, gravel, and rock, as depicted in Figures E-244 and E-246.

| <u>Subadults: Late</u> | Juveniles: EFH for <u>settled early</u> late juvenile skates is the <u>general distribution</u> habitat- related density area for this life stage, located in the lower portion of the water column on the <u>continental</u> shelf (0 to 200 m <u>depth</u>) and the upper slope (200 to 500 m <u>depth</u>) throughout the BSAI wherever there are of substrates of mud, sand, gravel, and rock , as depicted in Figures E 244 and E 246. Subadult EFH is in the outer EBS shelf domain (Laman et al. 2022). |
|-------------------------|---|
| Adults: | EFH for adult skates is the <u>general distribution habitat related density</u> area for this life stage, located in the lower portion of the water column on the <u>continental</u> shelf (0 to 200 m <u>depth</u>) and the upper slope (200 to 500 m <u>depth</u>) throughout the BSAI wherever there are of substrates of mud, sand, gravel, and rock , as depicted in Figures E-243 and E-245 . |
| 4.2.2.2.18.4 E | Big skate |
| Eggs: | No EFH description determined. Insufficient information is available. |
| Larvae: | Not applicable, skates emerge from egg fully formed. |
| <u>Settled Early Ju</u> | veniles: No EFH description determined. Insufficient information is available. |
| Subadults: | EFH for subadult big skates extends along the Alaska Peninsula from Unimak Pass to the east along the inner continental shelf domain (Laman et al. 2022). |
| Adults: | No EFH description determined. Insufficient information is available. |
| 4.2.2.2.18.5 M | /lud skate |
| Eggs: | No EFH description determined. Insufficient information is available. |
| Larvae: | Not applicable, skates emerge from egg fully formed. |
| <u>Settled</u> Early Ju | veniles: EFH for <u>settled</u> early juvenile skates is the general distribution area for this life stage, located in the lower portion of the water column on the <u>continental</u> shelf (0 to 200 m <u>depth</u>) and the upper slope (200 to 500 m <u>depth</u>) throughout the BSAI wherever there are of substrates of mud, sand, gravel, and rock , as depicted in Figures E 251 and E 256 . |
| <u>Subadults:</u> Late | Juveniles: EFH for <u>subadult late juvenile</u> skates is the <u>general distribution habitat related</u> density area for this life stage, located in the lower portion of the water column on the <u>continental</u> shelf (0 to 200 m <u>depth</u>) and the upper slope (200 to 500 m <u>depth</u>) throughout the BSAI wherever there are of substrates of mud, sand, gravel, and rock , as depicted in Figures E 251 and E 256. Subadult EFH extends from the Bering Canyon into other canyons along the continental shelf and, in the AI, has hot spots around Seguam Pass, Amchitka Pass, and south of Adak Island (Harris et al. 2022, Laman et al. 2022). EFH for adult skates is the <u>general distribution habitat related density</u> area for this life |
| | stage, located in the lower portion of the water column on the <u>continental</u> shelf (0 to 200 m <u>depth</u>) and the upper slope (200 to 500 m <u>depth</u>) throughout the BSAI wherever there are of substrates of mud, sand, gravel, and rock , as depicted in Figures E-247 through E-250 and E-252 through E-255 . |
| 4.2.2.2.18.6 V | Vhiteblotched skate |
| Eggs: | No EFH description determined. Insufficient information is available. |
| Larvae: | Not applicable, skates emerge from egg fully formed. |

Settled Early Juveniles: No EFH description determined. Insufficient information is available.

- Subadults:EFH for subadult whiteblotched skates is primarily located along the EBS upper
continental slope, with an area predicted to the south and west of Nunivak Island as well.
Core EFH areas and EFH hotspots are associated with the upper continental slope
(Laman et al. 2022). In the AI, subadults have hotspots in the area west of Atka Island
between 175° W and 170° W, in the western AI near Attu Island, and in the open passes
around Petrel Bank (Harris et al. 2022).
- Adults:EFH for adult whiteblotched skates is primarily located along the EBS upper continental
slope. Core EFH areas and EFH hotspots are associated with the upper continental slope
(Laman et al. 2022). In the AI, subadults have hotspots in the area west of Atka Island
between 175° W and 170° W, in the western AI near Attu Island, and in the open passes
around Petrel Bank (Harris et al. 2022).

4.2.2.2.19 Walleye pollock

- **Eggs:** EFH for walleye pollock eggs is the general distribution area for this life stage, located in pelagic waters along the entire <u>continental</u> shelf (0 to 200 m<u>depth</u>), upper slope (200 to 500 m<u>depth</u>), and intermediate slope (500 to 1,000 m<u>depth</u>) throughout the BSAI, as depicted in Figures E-5 and E-12.
- Larvae: EFH for larval walleye pollock is the general distribution area for this life stage, located in epipelagic waters along the entire <u>continental</u> shelf (0 to 200 m<u>depth</u>), upper slope (200 to 500 m<u>depth</u>), and intermediate slope (500 to 1,000 m<u>depth</u>) throughout the BSAI, as depicted in Figures E-7 and E-14.
- **Settled Early Juveniles:** EFH for <u>settled</u> early juvenile walleye pollock is the <u>general distribution</u> habitatrelated density area for this life stage, located in the lower and middle portion of the water column along the inner (0 to 50 m<u>depth</u>), middle (50 to 100 m<u>depth</u>), and outer (100 to 200 m<u>depth</u>) <u>continental</u> shelf throughout the BSAI. Relative abundance of age 1 pollock is used as an early indicator of year class strength and is highly variable (presumably due to survival factors and differential availability between years) -, as depicted in Figures E-6 and E-13.
- **Subadults:** Late Juveniles: EFH for subadult late juvenile walleye pollock is the general distribution habitat related density area for this life stage, located in the lower and middle portion of the water column along the inner (0 to 50 m_depth), middle (50 to 100 m_depth), and outer (100 to 200 m_depth) continental shelf throughout the BSAI. Substrate preferences, if they exist, are unknown, as depicted in Figures E-6 and E-13. Subadult EFH encompasses most of the EBS survey area (Laman et al. 2022). In the AI, EFH for subadult walleye pollock is similar to early juveniles though with an increased depth range, extending out towards the continental slope and deeper waters (Harris et al. 2022).
- Adults: EFH for adult walleye pollock is the <u>general distribution habitat related density</u> area for this life stage, located in the lower and middle portion of the water column along the entire <u>continental</u> shelf (~10 to 200 m <u>depth</u>) and slope (200 to 1,000 m <u>depth</u>) throughout the BSAI. Substrate preferences, if they exist, are unknown, as depicted in Figures E-1 through E-4 and E-8 through E-11.

4.2.2.2.20 Yellowfin sole

- **Eggs:** EFH for yellowfin sole eggs is the general distribution area for this life stage, found to the limits of inshore ichthyoplankton sampling over a widespread area, to at least as far north as Nunivak Island, as depicted in Figure E 43.
- **Larvae:** EFH for yellowfin sole larvae is the general distribution area for this life stage. Larvae have been found to the limits of inshore ichthyoplankton sampling over a widespread area, to at least as far north as Nunivak Island, as depicted in Figure E 38.
- **Settled Early Juveniles:** EFH for <u>settled</u> early juvenile yellowfin sole is the general distribution area for this life stage, located in the lower portion of the water column within nearshore bays and along the inner (0 to 50 m<u>depth</u>), middle (50 to 100 m<u>depth</u>), and outer (100 to 200 m<u>depth</u>) <u>continental</u> shelf throughout the BSAI wherever there are soft substrates consisting mainly of sand. Upon settlement in nearshore areas, juveniles preferentially select sediment suitable for feeding on meiofaunal prey and burrowing for protection. Juveniles are separate from the adult population, remaining in shallow areas until they reach approximately 15<u>0</u> emm. Most likely are habitat generalists on abundant physical habitat, as depicted in Figure E-37.
- <u>Subadults:</u> Late Juveniles: EFH for <u>subadults</u> late juvenile-yellowfin sole is the general distribution area for this life stage, located in the lower portion of the water column within nearshore bays and along the inner (0 to 50 m <u>depth</u>), middle (50 to 100 m <u>depth</u>), and outer (100 to 200 m <u>depth</u>) <u>continental</u> shelf throughout the BSAI wherever there are soft substrates consisting mainly of sand, as <u>depicted in Figure E 37</u>. <u>Subadult EFH for subadult</u> yellowfin sole is the majority of the EBS shelf area and NBS (Laman et al. 2022).
- Adults: EFH for adult yellowfin sole is the general distribution area for this life stage, located in the lower portion of the water column within nearshore bays and along the inner (0 to 50 m depth), middle (50 to 100 m depth), and outer (100 to 200 m depth) continental shelf throughout the BSAI wherever there are soft substrates consisting mainly of sand, as depicted in Figures E 39 through 42.
 - 5. In Section 4.2.2.3, update figure numbers in numerical order consistent with the remaining document.
 - 6. In Section 6.1.3.2, insert the following new paragraph at the end of the section:

From 2019 to 2023, the Council reviewed information provided by NMFS for the EFH 5-year Review for the Council's managed species, which was documented in the draft Essential Fish Habitat 5-year Review Summary Report (Harrington et al. 2023). The review evaluated new information on EFH, including EFH descriptions and identification, new species distribution models and maps, fishing and non-fishing activities that may adversely affect EFH, and research priorities. The Council recognized the new information that these updates provide, and recommended omnibus amendments to the BSAI Groundfish FMP, the GOA Groundfish FMP, the BSAI King and Tanner Crab FMP, and the Arctic FMP, respectively, in 2023. The Council should note that the Salmon FMP is being updated with EFH maps from Echave et al. (2012), and that EFH maps and text descriptions for the Salmon FMP were not produced for the 2023 EFH Review.

7. In Section 6.3, insert the following references alphabetically:

6.3 Literature Cited

- Echave, K., M. Eagleton, E. Farley, and J. Orsi. 2012. A refined description of essential fish habitat for Pacific salmon within the U.S. Exclusive Economic Zone in Alaska. U.S. De. Commer., NOAA Tech. Memo. NMFS-AFSC-236, 104 p.
- Harrington, G. A., J. L. Pirtle, M. Zaleski, C. Felkley, S. Rheinsmith, and J. T. Thorson. Essential Fish Habitat 2023 5-year Review Summary Report. U.S. Dep. Commer., NOAA Tech. Memo. NMFSf/AKR-31, 135 p. <u>https://doi.org/10.25923/ve1v-ns96</u>.
- Harris, J., E. A. Laman, J. L. Pirtle, M. C. Siple, C. N. Rooper, T. P. Hurst, and C. L. Conrath. 2022. Advancing model-based essential fish habitat descriptions for North Pacific species in the Aleutian Islands. U.S. Dep. Commer., NOAA Tech. Memo. NMFS-AFSC-458, 406 p. <u>https://doi.org/10.25923/ffnc-cg42</u>
- Laman, E. A., J. L. Pirtle, J. Harris, M. C. Siple, C. N. Rooper, T. P. Hurst, and C. L. Conrath. 2022. Advancing model-based essential fish habitat descriptions for North Pacific species in the Bering Sea. U.S. Dep. Commer., NOAA Tech. Memo. NMFS-AFSC-459, 538 p. https://doi.org/10.25923/y5gc-nk42
 - 8. In Appendix A, insert the following description of this amendment in sequential order, and include the effective date of the approved amendment.

<u>Amendment XXX</u>, implemented on ____ (*insert effective date*) ____, revised Amendment 115:

1. Revise EFH description and maps by species, and update life history, distribution, and habitat association information (EFH component 1), based on the 2023 EFH 5-year Review.

2. Update the model used to determine fishing effects on species' core EFH areas, and the evaluation of EFH impacts from fishing activities (EFH component 2).

3. Update description of EFH impacts from non-fishing activities, and EFH conservation recommendations for non-fishing activities (EFH component 4).

- 4. Update the research and information needs (EFH component 9).
- 9. Replace Appendix D with the attached file (EFH descriptions).
- 10. Replace Appendix E with the attached file (EFH maps).
- **11.** Replace Appendix F with the attached file (fishing effects, non-fishing effects, and cumulative effects).
- **12.** Replace Section H.4 in Appendix H with the attached file (EFH research and information needs).
- 13. Update the Table of Contents for the main document.
- 14. Update the Table of Contents for the appendices.

Life History Features and Habitat Requirements of Fishery Management Plan Species

This appendix describes habitat requirements and life histories of the groundfish species managed by this fishery management plan. Each species or species group is described individually, however, summary tables that denote habitat associations (Table D-1), biological associations (Table D-2), and predator-prey associations (Table D-3) are also provided.

In each individual section, a species-specific table summarizes habitat. The following abbreviations are used in these habitat tables to specify location, position in the water column, bottom type, and other oceanographic features.

Location

- BAY = nearshore bays, with depth if appropriate
- (e.g., fjords)
- BCH = beach (intertidal) BSN = basin (>3,000 m)
- DSIN = DaSIII (>3,0)
- FW = freshwater
- ICS = inner continental shelf (1-50 m)
- IP = island passes (areas of high current), with depth if appropriate
- LSP = lower slope (1,000-3,000 m)
- MCS = middle continental shelf (50-100 m)
- OCS = outer continental shelf (100-200 m)
- USP = upper slope (200-1,000 m)

Water column

- D = demersal (found on bottom)
- N = neustonic (found near surface)
- P = pelagic (found off bottom, not necessarily associated with a particular bottom type)
- SD/SP = semi-demersal or semi-pelagic, if slightly greater or less than 50% on or off bottom

General

- NA = not applicable
- U = unknown
- EBS = eastern Bering Sea
- GOA = Gulf of Alaska
- EFH = essential fish habitat

Bottom Type

- C = coral
- CB = cobble
- G = gravel
- K = kelp
- M = mud
- MS = muddy sand
- R = rock
- S = sand
- SAV = subaquatic vegetation (e.g., eelgrass, not kelp)
- SM = sandy mud

Oceanographic Features

- CL = thermocline or pycnocline
- E = edges
- F = fronts
- G = gyres
- UP = upwelling

Life Stage

- A = adult
- S = subadult
- SEJ = settled early juvenile
- L = larvae
- E = eggs

| | | | | | T | | | Г | | | | | Т | | | | | | T | | | <u> </u> | | | ٦ | _ | hy | sic | al | Г | _ | | | | | | | | | | Т | | | | | _ | - | | | Т | | | - | | | | | | | | (| Oce | ano |)- | |
|-----------------|------------|------------|-----------|---------------|----------|--------------------|-----|----------|----------------|-----------|-----------|------------------|---|-------------|-----------|-------------|------|---------------|-------|--------------|-------------------------------|----------|-------------|--------------------------|---------------|-----------------|-------|--------------------|-------------------|----------------|-----------|---------------|-----------------|----------------------------|------------|--------------|------------------|---------------------|---------------------|--------|------|------|-----------------------------------|----------|--------|-----------|-----------|-------|----------------|-------------------------|------------------------|--------------|------------|---------------|----------|----------------------|-------------|-------------------------|------------|------------|-----------------------|--------|-----------------|-------------------|------------|
| BSAI Groundfish | | Ne | ars | ho | re | Sh | elf | | | Slo | pe | | | F | | ratı ere | | | | | Lo | oca | tio | n | | C |)ce | anc |)- | | | | | Su | bst | trat | e | | | | | | | St | tru | ctu | re | | | L | С | om | mu | nit | y A | ss | oci | atio | ons | | | graj | phic | C | L . |
| | 1 | L | | | 4 | | | 1 | | | | | | | | | | - | | | | | | | | | gra | phy | 1 | | _ | _ | _ | | | | | | | | 4 | | | | | | | | | 4 | | | _ | | | | | | | _ | Pr | ope | ertie | es | |
| Species | Life Stage | Freshwater | Estuarine | Intertidal | Subtidal | 1-50m Inner Middle | | Γ | 301-500m Upper | | | 1001-3000m Lower | | Island Pass | Bay/Fjord | Bank | Flat | Edge | Gully | ourarce | Near surrace Semi-demercel | Demersal | -200m (epi) | 201-1000m (meso) Pelagic | 1000m (bathy) | Upwelling areas | Gyres | r ner mo/pycnocime | Edges (ice. bath) | Organic Debris | Mud | Sand | Gravel | Mud & sand Mud & gravel | sand & mud | Gravel & mud | Gravel & sand | Gravel & sand & mud | Gravel & mud & sand | Cobble | YOCK | Bars | ounes Slumos/Rock falls/Debris | Channels | edges | Pinnacles | Seamounts | Reefs | vertical Walls | Man-made Alcel Cover | Agai Cover Anenomes | Inchinoderms | Soft Coral | -lard Coral | Mollusca | unt Agaeweip Kein | Polychaetes | orgenees Sea Grasses | Sea Onions | T unicates | Temperature (Celsius) | VI | Salinity (ppt) | Oxygen Conc (ppm) | Life Stage |
| Alaska Plaice | A | 1 | | - | | x b | | (| | | | - | Ť | +- | 1 | | | | 1 | 1 | | x | | | ^ | 7 | 1 | 1 | 1 | Ĕ | x | x | 4 | | x | ľ | Ĕ | 1 | 1 | | Ť | - | | T | | | | - | - | | 1 | | | - | - | + | | | 1 | | - | Ť | - | <u> </u> | A |
| | S | | | | T | xb | c x | c | \square | \square | | | | \top | \square | | | | | 1 | | x | | \square | | | | + | \top | | х | | + | | х | | | | | | T | | | \top | \top | | | | | T | | | | | | | | \top | | Π | | \top | | | S |
| | SEJ | | | | | xD | ¢ | | | | | | | | | | | | | | | X | | | | | | | | | х | х | | | х | | | | | | | | | | | | | | | | | | | | | | | | | | | | | | SE. |
| | L | | | | | xD | | C | | | | | | | | | | | | | | | х | | | | - 3 | < _ | | | | | | | | | | | | | | | | | | | | | | | | | | | | | | | | | | | | | L |
| | Ε | | | | 4 | x | _ | C | | | | | | | | | | | | | | | х | | Ц | | | | | | Ъ | ц | $ \rightarrow $ | | | | \square | | | | | | | | | | | | | | | | | | | | | | | \square | | 4 | | | E |
| Arrowtooth | Α | 1 | | \rightarrow | 4 | x | | (X | х | х | | | 4 | | | | | | _ | | | X | | | | \rightarrow | | | | | х | | х | | х | | | | | | + | | | | | | | | | 4 | | | | | \perp | | | | | \square | | | | | Α |
| Flounder | S | _ | | \rightarrow | | x | | C | | | | _ | - | | | | | \rightarrow | _ | + | _ | × | | | | \rightarrow | | | _ | | | х | | | x | | | _ | _ | | + | | _ | 1 | | | | | _ | 4 | | | | _ | \perp | | | \perp | 1 | \square | | + | \square | | S |
| | SEJ | 4 | | \rightarrow | | x | | Ł | \vdash | - | \square | \rightarrow | - | + | - | | | + | + | + | + | X | - | - | | + | + | + | + | | x | x | x | + | x | - | | \rightarrow | + | + | + | _ | + | + | - | | | - | + | + | + | - | | \rightarrow | + | + | + | + | + | \square | <u> </u> | + | \rightarrow | | SE. |
| | L | _ | \square | \rightarrow | | x | _ | | + | + | \square | _ | + | + | - | | | + | + | + | + | + | х | - | | + | - 1 | (| + | | ⊢ | ⊢ | + | + | _ | - | | \rightarrow | _ | | - | _ | + | + | - | | | - | + | + | _ | - | | _ | + | + | + | + | + | \square | <u> </u> | + | \rightarrow | | L |
| | E | - | \square | - | _ | x | _ | | х | - | \vdash | - | + | - | - | | | + | + | + | | X | _ | - | | _ | + | - | | | ⊢ | + | - | + | - | + | \vdash | - | - | | | + | + | + | + | | | - | + | ÷ | + | + | | _ | + | - | | +- | +- | + | | +- | | | E |
| Atka Mackerel | A | - | \square | + | + | x | (IX | (X | ⊢ | - | \vdash | + | + | × | - | \square | | + | | _ | - | X | - | - | | × | + | | X | | ⊢ | x | × | + | +- | + | $\left \right $ | + | - | x | × | + | + | + | + | | | х | + | ÷ | + | + | | × | + |) | × | + | + | + | 3-5 3-12 | | 17 | | A |
| | S | ⊢ | \vdash | + | + | + | + | ÷ | ⊢ | + | \vdash | + | ÷ | + | ⊢ | \square | | + | 2 | | | + | + | + | | + | + | + | + | | \vdash | \vdash | + | + | +- | + | $\left \right $ | + | + | + | + | + | + | + | + | | | + | + | ÷ | + | + | | + | + | + | + | + | + | | | | \rightarrow | | S |
| | E | ⊢ | \vdash | + | + | x | | | ⊢ | + | \vdash | + | ÷ | - | ⊢ | \square | | + | - 12 | X | ĸ | - | - | + | | + | + | + | + | | \vdash | \vdash | - | + | +- | + | $\left \right $ | + | - | | | + | + | + | + | | | + | + | ÷ | + | + | | + | + | - | - | + | + | | 2-12 | | \rightarrow | | L |
| Flathead Sole/ | A | - | \vdash | + | | x) | - | | ┝ | + | \vdash | + | ÷ | - | ┝ | Н | | + | + | + | + | x | - | + | \square | + | + | + | - | | х | - | ÷ | + | ~ | + | | + | - | ×) | ^ | + | + | +- | + | | | - | + | ÷ | + | + | | + | + | + | × | + | +- | ⊢ | 3-10 | 4 | \rightarrow | | A |
| Bering Flounder | ŝ | ⊢ | \vdash | + | _ | $\frac{x}{x}$ | _ | <u>^</u> | ⊢ | + | \vdash | + | ÷ | + | ⊢ | \vdash | | + | + | + | + | +0 | - | + | | + | + | + | - | | | x | ÷ | + | × | + | × | + | + | + | + | + | + | + | + | | | + | + | ÷ | + | + | | + | + | + | + | + | + | ⊢ | <u> </u> | + | + | | s |
| Complex | SEJ | | \vdash | + | | x | | ` | ⊢ | \vdash | \vdash | + | ÷ | + | ⊢ | \square | | + | + | + | + | +0 | - | + | \square | + | + | + | + | | | x | ÷ | + | +^ | + | ^ | + | + | + | ÷ | + | + | + | + | | | + | + | ÷ | + | + | | + | + | + | + | + | + | ⊢ | <u> </u> | + | + | | SE. |
| complex | L | 1 | \vdash | + | | x | | | + | + | \vdash | + | ÷ | + | ⊢ | \vdash | | + | + | + | + | +^ | x | + | \square | + | - | | + | | \neg | Â | <u></u> | + | x | + | \vdash | + | + | + | ÷ | + | + | + | + | | | + | + | ÷ | + | + | | + | + | + | + | + | + | ⊢ | <u> </u> | + | + | | L |
| | E | t | \vdash | + | | xb | | с с | \vdash | \vdash | \vdash | + | ÷ | + | \vdash | \vdash | | + | | + | + | + | x | + | | + | + | + | + | | $ \dashv$ | \rightarrow | + | + | +^ | + | + | + | + | + | + | + | + | + | + | | | + | + | ÷ | + | + | | + | + | + | + | + | + | ⊢ | <u> </u> | + | + | | Ē |
| Greenland | A | _ | H | + | t | 1 | X | x | x | х | x | x | T | + | + | H | | x | × | + | + | x | - | + | H | + | + | + | + | | x | x | x | | <i>c</i> | + | | + | + | + | t | + | + | + | + | | | + | + | t | + | + | | + | + | + | + | + | + | H | <u> </u> | + | + | | A |
| Turbot | S | | \vdash | + | t | xb | _ | 1 | 1 | <u> </u> | - | - | T | + | + | H | | - | - | + | + | x | _ | + | | + | + | + | + | | x | | - | 5 | - | + | + | + | + | + | T | + | + | + | + | | | + | + | t | + | + | | + | + | + | + | + | + | H | <u> </u> | + | + | | S |
| | SEJ | | \square | + | 1 | - | + | t | \vdash | \vdash | \vdash | + | T | + | \vdash | H | | + | | + | + | × | + | \vdash | | + | + | + | + | | x | | + |) | _ | + | | + | + | + | T | + | + | + | + | | | + | + | t | + | + | | + | + | + | + | + | + | H | <u> </u> | + | + | | SE. |
| | L | | \square | + | T | xb | d x | (x | x | \vdash | \vdash | + | T | + | \vdash | H | | + | | + | + | + | x | \vdash | | + | 1 | <hr/> | + | | | 1 | + | - | - | + | \square | + | + | + | t | + | + | + | + | | | + | + | t | + | + | | + | + | + | + | + | + | H | <u> </u> | + | + | | L |
| | E | E | | + | | x b | | (X | x | \vdash | \square | + | | + | \vdash | Η | | + | | $^{+}$ | + | + | x | \vdash | | + | + | + | + | | | \uparrow | + | + | + | + | | - | + | | T | + | + | + | + | | | - | + | T | + | + | | - | + | + | + | + | + | H | | + | + | | E |
| Kamchatka | Α | | Π | | T |) | () | (X | х | х | х | | T | | | | | | | | | X | | | | | | | | | х | х | х | | х | | | | | | Т | | | | | | | | | T | | | | | | | | | | Π | | T | | | Α |
| Flounder | S | | | | |) | c x | (X | х | | | | | | | П | | | | T | | × | | | | | | | | | х | х | х | | х | | | | | | | | | | | | | | | | | | | | | | | | | Π | | | | | S |
| | SEJ | | | | |) | () | C | | | | | | | | | | | | | | X | | | | | | | | | х | х | х | | х | | | | | | | | | | | | | | | | | | | | | | | | | | | | | | SE. |
| | L | | | | |) | | (X | х | | | | | | | | | | | T | | | | х | | | | | | | | | T | | | | | | | | Ι | | | | | | | | | | | | | | T | | | | | | | | | | L |
| | E | | | | |) | c x | x x | х | | | | | | | | | | | | | | | | | | | | | | | | | | | | | | | | | | | | | | | | | | | | | | | | | | | | | | | | E |
| Northern Rock | Α | | | | | x | | C | | | | | T | | | | | | T | T | | Х | | | | | | | | | х | | | | х | - | | | | | T | | | | | | | | | Г | | | | | | T | | | | | | | | | Α |
| Sole | S | | | | | xD | (| | | | | | | | | | | | | | | х | - | | | | | | | | х | | | | х | | | | | | | | | | | | | | | | | | | | | | | | | | | | | | S |
| | SEJ | | \square | | - 14 | x | | | | | | _ | | | | | | | | | | Х | | | \square | | | | | | х | х | \square | | х | | \square | | _ | | | | | | | | | | | | | | | | | | | | | \square | | 4 | | | SE. |
| | L | 1 | \square | | | x | | | | | | | + | | | | | _ | | \perp | | | х | | \square | |) | (| | | \vdash | \square | \perp | | | | | | | | 4 | | | | | | | | | | | | | | | \perp | | | | \square | | 4 | | | L |
| | Ε | 1 | Ц | | 4 | x | - | - | | - | \square | | + | | | | | _ | | _ | | Х | | | Ц | | - | | | | ⊢ | ⊢ | + | | | - | \square | | | | 4 | | | | | | | | | | | | | | | | | | | \square | | + | $ \rightarrow $ | | E |
| Northern | Α | 1 | | | 4 | | (X | C | | | | | | | | х | | - | | \perp | | X | | 1 | | | | | | | \vdash | \square | + | | | | \square | | _ | x | _ | | | | | | | | | | | | | | \perp | | | | | \square | | 4 | $ \rightarrow $ | | Α |
| Rockfish | S | _ | \square | | 4 |) | (X | C | 1 | - | | \rightarrow | + | | | х | х | - | 1 | \downarrow | _ | X | 1 | | \square | | + | - | | | ⊢ | ⊢ | + | | _ | - | \square | \rightarrow | | x | × | - | | | | | | | - | 1 | | 1 | | \rightarrow | | + | | \perp | | \square | | 4 | \square | _ | S |
| | SEJ | - | \square | | 4 | - | + | | - | 1 | \square | \rightarrow | 4 | | | | | - | | + | + | \perp | X | 1 | | | - | + | | | ⊢ | \dashv | + | | _ | - | \square | | \rightarrow | | + | - | | | | | | | - | | | - | | | + | | | \perp | \perp | \square | | 4 | $ \rightarrow $ | | SE. |
| | L | | | | 1 | | | | | | | | | | | | | | | | | | | | | | | | | | | \square | | | | | | | | | | | | | | | | | | | | | | | | | | | | | | | | | L |

 Table D.1
 Summary of habitat associations for BSAI groundfish.

| BSAI Groundfish | | Nea | | | | ihel | | | | ope | | | | | ratı | ım | | ľ | | Loc | | | | | Ph Oc | ysi ear | ical no- | | | | | ; | Sut | ost | rat | е | | | | | | | St | tru | ctu | re | | | (| Co | mm | nur | ity | As | S 0 | cia | tio | ns | | ç |)cea jrap | hic | | Γ |] |
|---------------------------|------------|-----------------|-----------|----------|-------------|-----------|-----|----------------|-----------------|------------------|------------------|---|-------------|-----------|-----------|--------------|----------|---------|--------------|-----------------|--------------|--------------|--------------------------|-------------------|----------|-------------------|-------------|-------------------|----------------|--------------|---------|------------|--------------|------------|--------------|---------------|---------------------|---------------------|----------------|------|---------|--------------------------|----------|--------|-----------|--------------|-------------------------|-----------|------------|---------------|--------------|-----------|------------|------------------|------------|-------------|-------------|------------|-----------|-----------------------|----------------|---------------|-------------------|------------|---|
| | | | | | | | | | | | | | | | | | <u> </u> | | | | | | | | g | rap | hy | | | | | | | | | | | | | | | | | | | | | | | | | | | | | | | | | Pr | ope | rtie | s | | |
| Species | Life Stage | Freshwater | Estuarine | Subtidal | 1-50m Inner | | | 201-500m Upper | 501-700m Interm | | 1001-3000m Lower | | Island Pass | Bay/Fjord | Bank | Flat | Edge | Surafce | Near surface | Semi-demersal | Demersal | T | 201-1000m (meso) relagio | / Inwelling areas | Gvres | Thermo/pycnocline | Fronts | Edges (ice, bath) | Organic Debris | Mud | Gravel | Mud & sand | Mud & gravel | Sand & mud | Gravel & mud | Gravel & sand | Gravel & sand & mud | Gravel & mud & sand | Cobble Rock | Rars | Sinks | Slumps/Rock falls/Debris | Channels | Ledges | Pinnacles | Seamounts | Meets Mertical Malls | Man-made | Agal Cover | Anenomes | Enchinoderms | SOT COTAI | Malli isaa | Drift Algae Welp | Keb | Polychaetes | Sea Grasses | Sea Onions | Tunicates | Temperature (Celsius) | Salinity (pot) | comment (bbc) | Oxygen Conc (ppm) | Life Stage | |
| Octopus | Α | |) | k x | х | x | xD | хX | (x | x | х |) | | | | | x | | | | | x : | x | Ť | | | | Ī | | | T | T | Ī | | | | | | | Ī | | T | | | | | | | | Ī | | T | T | T | Ī | | | | Ť | | | | | Α | 1 |
| | S | | | | | | | | | | | | | | | | | | | | | | | | | | | | | | Τ | | | | | | | | | | | | | | | | | | | | | T | Γ | | | | | | | | | | | S |] |
| | SEJ | Ц | \perp | \perp | | \square | | \perp | | | \rightarrow | - | \perp | | | \downarrow | \perp | 1 | | \square | \downarrow | \perp | \perp | | ⊢ | | | _ | \perp | \perp | \perp | \perp | | | | | \rightarrow | \perp | \perp | | \perp | \perp | ⊢ | | \square | + | \perp | | \square | \downarrow | \perp | \perp | ⊥ | \perp | | | | \square | 4 | | | _ | | SE. | J |
| | E | H | + | + | | \square | - | + | + | | + | + | + | + | | \downarrow | + | ł- | - | \square | + | + | + | + | ╞ | | \square | _ | + | + | + | + | - | | | | + | + | + | | + | + | + | | \square | + | + | | \vdash | + | + | + | ╀ | + | - | | | \square | - | | | _ | | L E | 4 |
| Other Flatfigh | | ⊢ | + | +- | | | | | | | + | + | ╋ | ┝ | | + | + | ÷ | ┝ | \vdash | | + | + | + | ╋ | + | \vdash | + | + | | - | ┿ | - | | \vdash | \vdash | + | + | ┿ | | ╋ | ┿ | ╋ | | \vdash | + | + | | \vdash | + | + | ┿ | ╋ | ╋ | ┝ | ┝ | H | \vdash | - | | + | + | | | |
| Other Flatfish Complex | AS | H | + | + | | | XD | _ | (X | × | + | + | + | ┢ | \vdash | + | + | ÷ | ┢ | $ \rightarrow $ | x | + | + | + | ╀ | + | \square | + | _ | x) x) | _ | + | - | x | _ | \square | + | + | + | + | + | + | ╋ | | \vdash | + | + | + | \vdash | + | + | + | + | + | ┢ | ⊢ | \vdash | \vdash | ÷ | | - | + | | AS | + |
| complex | SEJ | H | + | + | x | _ | ^ | + | - | \vdash | + | ÷ | + | ┢ | \vdash | + | + | t | + | | x | + | + | + | ┢ | + | \vdash | + | _ | x | _ | + | | x | | \vdash | + | + | + | + | + | + | + | | \vdash | + | + | + | \vdash | + | + | + | + | + | ┢ | ⊢ | \vdash | + | ÷ | | + | + | | SE. | ī |
| | 1 | H | + | + | | x | x | x x | | \vdash | + | ÷ | + | + | \vdash | + | + | t | + | \vdash | | x | + | t | + | x | \square | + | | x b | | + | Ê | ^ | \vdash | \square | + | + | + | | + | + | + | | \vdash | + | + | + | \vdash | + | + | + | + | + | ┢ | ⊢ | \vdash | + | ÷ | | + | + | | L | |
| | E | H | + | + | | x | _ | x x | - | \vdash | + | | + | + | \square | ┥ | + | t | + | \vdash | _ | x | + | t | + | - | \vdash | + | + | - | + | + | + | | \square | \vdash | + | + | + | | + | + | + | | \vdash | + | + | + | \vdash | + | + | + | $^+$ | + | + | \vdash | \square | \vdash | 1 | | + | + | | E | 1 |
| Other Rockfish | Ā | H | + | + | | | x | хx | (X | x | х | | + | + | x | + | x | ¢ | - | H | х | | + | | + | | | | + | + | × | (| - | | | | + |) | хx | < | + | + | + | | H | x | + | | H | + | + | ╈ | ╈ | + | \vdash | | | | | | | | | A | |
| Complex | S | П | + | + | | x | x | × | + | | + | | + | + | x | + | x | E | + | H | x | + | + | | t | \square | \square | | + | + | × | (| + | | | | + | + | × | < _ | + | + | + | | H | + | + | \square | H | + | + |) | (| + | + | \vdash | \square | | 1 | | \square | + | | S | |
| | SEJ | | | | | | | | | | | | | | | | | | | | | х | | | | | | | | | | | | | | | | | | | | | | | | | | | | | | | T | | | | | | | | | | | SE. | J |
| | L | | | | | | | | | | | | | | | | | | | | | х | | | | | | | | | | | | | | | | | | | | | | | | | | | | | | | Τ | | | | | | | | | | | L | Т |
| | E | | | | | | | | | | | | | | | | | | | | | х | | | | | | | | | | | | | | | | | | | | | | | | | | | | | | | Γ | | | | | | | | | | | Ε | |
| Pacific Cod | Α | | | | х | х | x | хх | (| | |) | (X | x | х | х | X | ¢ – | | х | _ | | | | | | | | 1 | xD | () | (X | х | х | х | х | x | x | x | | | | | | | | | | | | | | | | | | | | | | | | | Α | |
| | S | Ц | | | х | х | x | хх | (| | |) | (X | x | х | х | x | < . | | х | _ | | | | | | | | | x | () | (X | + | - | х | х | - | x | × | | | | | | \square | | | | | | | \perp | \perp | | | | х | | 4 | | | | | S | |
| | SEJ | \square | | X | х | х | х | + | _ | | \rightarrow |) | (X | X | х | х | x | < . | | х | - | \perp | \perp | | ⊢ | | | _ | - 1 | x | () | (X | x | х | х | х | х | х | + | | + | + | 1 | | \square | _ | _ | | \square | \rightarrow | + | + | ⊥ | | | | | | 4 | | | _ | | SE. | |
| | L | Ц | + | + | х | х | х | _ | _ | \square | \rightarrow |) | (X | x | х | х | x | < | 1 | \square | 4 | x | + | + | ╞ | | | _ | + | + | + | + | 1 | | | | \rightarrow | + | + | - | + | + | ┶ | | \square | + | + | | \square | \rightarrow | + | + | ∔ | + | ⊢ | ⊢ | | \square | - | | | | | L | |
| | E | | + | +- | | \vdash | + | + | +- | \square | + | + | +- | + | | 4 | + | ÷ | +- | \vdash | x | + | + | + | ╇ | | \square | - | + | + | + | +- | + | | | \square | + | + | + | + | + | + | ┿ | | \vdash | + | + | | \vdash | -+ | + | + | ╇ | + | ┝ | ┝ | \square | \vdash | - | 3-6 | 13-: | 23 7 | 2-3 | E | |
| Pacific Ocean | AS | H | + | + | | | XD | XX | - | $\left \right $ | + | | + | + | х | x | x | < | + | × | x | × | + | × | - | \vdash | \square | - | _ | | | XX | | | \vdash | \square | + | _ | XX | _ | + | + | ┢ | | \vdash | | + | + | \vdash | + | - ' | × | ╀ | + | + | - | \square | \vdash | - | | - | + | | A S | |
| Perch | SEJ | H | + | + | ~ | x | × × | × – | +- | $\left \right $ | + | + | + | ┢ | \vdash | + | + | ÷ | ┢ | | - | x | - | | - | + | \square | + | + | <u>× '</u> | 1 | | + | | \vdash | \square | + | - | XX | - | + | + | ╋ | | \vdash | ÷ | + | + | \vdash | + | + | + | + | + | ┢ | ⊢ | \vdash | \vdash | ÷ | | - | + | | SEJ | T |
| | 363 | H | + | + | <u>^</u> | Ĥ | ^ | + | + | $\left \right $ | + | | + | ┢ | \vdash | + | + | ÷ | | x | | x | ÷ť | Ή¢ | - | + | \vdash | + | + | + | ť | | ┢ | | \vdash | \vdash | + | ť | <u>+</u> ^ | ` | + | + | ╋ | | \vdash | ^ | + | + | \vdash | + | + | + | + | + | ┢ | ⊢ | \vdash | \vdash | ÷ | | - | + | | L | |
| Rougheye/ | A | | + | + | | \vdash | | x x | , | \vdash | + | | × | + | | + | x | t | Ê | | × | - | - | f | + | \square | H | × | | x b | () X | (x | × | × | x | x | × | xD | хx | 6 | + | ╈ | ╈ | | \vdash | x | ╈ | | ⊢+ | + | + | _ | , | ╈ | ┢ | ⊢ | H | + | 1 | | - | + | _ | Ā | |
| Blackspotted | S | H | + | + | | \vdash | -F | - | | | + | | x | | \vdash | ┥ | - | t | + | \vdash | x | + | + | + | + | \vdash | \vdash | - | + | - | + | - | | - | - | | - | - | - | - | + | + | + | | \vdash | - | + | + | \vdash | + | + | + | + | + | + | \vdash | | \vdash | 1 | | - | + | | S | H |
| Rockfish | SEJ | \vdash | + | + | t | x | x | хx | (x | x | + | | 1 | t | | + | + | t | x | \vdash | | + | + | t | t | | | | + | + | $^{+}$ | + | $^{+}$ | | Η | H | + | + | + | | + | + | 1 | | \vdash | + | + | \square | \vdash | + | + | $^{+}$ | $^{+}$ | + | t | \vdash | Η | + | | | | + | | SE. | ī |
| | L | | + | + | | H | | | | \square | + | | + | \top | | 1 | + | Т | \top | H | + | | x | | + | | | | + | + | + | + | \top | | | | + | + | + | | + | + | + | | H | + | + | \square | \square | + | + | + | t | \top | \top | \square | | | 1 | | | + | | L | |
| Sablefish | Α | | | | | |) | хx | (X | х | х | | | х | | | 1 | ¢ | | | х | | | X | 1 | | | | 1 | x | () | C | | | | | |) | хх | ¢ | | | | | | х | | | | | | | T | | | | | | | | | | | Α | 1 |
| | S | | | | | | x | хх | (X | | | | | х | | | 3 | < . | | | х | | | X | (| | | | 1 | xD | () | ¢ | | | | | |) | хх | ¢ | | | | | | | | | | | | | | | | | | | | | | | | S SEJ | 1 |
| | SEJ | | | | х | х | х | | | | | | | х | | | | | | | х | x : | x | X | | | | | | | | | | | | | | | | | | | | | | | | | | | | | T | | | | | | | | | | | SE. | J |
| | L | | | | | х | x | _ | (X | | X | x | | | | | | X | х | | | T | T | X | | | | | | T | Γ | | | | | | | | | | | | | | | | | | | | | T | Γ | | | | | | | | | | | L E | |
| | E | | | | | |) | хх | (X | х | X | x | | | | | | | | | - | ~ . | х | X | | | | | | T | Γ | | | | | | | | | | | | | | | | | | | | | T | Γ | | | | | | | | | | | | |
| Shark Complex | Α | Ц | 1 | K X | х | х | x | xx | (X | х | X : | x | (X | X | х | х | x | (X | x | х | х | X | x | | | | | | x | x | | (X | x | х | х | х | x | x | хх | < 🗌 | | | | | | | | | | | | | | | | | Ц | | _ | | | | | Α | |
| | S | \square | | | | | | | | | \perp | | | | | | | | \bot | \square | \downarrow | \perp | | | | | | | \perp | \perp | \perp | \perp | \bot | | | \square | \perp | | \perp | | | | | | | | | | \square | \downarrow | | \perp | \perp | \perp | \vdash | | \square | \square | - | | | | | S | |
| | SEJ | \vdash | + | + | | \square | | + | _ | | + | + | + | 1 | | | - | | 1 | \square | \downarrow | + | _ | | - | | | | + | _ | + | + | 1 | | Ц | \square | + | + | + | | + | - | - | | \square | + | - | | \vdash | \downarrow | + | + | + | 1 | 1 | 1 | Ц | \square | + | | | - | | SEJ E | J |
| | E | $ \rightarrow $ | | | | | | | | | | | | | | | | | | | | | | | | | | | | | | | 1 | | | | $ \downarrow$ | | | | | | | | | | | | Ц | | | | | | | | | | 4 | | | | | E | |

Table D.1 (cont) Summary of habitat associations for BSAI groundfish.

| BSAI Groundfish | | Near | rshoi | re S | ihelf | | S | lop | е | | I | St Ref | ratı ere | | | | L | .oca | ntio | n | | 0 | cea | ical no- bhy | | | | | Si | ubs | tra | te | | | | | | S | Stru | ctu | re | | | | Со | mm | uni | ity / | Ass | ocia | atio | ns | | g | ceai irapi opei | | 4 | |
|-----------------|------------|-------------------------|------------|-------------------------|-------|-----|-------|-------------------------------------|------------------|--------------|-------------------------|-----------|-------------|------|------|---------|-----------|---------------|--------------------------|-----------|----------------|-----------------|-------------------|--------------------|-------------------|----------------------|--------|--------|------------|--------------|-----------------------------|---------------|-------------|---------------------|------|------|---|--------------------------|--------|-----------|-----------|-------|-----------------------------|------------|----------|----|------------|-----------|------------------|---------------------|-------------|------------|-----------|-----------------------|-----------------------|-------------------|---|------------|
| Species | Life Stage | Freshwater Estuarine | Intertidal | Subtidal 1-50m Inner | | | -500m | 501-700m Intern 701-1000m ediate | 1001-3000m Lower | >3000m Basin | Shallows Island Deep | Bav/Fiord | Bank | Flat | Edge | Surafce | S | Semi-demersal | Jemersal 1-200m (eni) | 실질 | >1000m (bathy) | Upwelling areas | Thermo/bycnocline | Fronts | Edges (ice, bath) | Organic Debns Mud | Sand | Gravel | Mud & sand | Mud & gravel | Sarra a muu Gravel & mud | Gravel & sand | & sand & mu | Gravel & mud & sand | Rock | Bars | ļ | Slumps/Rock falls/Debris | Ledoes | Pinnacles | Seamounts | Reefs | vertical yvalls Man-made | Agal Cover | Anenomes | Ē | Hand Conal | Mollusca | Drift Algae Kelp | Kelp Polychaetes | Sea Grasses | Sea Onions | Tunicates | Temperature (Celsius) | Salinity (ppt) | Oxvaen Conc (ppm) | | Life Stage |
| Shortraker | Α | | | | | X | х | Т | | П | Т | Т | | | x | | П |) | < - | | Т | Т | Т | | х | X | (x | X | x | xb | < x | X | х | x | хx | | | Т | Т | | x | Т | Т | \square | | Т | X | | | Т | Τ | П | Т | | | | T | А |
| Rockfish | S | | | | | | | | | | \top | \top | \square | | | | П |) | < _ | | | | \top | П | | \top | \top | П | | | | Π | | | | | | | | | | | | П | | | \top | \square | | \top | | П | | | | | | S |
| | SEJ | | | | x | (X | X | хх | (X | х | + | \top | \square | | | | х | | \top | | | | \top | П | | \top | \top | П | | | | Π | | | | | | | | | | | | П | | | \top | \square | | \top | | П | | | | | 5 | SEJ |
| | L | | | | | | | | | | | | | | | | | | | х | | | | | | | | | | | | | | | | | | | | | | | | | | | | | | | | | | | | | | L |
| Skate Complex | Α | | X | хх | xD | x x | X | хх | (X | | x | (X | х | х | x | ¢ | | X) | < _ | | Т | | | | | | | | | | | | | | | | | | | | | | | | | | | | | | | | | | | | | А |
| | S | | | | | | | | | | | | | | | | | | | | | | | | | | | | | | | | | | | | | | | | | | | | | | | | | | | | | | | | | S |
| | SEJ | | | | | | | | | | | | | | | | | | | | | | Т | | | | | | | | | | | | | | | | | | | | | | | | | | | | | | | | | | | SE. |
| | E | | | |) | (X | | | | | | | | | | | | | | | | | | | | | | | | | | | | | | | | | | | | | | | | | | | | | | | | | | | | Е |
| Walleye Pollock | Α | | | | x | x x | х | | | х |) | (X | х | х | x | ¢ – | х | x | < X | x | | x | (X | х | х | X | x x | х | х | x | (X | х | х | X | x | | | | | | | | | | | | | | | | | | | 2-10 | | | | А |
| | S | | | х | x | < . | | | | |) | (X | х | х | x) | ¢ | х | x | < X | | | x | (X | х | х | X | x | х | х | x | (X | х | х | X | x | | | | | | | | | | | | | | | | | | 1 | 2-10 | | | | S |
| | L | | | | x | < . | | | | |) | (X | х | х | x) | ¢ | х | x | < X | | | x | (X | х | х | X | x | х | х | x | (X | х | х | X | x | | | | | | | | | | | | | | | | | | | | | | | L |
| | E | | | | x | x x | X | хх | (X | х |) | (X | х | х | x) | ¢ | х | х | X | | | x | (X | х | | | | | | | | | | | | | | | | | | | | | | | | | | | | | _ | | | | | Е |
| Yellowfin Sole | Α | | | _ | x | | | | | | | | | | | | \square |) | ٢. | | _ | | | | | _ | x | + + | |) | < | | | | | | | | | | | | | | | | | | | | | | | | | | | A |
| | S | | | _ | х | | | \perp | | | | | | | | | \square | 3 | ٢. | | _ | | | | | _ | x | + + | |) | - | | | | | | | | | | | | | | | | | | | \perp | | \square | 4 | | | | | S |
| | SEJ | | | х | | | | | | | | | | | | | \square |) | ٢. | \square | | | | | | X | x | | |) | < | | | | | | | | | | | | | | | | | | | | \bot | \square | | | | | 5 | SE. |
| | L | | | _ | х | | | \perp | | | | | | | | | \square | | X | + + | _ | | | | | | | | | | | | | | | | | | | | | | | | | | | | | \perp | | \square | _ | | | | | L |
| | E | | | х | x | | | | | | | | | | | | | | X | | | | | | | | | | | | | | | | | | | | | | | | | | | | | | | | 1 | | | | | | | Е |

Table D.1 (cont) Summary of habitat associations for BSAI groundfish.

| | | | | | | | | | | | Repr | odu | ctive | Trait | s | | | | | | | | | | | | | |
|---|---------|------------|------|------------|------|----------|----------|-----------|------------|------------|------------------|----------------------|------------------------|--------------|----------------------|---------------------|---------|----------|-------|-------|-----|------|------|--------|-----------|---------|----------|----------|
| | | Age | at | Maturity | | | | | | | | | | | | | | | | | | | | | | | | |
| BSAI Groundfish | Stage | Female | | Male | | | | | men | _ | | Spa | wning | j Beh | avior | | | | | Sp | baw | ning | g S | eas | on | | | |
| Species | Life St | 50% | 100% | 50% | 100% | External | Internal | Oviparous | Aplacental | Viviparous | Batch Spawner | Broadcast Spawner | Egg Case Deposition | Nest Builder | Egg/Young Guarder | Egg/Young Bearer | January | February | March | April | May | June | July | August | September | October | November | December |
| Alaska Plaice | Α | 6-7 | | | | х | | | | | | | | | | | | | х | х | х | | | | | | | |
| Arrowtooth Flounder | Α | 5 | | 4 | | х | | | | | | | | | | | х | х | х | х | | | | | | | х | х |
| Atka Mackerel | А | 3.6 | | 3.6 | | х | | | | | х | | | х | х | | | | | | | х | х | х | х | х | | |
| Flathead Sole/ Bering Flounder Complex | Α | 9.7 | | | | x | | | | | x | | | | | | x | x | x | x | | | | | | | | |
| Greenland Turbot | Α | 5-10 | | | | х | | | | | | х | | | | | х | x | х | | | | | | | х | х | х |
| Kamchatka Flounder | Α | 10 | | 10 | | х | | | | | | | | | | | х | x | х | | | | | | | | х | х |
| Northern Rock Sole | А | 9 | | | | х | | | | | х | | | | | | х | х | х | | | | | | | | | |
| Northern Rockfish | Α | 8.2 | | | | | х | | | х | х | | | | | | | | | | | | | | | | | |
| Octopus | Α | | | | | | х | | | | х | | | х | х | | | | | | | | | | | | | |
| Other Flatfish Complex | А | 350-439 mm | | 350-439 mm | | х | | | | | | | | | | | х | х | х | х | х | х | х | х | | | | |
| Other Rockfish Complex | Α | 11-12 | | | | | х | | | х | х | | | | | | | x | | | | х | | | | | | |
| Pacific Cod | Α | 5 | 20 | 5 | 20 | х | | | | | | х | | | | | | х | х | х | | | | | | | | |
| Pacific Ocean Perch | Α | 9.1 | | | | | х | | | х | х | | | | | | | х | х | х | х | | | | | | | |
| Rougheye/ Blackspotted Rockfish | Α | 24.5 | | | | | х | | | х | х | | | | | | | х | х | х | х | | | | | | | |
| Sablefish | Α | 585 mm | | 585 mm | | х | | | | | | х | | | | | х | х | х | | | | | | | | | |
| Shark Complex | А | | | | | | х | | х | | | | | | | х | | | | | | | | | | | | |
| Shortraker Rockfish | А | | | | | | х | | | х | х | | | | | | | х | х | х | х | х | х | х | | | | |
| Skate Complex | А | | | | | | х | х | | | | | х | | | | | | | | | | | | | | | |
| Walleye Pollock | Α | 3-4 | | 3-4 | | х | | | | | | х | | | | | | х | х | х | х | | | | | | | |
| Yellowfin Sole | А | 10.1 | | | | х | | | | | х | | | | | | | | | | х | х | х | | | | | |

Table D.2 Summary of reproductive traits for BSAI groundfish.

| BSAI Groundfish | | | | | | | | | | | | | F | rec | lato | or te | 0 | | | | | | | | | | | | | | | | | | | | | | | | | | | | | Pr | ey (| of | | | | | | | | | | | | | | |
|------------------------|--------------------|-------|-------|---------|------------------------|---------|-------------|----------|-----------|-------------|-----------|-------------|-------|--------------------|------------|----------|-------------|--------------------|-----------------|------------|--------------------|---------|----------------------------|---------------------|------------|----------|--------|-------------|---------|---------------|--------------|-------------------------|----------|-------------------------|------|---------|--------|----------|-------------|----------|----------|-----------|---------------|--------------------------------------|---------|--------------|----------------------|-------------------|-------------|------------------|----------------|--------------|--------------|-------------|----------------------|-------------|--------|--------|--------|-----------|-------|---------------------|
| Species | Life Stage | Algae | lants | lankton | Looplankton Diatoms | sponges | Eusphausiid | Hydroids | Amphipoda | Copepods | Starfish | Polychaetes | Squid | Philodae (gunnels) | Bivalves | nollusks | Crustaceans | chrimos, musidacae | Shrimpe Danaeid | Sand lance | Osmerid (eulachon) | Herring | Myctophid (lantern fishes) | Cottidae (sculpins) | Arrowtooth | Sockfish | salmon | Pacific cod | Halihut | Deepsea smelt | life Storie | Lite Judge Jellufish | Starfish | Chaetognaths (arrowworn | Crab | lerring | Salmon | ollock | Pacific cod | Ling cod | Rockfish | Rock Sole | Flathead Sole | Tellowin sole Arrowtooth flounder | Hailbut | Salmon Shark | acific sleeper shark | Northern Fur Seal | larbor Seal | steller sea lion | Jalls Porpoise | 3eluga whale | ciller Whale | Minke whale | Baird's beaked shale | Sperm whale | Eagles | Murres | Puffin | cittiwake | Gull | errerstrial Mammais |
| Alaska Plaice | A | | | | | 10, | - | +- | - | <u> </u> | | - | - | - | | - | - | 1 | + | 1 | 1 | +- | - | <u> </u> | - | - | - | | | | A | | , , , | 1 | 10 | - | | - | | - | - | | | | +- | | 1- | - | - | | - | - | - | - | - | | - | - | | - | Ŧ | 귀 |
| Alaska Flatec | S SEJ L E | | | | | | | | | | | | | | | | | | | | | | | | | | | | | | SE L | J | | | | | | | | | _ | | | | | | | | | | | | _ | | | _ | | | | | + | - |
| Arrowtooth | Ā | | + | | + | + | | | | | | х | x | | + | | x : | $\langle \rangle$ | : | | + | x | x | | | + | + |) | ĸ | | Ā | _ | + | ╈ | - | | + | | | | + | | | + | + | ╈ | | 1 | | | | | | | | | | + | + | + | + | - |
| Flounder | S SEJ L E | x | | x | x | | | | | | | x | | | | | × | < > | : | | | | x | | | | | 3 | ĸ | | SE L E | J | | | | | | x | x | | | | | | | | | | | | | | | | _ | | - | | | | + | - |
| Atka Mackerel | A S L E | | | | | | x | | | x x x | | | | | | | | | | | | | x | | | | | | | | A S L | | | | | | | | x | | | | | > | (x | | | x | x | x | x | | | x | | | | x | x | | + | |
| Flathead Sole/ | Ā | | + | | + | + | х | | х | х | | х | | | x : | x : | x : | < | | x | x | + | | | | + | - | ; | ĸ | | A | | + | + | | | + | | x | | - | | x |) | (X | : | + | | | | | | | | | | | + | + | + | + | - |
| Bering Flounder | S | | | | | \top | х | | х | х | | х | | | x : | x : | x : | < _ | | | | | | | | | |) | ĸ | | S | | | \top | | | | | | | | | | | | | | | | | | | | | | | | | | | + | |
| Complex | SEJ L E | x | | x | x | | | | | | | x | | | × | + | | < | | | \vdash | | | | | _ | _ | 3 | × | + | SE L E | | | | | | | | | | | + | + | | | | | | | | | | | _ | | | | | | _ | + | |
| Greenland | Α | | | | | | х | | | | х | х | х | | x : | x : | x : | <) | : | X | x | х | х | | | | х | X D | ĸ | | Α | | | | | | | | х | | | | | | | | | | | | | | | | | | | | | | T | ٦ |
| Turbot | S SEJ | | | | x | | x | | | | x | x | x | | x : | × : | x | < > | : | X | x | x | x | | | | x | x | ĸ | | S SE | | | | | | | x | x | | | |) | x | | | | | | | | | | | | | | | | | _ | - |
| | L | x | - | x | + | + | + | + | \vdash | - | \square | \vdash | + | + | + | + | + | + | + | + | + | + | + | | \vdash | + | - | + | + | + | E | | + | + | + | + | + | | \vdash | _ | + | + | + | + | + | + | + | - | | | | | + | + | | + | + | + | + | - | + | - |
| Kamchatka | A | | + | + | + | + | x | + | x | | | x | х | + | + | : | x | × | : | + | + | + | - | | \vdash | + | + | ; | ĸ | + | A | | + | + | + | + | + | | \vdash | | + | + | | + | + | + | + | 1 | | | | | - | + | - | - | + | + | + | + | + | - |
| Flounder | S SEJ | | - | | x | | x | | x | | | x | | | | : | x | × | : | | | | | | | - | - | | | | S SE | J | | | | | | x | x | | | | - | > | × | 1 | | | | | | | | | | | | - | | - | \pm | _ |
| | E | х | | x | + | | | | | | | | | - | _ | + | + | - | Ŧ | | | | | | | | | - | + | | L | | - | - | | | | | | _ | _ | - | + | + | + | | | | | | | | | | | | - | _ | - | | + | _ |
| Northern Rock | A | | + | + | + | + | + | + | x | | | x | + | + | x : | x | + | + | + | + | + | + | + | | \vdash | + | + | + | + | + | A | | + | + | + | + | + | \vdash | \vdash | | + | + | + | + | + | + | + | - | | | | | + | + | | + | + | + | + | | + | - |
| Sole | S SEJ L | × | | x | x | | | | × | | | x | | | × | | - | + | | + | + | F | | | | + | | | + | + | SE L | J | + | | | | | × | × | | | + | 3 | × | × | : | | | | | | | | | | | | | | - | + | - |
| | E | | Ť | | + | + | 1 | 1 | | | | | + | + | + | + | + | + | + | + | + | + | 1 | | \vdash | + | + | + | + | + | E | | + | + | + | 1 | + | | \vdash | | + | + | + | + | + | + | + | 1 | | | | | - | + | - | - | + | + | + | + | + | - |
| Northern Rockfish | A S SEJ | | | | | | x | | | x | | | | | | | | | | | | | | | | | | | | | A S SE | | | | | | | | | | | | | | | | | | | | | | | | | | | | | | + | - |
| | L | | | | | | | | | | | | | + | | \pm | | | | | | | | | | | | | | | L | | | | | | | | | | | | | | | | | | | | | | | | | | | | \pm | | \pm | - |

 Table D.3
 Summary of predator and prey associations for BSAI groundfish

| BSAI Groundfish | 1 | | | | | | | | | | | | Pr | eda | tor | to | | | | | | | | | | | | | | | Т | | | | | | | | | | | | | | Prev | / of | F | | | | | | | | | | | | | Γ |
|------------------------|------------|-----------|---------|-----------|---------|---------|-------------|-----------|-----------|----------|-----------------|-------------|--------------------|----------|------------------|-------------|----------------------------|--------------------|--------------------------------|--------------------|---------|----------------------------|---------------------|------------|-----------|----------------|-----------------|--------|--------------------------|-----------|-------------------------|-----------------------|-------------------------|---------|---------|--------|------------------|----------------|---------------|----------|---------------|----------------|---------------------|----------|--------------|-----------------------|------------------|-------------|----------------|---------------------------------|--------------|-------------|----------------------|----|----------|------------------|--------|---------------|---------------|---------------------|
| Species | Life Stage | Algae | Plants | onlankton | Diatoms | sponges | Eusphausiid | Hydroids | Amphipoda | Copepods | Starfish | Polychaetes | Philodae (gunnels) | Bivalves | Mollusks | Crustaceans | Ophiuroids (brittle stars) | Shrimps, mysidacae | Surimps, Panaeid Sand lance | Osmerid (eulachon) | Herring | Myctophid (lantern fishes) | Cottidae (sculpins) | Arrowtooth | Rockfish | Salmon | Pacific cod | ollock | nalibut Deepsea smelt | ife Steen | Life Stage Jolhofish | Jellyrisn Ctarfieb | chaetognaths (arrowworm | Crab | Herring | salmon | ollock | Pacific cod | ing cod | Sockfish | Flathead Sole | Yellowfin sole | Arrowtooth flounder | Hailbut | Salmon Shark | Pacific sleeper shark | orthern Fur Seal | Harbor Seal | Delle Berneise | Dalis Porpoise Belines whele | Killer Whale | Minke whale | Baird's beaked shale | | Eagles | Murres | Puffin | Cittiwake | Gull | errerstrial Mammais |
| Octopus | A | | | | | 0, | - | - | 4 | - | - 1 | - 10 | 1 | x | × | _ | | x | | _ | - | 2 | x | 4 | x | | x | | × | A | | | 10 | 10 | - | 0, | ¥ | x . | - I | x | | | | × | 0, | | | _ | x | | | 12 | | 0, | - | 2 | - | - | - | ۲ |
| octopus | s | ⊢ | + | + | + | + | | \vdash | \vdash | | + | + | + | <u>^</u> | ^ | ~ | ^ | ^ | - | <u>`</u> | + | + | <u>^</u> | - | ^ | + | ^ | - | - | S | | + | + | + | + | + | ^ | ~ | ^ | ^ | +^ | - | + | <u>^</u> | | - | ^ | ~ | - | + | + | + | + | + | + | \vdash | | - | - | - |
| | SEJ | ┢┼ | + | + | +- | + | | \vdash | \vdash | | + | + | + | + | $\left \right $ | | + | + | + | + | + | + | + | - | \vdash | + | + | + | + | SE | | + | + | + | + | + | $\left \right $ | -+ | + | + | + | + | + | + | | - | + | + | + | + | + | + | + | + | + | $\left \right $ | | + | - | - |
| | L | ⊢ | x | <u> </u> | + | + | | \vdash | \vdash | x | + | + | + | + | \square | | + | + | + | + | + | + | + | | + | + | + | + | + | L | | + | + | + | + | + | \square | - | + | + | + | + | + | \vdash | | - | + | + | + | + | + | + | + | + | \vdash | \vdash | | - | - | - |
| | E | | - | - | + | + | | \vdash | \vdash | ~ | + | + | + | + | | | + | + | + | + | + | + | + | | + | + | + | + | + | E | | + | + | + | + | + | | - | + | + | + | + | + | \vdash | | - | + | + | + | + | + | + | + | 1 | \vdash | \square | | - | + | - |
| Other Flatfish | Ā | | + | + | + | 1 | х | \vdash | x | + | + | x | + | + | x | х | + | + | + | + | + | 1 | + | | \vdash | \neg | + | | + | A | | + | | + | + | | H | х | + | + | | + | x | | \square | | + | + | + | | + | + | | 1 | 1 | \square | | - | + | ۲ |
| Complex | S | | + | + | + | 1 | x | | x | | _ | x | + | 1 | x | | + | + | + | + | + | 1 | 1 | 1 | | - | + | | + | S | | + | + | + | + | 1 | _ | x | + | + | + | + | x | | | | - | + | + | + | + | + | + | 1 | | | | | | - |
| o o nipion | SEJ | | + | + | + | 1 | | | | | | | + | + | | | + | + | + | + | + | + | + | | | - | + | | - | SE | | + | | + | + | + | | | + | + | + | + | - | \vdash | | | + | + | + | - | + | + | + | 1 | | | | | - | - |
| | L | x | - 1 | < T | - | | | | | | + | - | + | | | | + | + | | | + | + | | | | | | | | L | | | | + | | - | | | + | | | | | | | | - | - | + | | | + | + | | | | | | | _ |
| | E | | + | + | - | | | | | | + | - | + | | | | + | + | | + | + | + | | | | - | | | - | E | | | | + | + | 1 | | | + | | | + | + | \vdash | | | + | - | + | + | + | + | + | + | | | | | | - |
| Other Rockfish | Α | | | | | | х | | | | | | | | | | | x | | | | | x | | | | | | | A | | | | | | | | | | | | | | | | | | | | | | + | | | | Π | | | | _ |
| Complex | S | | | | | | | | | | + | | | | | | + | + | | | \top | + | | | | | | | | S | ; | | | | | + | | | + | | | | | | | | | | + | | | + | + | | | | | | | _ |
| | SEJ | | | | | | | | | | | | | | | | | | | | | | | | | | | | | SE | J | | | | | | | | | | | | | | | | | | | | | \top | | | | | | | | _ |
| | L | | | | | | | | | | | | | | | | | | | | | | | | | | | | | L | | | | | | | | | | | | | | | | | | | | | | \top | | | | | | | | |
| | E | | | | | | | | | | | | | | | | | | | | | | | | | | | | | E | | | | | | | | | | | | | | | | | | | | | | | | | | | | | | _ |
| Pacific Cod | Α | | |) | (| х | х | х | х | х | X | xD | < . | х | х | х | х | х |) | (X | X | х | х | х | х | х | x | X I | x | A | 1 | | | Τ | | | | | | | | | Τ | х | х | | х | 1 | x |) | < X | X | | | | | | | | |
| | S | | |) | (| х | х | х | х | х | х | xD | < x | х | х | х | х | х |) | (X | х | х | х | х | х | х | x | X D | x | S | | | | | | | | х | | | | | х | х | х | | х | 1 | x |) | (X | x | | | | | | | | |
| | SEJ | | |) | (| | х | | х | х | | x | < . | х | х | х | х | х |) | (| х | х | х | х | х | | X | X D | x | SE | J | | | | | | х | х | | | | | х | х | х | | х | 1 | x |) | (X | X | | | | | х | | | |
| | L | | | | | | | | | | | | | | | | | | | | | | | | | | | | | L | | | | | | | х | х | | | | | х | | | | | | | | | | | | | | | | | |
| | E | | | | | | | | | | | | | | | | | | | | | | | | | | | | | E | | | | | | | | | | | | | | | | | | | | | | | | | | | | | | |
| Pacifc Ocean | Α | | | | | | х | | | | | | | | | | | | | | | | | | | | | | | A | | | | | | | | | | | | | | х | | | | | | | | | | | | | | | | |
| Perch | S | | | | | | х | | | х | | | | | | | | | | | | | | | | | | | | S | | | | | | | | | | | | | | | | | | | | | | | | | | | | | | |
| | SEJ | \square | | | | | | | | | | | | | | | | | | | | | | | | | | | | SE | J | | | | | х | | | | | | | | | | | | | | | | | | | | | | | | |
| | L | \square |) | () | (| | | | | | | | | | | | | | | | | | | | | | | | | L | | | | | | | | | | | | | | | | | | | | | | | | | | | | | | _ |
| Rougheye/ | Α | | \perp | | \perp | | | \square | \square | | $ \rightarrow $ |) | (| | | | _ | x | | \perp | \perp | х | | | \square | | $ \downarrow$ | | \perp | A | | | | \perp | 1 | | | $ \rightarrow$ | \rightarrow | \perp | | | \perp | | | | | \perp | \perp | | \perp | \perp | \perp | 1 | | \square | | | | |
| Blackspotted | S | \square | \perp | | \perp | | | \square | | | $ \rightarrow $ | | \perp | 1 | | | \downarrow | | | \perp | \perp | \perp | 1 | | \square | | $ \rightarrow $ | | | S | | | | \perp | 1 | | | | \rightarrow | \perp | | | 1 | | | | | \perp | \perp | | | \perp | \perp | 1 | | \square | | | | |
| Rockfish | SEJ | \square | + | + | _ | - | | \square | \square | | + | + | + | - | \square | | + | + | + | + | + | + | - | | \square | $ \rightarrow$ | + | - | + | SE | | + | _ | + | 1 | - | | \rightarrow | \rightarrow | + | | - | 1 | - | \square | _ | $ \rightarrow$ | + | + | + | + | + | _ | 1 | <u> </u> | \square | | _ | _ | _ |
| | L | \vdash | + | + | +- | - | | | | | + | | - | + | \square | | + | | + | | - | + | | | \vdash | | - | _ | + | L | | + | _ | + | +- | - | \square | \rightarrow | + | + | - | + | + | - | \vdash | _ | \rightarrow | + | + | _ | + | + | +- | + | - | \square | | _ | - | _ |
| Sablefish | A | \vdash | + | + | _ | - | х | | х | | | x | _ | - | | х | | x | _ | _ | x | _ | | х | | | х | | + | A | | + | _ | + | 1 | | | \rightarrow | + | + | _ | - | 1 | | $ \mid$ | _ | \rightarrow | + | + | _ | _ | + | - | 1 | - | | | _ | _ | _ |
| | S | \vdash | + | + | + | + | | х | х | | | x | | + | \mid | х | _ | x | + | X | х | - | X | х | | | х | x | + | S | 2 | + | - | + | + | x | | + | + | + | + | + | + | x | \vdash | _ | \rightarrow | + | + | + | + | + | + | x | - | | | _ | _ | _ |
| | SEJ | \vdash | + | + | _ | + | х | | х | | + | x | < x | + | \mid | х | + | x | + | + | х | + | + | - | \vdash | х | + | _ | + | SE | | + | _ | + | + | - | | + | + | + | + | + | + | - | \vdash | _ | \rightarrow | + | + | - | + | + | + | + | - | | | \rightarrow | _ | _ |
| | L | \vdash | + |) | - | - | | | | х | + | + | + | + | \mid | | + | + | + | + | + | - | + | | \vdash | -+ | + | - | + | L | | + | - | + | + | - | | + | + | + | - | + | + | - | | _ | \rightarrow | + | + | - | + | + | + | - | - | | | - | \rightarrow | _ |
| at a to a second | | \vdash | + | + | +- | - | | \vdash | | | | | | - | | | | | | | | - | - | | | | | | | E | | + | - | + | +- | - | \vdash | + | + | + | - | + | + | - | | | | - | | - | - | + | +- | + | - | \vdash | | - | - | _ |
| Shark Complex | AS | \square | + | + | + | - | x | | | x | X | _ | < X | + | X | - | - | _ | XX | | _ | _ | | | | | | X | XX | A | | + | _ | + | + | - | | + | | + | - | + | + | - | X | × | × | - 1 | × | + | X | - | + | + | - | | | - | - | _ |
| | | \vdash | + | + | + | + | X | \vdash | | - | _ | X) | | | X | | | | XX | | | | | | | | | | x x | | | + | + | + | + | - | \vdash | | X | + | + | + | + | X | | | _ | - | × | + | X | | + | + | - | \vdash | | \rightarrow | \rightarrow | _ |
| | SEJ E | \vdash | + | + | + | - | х | \vdash | х | х | x | x | 4× | × | × | x | x | X | × | (X | X | × | X | × | × | × | X | x | x x | SE | | + | - | + | + | - | \vdash | - | x | + | + | + | + | x | x | х | x | x | × | - | × | - | + | - | - | | | \rightarrow | \rightarrow | _ |
| | E | | | | | - | - | | | | | | | 1 | | | | | | | | 1 | 1 | | | | | | | E | | | | | | | | | | | | | 1 | | | _ | | | | | | | | | | | | | | |

Table D.3 (cont) Summary of predator and prey associations for BSAI groundfish

| BSAI Groundfish | 1 | | | | | | | | | | | | | Pre | dat | or t | 0 | | | | | | | | | | | | | | | | | | | | | | | | | | | | Pr | rey | of | | | | | | | | | | | | |
|-----------------|------------|-------|--------|----------|-------------|---------|------------------------|----------|-----------|----------|----------|-------------|-------|--------------------|----------|----------|-------------|--|------------------|------------|--------------------|---------|----------------------------|---------------------|------------|----------|--------|-----|---------|---------------|------------|-----------|----------|-------------------------|------|---------|--------|------------------------|----------|----------|-----------|---------------|----------------|---------------------|--------------|-----------------------|-------------------|-------------|------------------|----------------|--------------|-----------------------------|----------------------|--------|--------|-----------|------------|-----------|----------------------|
| Species | Life Stage | Algae | Plants | Plankton | Zooplankton | Shondes | sponges Fusphausiid | Hvdroids | Amphipoda | Copenods | Starfish | Polychaetes | Squid | Philodae (gunnels) | Bivalves | Mollusks | Crustaceans | Opniuroids (brittle stars) Shrimne, mvsidacae | Shrimps, Panaeid | Sand lance | Osmerid (eulachon) | Herring | Myctophid (lantern fishes) | Cottidae (sculpins) | Arrowtooth | Rockfish | Salmon | | Halibut | Deepsea smelt | Life Stage | Jellyfish | Starfish | Chaetognaths (arrowworn | Crab | Herring | Salmon | Pollock Decific cod | Ling cod | Rockfish | Rock Sole | Flathead Sole | Yellowfin sole | Arrowtooth flounder | Salmon Shark | Pacific sleener shark | Northern Fur Seal | Harbor Seal | Steller sea lion | Dalls Porpoise | Beluga whale | Killer whale Minke whele | Baird's beaked shale | | Eagles | Murres | Puffin | KITTIWAKE | Terrerstrial Mammals |
| Shortraker | A | | | | | T | | | | T | | | x | 11 | | | | | | | 1 | | х | | | | | | | | Α | Ē | 1 | | | | | | | | | Í | | | | | | | Ì | | | | | T | 1 | | | | \square |
| Rockfish | S | | | | | \top | | | | \top | | | | | | | | | \top | | | | | | | | | | | | S | | | | | | | | | | | | | | | | | | | | | | | | | | | | + |
| | SEJ | I | | | | + | | | \top | \top | | | | | | | | | + | | | | | | | | \top | | | | SEJ | | + | | | | \top | | | | | | | | \top | | | | | | | | | \top | \top | | | + | + |
| | L | | | | | ╈ | | | | | | | | | | | | | \top | | | | | | | | | | | | L | | | | | | | | | | | | | | | | | | | | | | | | | | | | \square |
| Skate Complex | Α | Г | | | Т | Т | | | X | | X | Х | | | | | х |) | (| X | | х | | х | х | X | X I | х х | X | | Α | | | | | | | | | | | | | | Т | | | | | | | | Т | | | \square | | Т | |
| | S | | | | | | | | | | | | | | | | | | Τ | | | | | | | | | | | | S | | | | | | | | | | | | | | | | | | | | | | | | | | | | |
| | SEJ | I I | | | | | | | | | | | | | | | | | | | | | | | | | | | | | SEJ | | | | | | | | | | | | | | | | | | | | | | | | | | | | |
| | E | | | | | | | | | | | | | | | | | | | | | | | | | | | | | | Е | | | | | | | | | | | | | | | | | | | | | | | | | | | | |
| Walleye Pollock | Α | | | | х | Т | X | | | X | 1 | | х | | | | |) | (| X | х | х | х | | х | |) | х х | X | | Α | | | | | | |) | x | | | | | X D | x) | < | х | х | х | | | | | | | | | Т | \square |
| | S | | | | х | Τ | X | : | | X | : | | х | | | | |) | (| х | х | х | х | | х | |) | хх | X | | S | | | | | | | x) | x | | | | | X D | x | | x | х | х | | |) | < _ | | | х | x : | x | \square |
| | SEJ | J | | | х | | X | | | Х | | | | | | | | 2 | C | X | х | | | | | | | | | | SEJ | | | | | | | x) | x | | | | | X D | х | | X | х | х | | |) | < . | | | х | X : | х | |
| | L | | | | х | | X | | | X | | | | | | | | | | | | | | | | | | | | | L | | | | | | | x) | x | | | | | X D | х | | | | | | |) | < . | | | х | x : | х | |
| | E | | | | | | | | | | | | | | | | | | | | | | | | | | | | | | E | | | | | | | | | | | | | | | | | | | | | | | | | | | | |
| Yellowfin Sole | Α | | | | | | X | | Х | | | Х | | | х | | х | 2 | (| | | | | х | | | | X | | | Α | | | | | | | | | | | | | | | | | | | | | | | | | | | | |
| | S | | | | | | X | | х | 1 | | х | | | х | | х |) | (| | | | | х | | | | | | | S | | | | | | |) | x | | | | | 3 | х | | | | | | | | | | | | | | |
| | SEJ | I | | | х | | | | | | | | | | | | | | | | | | | | | | | | | | SEJ | | | | | | |) | x | | | | | 3 | х | | | | | | | | | | | | | | |
| | L | х | | х | | Τ | | | | | | | | | | | | | Ι | | | | | | | | T | | | | L | | | | | | | | | | | | | T | | T | | | | | | | T | | | | | | |
| | E | | | | | | | | | | | | | | | | | | | | | | | | | | | | | | E | | | | | | | | | | | | | | | | | | | | | | | | | | | | |

Table D.3 (cont) Summary of predator and prey associations for BSAI groundfish

D.1 Alaska plaice (Pleuronectes quadrituberculatus)

Formerly a constituent of the "other flatfish" management category, Alaska plaice were split-out and are now managed as a separate stock.

D.1.1 Life History and General Distribution

Alaska plaice inhabit continental shelf waters of the North Pacific ranging from the Gulf of Alaska to the Bering and Chukchi Seas and in Asian waters as far south as Peter the Great Bay (Pertseva-Ostroumova 1961; Quast and Hall 1972). Adults exhibit a benthic lifestyle and live year round on the shelf and move seasonally within its limits (Fadeev 1965). From over-winter grounds near the shelf margins, adults begin a migration onto the central and northern shelf of the eastern Bering Sea, primarily at depths of less than 100 m. Spawning usually occurs in March and April on hard sandy ground (Zhang 1987). The eggs and larvae are pelagic and transparent and have been found in ichthyoplankton sampling in late spring and early summer over a widespread area of the continental shelf (Waldron and Favorite 1977). Eggs and larvae were primarily collected from depths < 200 m, with the majority occurring over bottom depths ranging 50–100 m. Eggs were present throughout the water column, though densities of preflexion stage larvae were concentrated at depths 10–20 m. There was no evidence of vertical migration for pre-flexion stages (Duffy-Anderson et al. 2010).

Fecundity estimates (Fadeev 1965) indicate female fish produce an average of 56 thousand eggs at lengths of 280 to 300 mm and 313 thousand eggs at lengths of 480 to 500 mm. The age or size at metamorphosis is unknown. The estimated length of 50 percent maturity is 319 mm (Tenbrink and Wildebuer 2015). Natural mortality rate estimates range from 0.19 to 0.22 (Wilderbuer and Zhang 1999).

D.1.2 Relevant Trophic Information

Groundfish predators include Pacific halibut (Novikov 1964) yellowfin sole, beluga whales, and fur seals (Salveson 1976).

D.1.3 Habitat and Biological Associations

Larvae: Planktonic larvae for at least 2 to 3 months until metamorphosis occurs, usually inhabiting shallow areas.

<u>Settled Early Juveniles</u>: The covariates contributing the most to the final SDM EFH map for this life stage were geographic position, bottom temperature, and bottom current (Laman et al. 2022). Predicted abundance increased to the northeast in the survey area with increasing bottom temperature and northeasterly currents. The highest abundance of settled early juvenile Alaska plaice was predicted in Norton Sound and along the eastern margin of the EBS shelf survey area.

<u>Subadults</u>: The covariates contributing the most to the final SDM EFH map for this life stage were bottom depth, geographic position, bottom temperature, and sediment grain size (Laman et al. 2022) with higher abundance predicted along the inner shelf in cooler, shallower water over moderately fine sediment grain sizes.

<u>Adults</u>: Summertime feeding on sandy substrates of the eastern Bering Sea shelf. Wide-spread distribution mainly on the middle, northern portion of the shelf, feeding on polychaete, amphipods, and echiurids (Livingston and DeReynier 1996). Wintertime migration to deeper waters of the shelf margin to avoid extreme cold water temperatures. Feeding diminishes until spring after spawning. The covariates contributing the most to the final SDM EFH map for this life stage were geographic position, bottom depth, sediment grain size, and bottom temperature (Laman et al. 2022). Adult Alaska plaice abundance was predicted to be highest over the transition between the inner and middle shelf in the central EBS

where bottom depths were shallower (~100 m), bottom temperatures were 2.5–3.0°C, and sediment grain sizes were finer.

| Stage - EFH Level | Duration or Age | Diet/Prey | Season/ Time | Location | Water Column | Bottom Type | Oceano- graphic Features | Other |
|---|--------------------|--------------------------------------|--|--------------------|-----------------|-------------------|--------------------------------|-------|
| Eggs | | NA | spring and summer | ICS, MCS OCS | Ρ | | | |
| Larvae | 2–4 months? | U phyto/zoo plankton? | spring and summer | ICS, MCS | Ρ | | | |
| Settled Early Juvenile s/Subad ults | up to 7 years | polychaete amphipods echiurids | all year | ICS, MCS | D | S, SM, MS, M | | |
| Adults | 7+ years | polychaete amphipods echiurids | spawning March–May | ICS, MCS | D | S, SM,MS, M | | |
| | | | non-spawning and feeding June–February | ICS, MCS | | | ice edge | |

| Habitat and Biological Associations: Alas | ka plaice |
|---|-----------|
|---|-----------|

D.1.4 Literature

- Auster, P.J., Malatesta, R.J., Langton, R.W., L. Watling, P.C. Valentine, C.S. Donaldson, E.W. Langton, A.N. Shepard, and I.G. Babb. 1996. The impacts of mobile fishing gear on seafloor habitats in the Gulf of Maine (Northwest Atlantic): Implications for conservation of fish populations. Rev. in Fish. Sci. 4(2): 185-202.
- Bailey, K. Brown, E. S., Duffy-Anderson, J. 2003. Aspects of distribution, transport and recruitment of Alaska plaice (Pleurones quadrituberculatus) in the Gulf of Alaska and Eastern Bering Sea: comparison of larval and central populations. J. Sea.50 (2003) 87-95.
- Duffy-Anderson, J., Doyle, M, J., Meier, K.L., Stabeno, P.J., Wilderbuer, T.K. 2010. Early life ecology of Alaska plaice (Pleuronectes quadrituberculatus) in the eastern Bering Sea: Seasonality, distribution and dispersal. J. Sea Res., 64,1-2:3-14.
- Fadeev, N.W. 1965. Comparative outline of the biology of fishes in the southeastern part of the Bering Sea and condition of their resources. [In Russ.] Tr. Vses. Nauchno-issled. Inst.Morsk. Rybn. Khoz. Okeanogr. 58 (Izv.Tikhookean. Nauchno-issled Inst. Morsk. Rybn. Khoz. Okeanogr. 53):121-138. (Trans. By Isr. Prog. Sci. Transl., 1968), p 112-129. In P.A. Moiseev (Editor), Soviet Fisheries Investigations in the northeastern Pacific, Pt. IV. Avail. Natl. Tech. Inf. Serv., Springfield, Va. As TT 67-51206.
- Laman, E. A., J. L. Pirtle, J. Harris, M. C. Siple, C. N. Rooper, T. P. Hurst, and C. L. Conrath. 2022. Advancing model-based essential fish habitat descriptions for North Pacific species in the Bering Sea. U.S. Dep. Commer., NOAA Tech. Memo. NMFS-AFSC-459, 538 p. https://doi.org/10.25923/y5gc-nk42
- Livingston, P.A. and Y. DeReynier. 1996. Groundfish food habits and predation on commercially important prey species in the eastern Bering Sea from 1990 to 1992. AFSC processed Rep. 96-04, 51 p. Alaska Fish. Sci. Cent., Natl. Mar. Fish. Serv., NOAA, 7600 Sand Point Way NE., Seattle, WA 98115.
- Novikov, N.P. 1964. Basic elements of the biology of the Pacific Halibut (*Hippoglossus stenolepis* Schmidt) in the Bering Sea. Tr. Vses. Nauchno-issled. Inst. Morsk. Rybn. Khoz. Okeanogr. 49 (Izv. Tikhookean. Nauchnoisslled. Inst. Morsk. Rybn. Khoz. Okeanogr. 51):167-204. (Transl. In Soviet Fisheries Investigations in the Northeast Pacific, Part II, p.175-219, by Israel Program Sci. Transl., 1968, avail. Natl. Tech. Inf. Serv. Springfield, VA, as TT67-51204.)

- Pertseva-Ostroumova, T.A. 1961. The reproduction and development of far eastern flounders. (Transl. By Fish. Res. Bd. Can. 1967. Transl. Ser. 856, 1003 p.).
- Quast, J.C. and E.L. Hall. 1972. List of fishes of Alaska and adjacent waters with a guide to some of their literature. U.S. Dep. Commer. NOAA, Tech. Rep. NMFS SSRF-658, 48p.
- Salveson, S.J. 1976. Alaska plaice. In Demersal fish and shellfish resources of the eastern Bering Sea in the baseline year 1975 (eds. W.T. Pereyra, J.E. Reeves, and R.G. Bakkala). Processed Rep., 619 p. NWAFC, NMFS, NOAA, 2725 Montlake Blvd. E., Seattle, WA 98112.
- Tenbrink, T. T., and T. K. Wilderbuer. 2015. Updated maturity estimates for flatfishes (Pleuronectidae) in the eastern Bering Sea, with implications for fishery management. Mar. Coast. Fish. 7: 474–82. https://doi.org/10.1080/19425120.2015.1091411.
- Waldron, K.D. and F. Favorite. 1977. Ichthyoplankton of the eastern Bering Sea. In Environmental assessment of the Alaskan continental shelf, Annual reports of principal investigators for the year ending March 1977, Vol. IX. Receptors-Fish, littoral, benthos, p. 628-682. U.S. Dep. Comm., NOAA, and U.S. Dep. Int., Bur. Land. Manage.
- Wilderbuer, T.K. and C.I. Zhang. 1999. Evaluation of the population dynamics and yield characteristics of Alaska plaice (*Pleuronectes quadrituberculatus*) in the eastern Bering Sea Fisheries Research 41 (1999) 183-200.
- Wilderbuer, T.K., D.G. Nichol, and P.D. Spencer. 2010. Alaska Plaice. *In* Stock Assessment and Fishery Evaluation Report for Groundfish Resources of the Bering Sea/Aleutian Islands Regions. North Pacific Fishery Management Council, 605 W 4th Ave, Suite 306, Anchorage, Alaska 99501. Pp. 969-1020.
- Zhang, C.I. 1987. Biology and Population Dynamics of Alaska plaice, *Pleuronectes quadriterculatus*, in the Eastern Bering Sea. PhD. dissertation, University of Washington: p.1-225.

D.2 Arrowtooth flounder (Atheresthes stomias)

D.2.1 Life History and General Distribution

Arrowtooth flounder are distributed in North American waters from central California to the eastern Bering Sea on the continental shelf and upper slope.

Adults exhibit a benthic lifestyle and occupy separate winter and summer distributions on the eastern Bering Sea shelf. From over-winter grounds near the shelf margins and upper slope areas, adults begin a migration onto the middle and outer shelf in April or early May each year with the onset of warmer water temperatures. A protracted and variable spawning period may range from as early as September through March (Rickey 1994, Hosie 1976). Total fecundity may range from 250,000 to 2,340,000 oocytes (Zimmerman 1997). Larvae have been found from ichthyoplankton sampling over a widespread area of the eastern Bering Sea shelf in April and May (Waldron and Vinter 1978, Kendall and Dunn 1985). The age or size at metamorphosis is unknown. Juveniles are separate from the adult population, remaining in shallow areas until they reach the 100 to 150 mm range (Martin and Clausen 1995). The estimated age at 50 percent maturity is 7.6 years (480 mm) for females collected from the Bering Sea (Stark 2012). The natural mortality rate used in stock assessments differs by sex and is estimated at 0.2 for females and 0.35 for males (Turnock et al. 2009, Wilderbuer et al. 2010, Shotwell et al. 2020).

D.2.2 Relevant Trophic Information

Arrowtooth flounder are very important as a large, and abundant predator of other groundfish species.

D.2.3 Habitat and Biological Associations.

Larvae: Planktonic larvae for at least 2 to 3 months until metamorphosis occurs.

<u>Settled Early Juveniles</u>: Juveniles usually inhabit shallow areas until about 100 mm in length. In the EBS, the covariates contributing the most to the final SDM EFH map for this life stage were location, bottom depth, and bottom temperature (Laman et al. 2022). The highest abundances of this life stage were predicted over the central and southern portions of the outer shelf domain at bottom water temperatures

greater than 5°C and bottom depths less than 150 m. In the AI, the covariates contributing the most to the final SDM EFH map for this life stage were geographic position, bottom depth, tidal current maximum, and bottom currents (Harris et al. 2022). In general, predicted abundance was high in locations that were farther east, with shallow depths (<150 m) and with weak tides (Fig. 5). Predicted abundance was highest in shallow, sheltered inshore areas, particularly those near Unalaska Island (Fig. 5), though secondary pockets of high abundance were also predicted near Atka Island and Agattu Island.

<u>Subadults</u>: In the EBS, the covariates contributing the most to the final SDM EFH map for this life stage were geographic position, bottom temperature, and bottom depth (Laman et al. 2022). Their highest abundance was predicted over the central and southern portions of the outer and middle shelf domains at depths around 200 m and water temperatures above 5°C. In the AI, the covariates contributing the most to the final SDM EFH map for this life stage were geographic position and bottom depth (Harris et al. 2022). Like early juveniles, subadult ATF were associated with weak tidal forces and weak bottom currents. Based on the covariates, abundance should be highest in the eastern and central AI and at depths between 100 m and 300 m.

<u>Adults</u>: Widespread distribution mainly on the middle and outer portions of the continental shelf, feeding mainly on walleye pollock and other miscellaneous fish species when arrowtooth flounder attain lengths greater than 300 mm. Wintertime migration to deeper waters of the shelf margin and upper continental slope to avoid extreme cold water temperatures and for spawning. In the EBS, the covariates contributing the most to the final SDM EFH map for this life stage were geographic position, bottom temperature, and bottom depth (Laman et al. 2022). Adult abundance was highest in the southern EBS over the middle shelf and shelf break and along the shelf break in the north near the heads of Navarin and Pervenets Canyons at depths between 300 and 400 m at bottom water temperatures greater than 5°C. In the AI, the covariates contributing the most to the final SDM EFH map for this life stage were bottom depth, geographic position, current, and current variability (Harris et al. 2022). Adult ATF are predicted to be abundant in moderately deep waters, in the eastern AI, and at locations with weak bottom currents.

| Stage - EFH Level | Duration or Age | Diet/Prey | Season/ Time | Location | Water Column | Bottom Type | Oceano- graphic Features | Other |
|----------------------------|---|--|------------------------|-----------------------|-----------------|----------------|--------------------------------|-------|
| Eggs | | NA | winter, spring? | ICS, MCS, OCS | Ρ | | | |
| Larvae | 2–3 months? | U phyto/zoo plankton? | spring summer? | BAY, ICS, MCS, OCS | Р | | | |
| Settled Early Juveniles | to 2 yrs | euphausiids crustaceans amphipods pollock | | ICS, MCS | D | GMS | | |
| Subadults | males 2–4 yrs females 2– 5 yrs | euphausiids crustaceans amphipods pollock | - | ICS, MCS, OCS, USP | D | GMS | | |
| Adults | males 4+ yrs | pollock misc. fish | spawning Nov– March | MCS, OCS, USP | D | GMS | | |
| | females 5+ yrs | Gadidae sp. euphausiids | non-snawning | | | | | |

Habitat and Biological Associations: Arrowtooth flounder

D.2.4 Literature

- Auster, P.J., Malatesta, R.J., Langton, R.W., L. Watling, P.C. Valentine, C.S. Donaldson, E.W. Langton, A.N. Shepard, and I G. Babb. 1996. The impacts of mobile fishing gear on seafloor habitats in the Gulf of Maine (Northwest Atlantic): Implications for conservation of fish populations. Rev. in Fish. Sci. 4(2): 185-202.
- Harris, J., E. A. Laman, J. L. Pirtle, M. C. Siple, C. N. Rooper, T. P. Hurst, and C. L. Conrath. 2022. Advancing model-based essential fish habitat descriptions for North Pacific species in the Aleutian Islands. U.S. Dep. Commer., NOAA Tech. Memo. NMFS-AFSC-458, 406 p. https://doi.org/10.25923/ffnc-cg42
- Hart, J.L. 1973. Pacific fishes of Canada. Fish. Res. Board Can. Bull. 180, 740 p.
- Hosie, M.J. 1976. The arrowtooth flounder. Oregon Dep. Fish. Wildl. Info. Rep. 76-3, 4 p.
- Kendall, A.W. Jr. and J.R. Dunn. 1985. Ichthyoplankton of the continental shelf near Kodiak Island, Alaska. NOAA Tech. Rep. NMFS 20, U. S. Dep. Commer, NOAA, Natl. Mar. Fish. Serv.
- Laman, E. A., J. L. Pirtle, J. Harris, M. C. Siple, C. N. Rooper, T. P. Hurst, and C. L. Conrath. 2022. Advancing model-based essential fish habitat descriptions for North Pacific species in the Bering Sea. U.S. Dep. Commer., NOAA Tech. Memo. NMFS-AFSC-459, 538 p. https://doi.org/10.25923/y5gc-nk42
- Livingston, P.A. and Y. DeReynier. 1996. Groundfish food habits and predation on commercially important prey species in the eastern Bering Sea from 1990 to 1992. AFSC processed Rep. 96-04, 51 p. Alaska Fish. Sci. Cent., Natl. Mar. Fish. Serv., NOAA, 7600 Sand Point Way NE., Seattle, WA 98115.
- Martin, M.H. and D.M. Clausen. 1995. Data report: 1993 Gulf of Alaska Bottom Trawl Survey. U.S. Dept. Commer., NOAA, Natl. Mar. Fish. Serv., NOAA Tech. Mem. NMFS-AFSC-59, 217 p.
- Rickey, M.H. 1994. Maturity, spawning, and seasonal movement of arrowtooth flounder, *Atheresthes stomias*, off Washington. Fish. Bull. 93:127-138 (1995).
- Shotwell, S.K., I. Spies, L. Brit, M. Bryan, D.H. Hanselman, D.G. Nichol, J. Hoff, W. Palsson, T.K. Wilderbuer, and S. Zador. 2020. Assessment of the arrowtooth flounder stock in the Bering Sea and Aleutian Islands. In Stock assessment and fishery evaluation report for the groundfish resources of the Bering Sea and Aleutian Islands. North Pacific Fishery Mngt. Council, 605 W 4th Ave, Suite 306 Anchorage, AK 99501. 88 p. Available online: <u>https://archive.fisheries.noaa.gov/afsc/refm/stocks/plan_team/2020/BSAIatf.pdf</u>
- Stark, J. 2011. Female maturity, reproductive potential, relative distribution, and growth compared between arrowtooth flounder (*Atheresthes stomias*) and Kamchatka flounder (*A. evermanni*) indicating concerns for management. J. Appl. Ichthyol. 1-5.
- Turnock, B.J., T.K. Wilderbuer and E.S. Brown 2009. Arrowtooth flounder. In Appendix B Stock Assessment and Fishery Evaluation Report for the groundfish resources of the Gulf of Alaska. North Pacific Fishery Management Council, 605 W. 4th Ave., Suite 306, Anchorage, AK 99501.
- Waldron, K.D. and B.M. Vinter 1978. Ichthyoplankton of the eastern Bering Sea. U. S. Dep. Commer., Natl. Oceanic Atmos. Admin., Natl. Mar. Fish. Serv. Seattle, WA, Processed rep., 88 p.
- Wilderbuer, T.K., D. Nichol, and K. Aydin. 2010. Arrowtooth flounder. In Stock Assessment and Fishery Evaluation Report for Groundfish Resources of the Bering Sea/Aleutian Islands Regions. North Pacific Fishery Management Council, 605 W 4th Ave, Suite 306, Anchorage, Alaska 99501. Pp. 697-762.
- Zimmermann, Mark. 1997. Maturity and fecundity of arrowtooth flounder, *Atheresthes stomias*, from the Gulf of Alaska. Fish Bull. 95:598-611.

D.3 Atka mackerel (Pleurogrammus monopterygius)

D.3.1 Life History and General Distribution

Atka mackerel are distributed along the continental shelf across the North Pacific Ocean and Bering Sea from Asia to North America. On the Asian side they extend from the Kuril Islands to Provideniya Bay; moving eastward, they are distributed throughout the Komandorskiye and Aleutian Islands, north along the eastern Bering Sea shelf, and through the Gulf of Alaska to southeast Alaska. They are most abundant along the Aleutian Islands.

Adult Atka mackerel occur in large localized aggregations usually at depths less than 200 m and generally over rough, rocky, and uneven bottom near areas where tidal currents are swift. Associations with corals and sponges have been observed for Aleutian Islands Atka mackerel. Adults are semi-demersal, displaying strong diel behavior with vertical movements away from the bottom occurring almost exclusively during the daylight hours, presumably for feeding, and little to no movement at night (when they are closely associated with the bottom). Atka mackerel are a substrate-spawning fish with male parental care. Single or multiple clumps of adhesive eggs are laid on rocky substrates in individual male territories within nesting colonies where males brood eggs for a protracted period. Nesting colonies are widespread across the continental shelf of the Aleutian Islands and western Gulf of Alaska down to bottom depths of 144 m. Possible factors limiting the upper and lower depth limit of Atka mackerel nesting habitat include insufficient light penetration and the deleterious effects of unsuitable water temperatures, wave surge, or high densities of kelp and green sea urchins. The spawning phase begins in late July, peaks in early September, and ends in mid-October. After spawning ends, territorial males with nests continue to brood egg masses until hatching. Eggs develop and hatch in 40 to 45 days, releasing planktonic larvae which have been found up to 800 km from shore. Little is known of the distribution of young Atka mackerel prior to their appearance in trawl surveys and the fishery at about age 2 to 3 years. Atka mackerel exhibit intermediate life history traits. R-traits include young age at maturity (approximately 50 percent are mature at age 3.6), fast growth rates, high natural mortality (mortality equals 0.3) and young average and maximum ages (about 5 and 15 years, respectively). K-selected traits include low fecundity (only about 30,000 eggs/female/year, large egg diameters (1 to 2 mm) and male nest-guarding behavior).

Average length at 50% maturity in the Aleutian Islands is 344 mm (McDermott and Lowe 1997).

D.3.2 Relevant Trophic Information

Atka mackerel are consumed by a variety of piscivores, including groundfish (e.g., Pacific cod, Pacific halibut, and arrowtooth flounder), marine mammals (e.g., northern fur seals and Steller sea lions), and seabirds (e.g., thick-billed murres, tufted puffins, and short-tailed shearwaters). Adult Atka mackerel consume a variety of prey, but principally calanoid copepods and euphausiids. Predation on Atka mackerel eggs by cottids and other hexagrammids is prevalent during the spawning season as is cannibalism by other Atka mackerel.

D.3.3 Habitat and Biological Associations

Eggs: Adhesive eggs are deposited in nests built and guarded by males on rocky substrates or on kelp in shallow water.

Larvae: Planktonic larvae have been found up to 800 km from shore, usually in upper water column (neuston), but little is known of the distribution of Atka mackerel until they are about 2 years old and appear in fishery and surveys.

<u>Subadults</u>: The covariates contributing the most to the final SDM EFH map for this life stage in the AI were Geographic position and bottom depth (Harris et al. 2022), though tidal maximum and current variability also contributed. In general, high abundance was predicted in farther west longitudes, shallow depths, and moderate tidal currents.

<u>Adults</u>: Adults occur in localized aggregations usually at depths less than 200 m and generally over rough, rocky and uneven bottom near areas where tidal currents are swift. Associations with corals and sponges have been observed for Aleutian Islands Atka mackerel. Adults are semi-demersal/pelagic during much of the year, but the males become demersal during spawning; females move between nesting and offshore feeding areas. In the EBS, the covariates contributing the most to the final SDM EFH map for this life stage were geographic position, bottom depth, local slope, and bottom temperature (Laman et al. 2022). Adult Atka mackerel were predicted along the shelf break and over the southern EBS at depths around 250 m with relatively shallow slopes at bottom temperatures around 5°C. In the AI, the covariates

contributing the most to the final SDM EFH map for this life stage were bottom depth and geographic position (Harris et al. 2022). Bottom current, current variability, and tidal maximum also accounted for a substantial faction of the deviance explained. Adult Atka mackerel are predicted to be abundant at shallow depths, favoring farther west areas in the AI.

| Stage - EFH Level | Duration or Age | Diet/Prey | Season/ Time | Location | Water Column | Bottom Type | Oceano- graphic Features | Other |
|-------------------------|-------------------|--|-------------------------------|-------------------------|--------------------------------|----------------|--------------------------------|---|
| Eggs | 40–45 days | NA | summer | IP, ICS, MCS | D | G, R, K, CB | U | develop 3– 15 °C optimum 3.9–10.5 °C |
| Larvae | up to 6 mos | U copepods? | fall-winter | U | U, N? | U | U | 2–12 °C optimum 5– 7 °C |
| Subadults | ½–2 yrs of age | U copepods & euphausiids ? | all year | U | N | U | U | 3–5 °C |
| Adults | 3+ yrs of age | copepods euphausiids meso- pelagic fish (myctophids) | spawning (June–Oct) | ICS and MCS, IP | D (males) SD females | G, R, CB, K | F, E | 3–5 °C all stages >17 ppt only |
| | | | non- spawning (Nov–May) | MCS and OCS, IP | SD/D all sexes | | | |
| | | | tidal/diurnal, year-round? | ICS, MCS, OCS, IP | D when currents high/day | | | |
| | | | | | SD slack tides/night | | | |

Habitat and Biological Associations: Atka mackerel

D.3.4 Literature

- Aydin, KGaichas, I. Ortiz, D. Kinzey, and N. Friday. 2007. A comparison of the Bering Sea, Gulf of Alaska, and Aleutian Islands large marine ecosystems through food web modeling. U.S. Dep. Commer., NOAA Tech. Memo. NMFS-AFSC-178, 298 p.
- Boldt, J.L. (Ed). 2005. Ecosystem indicators for the North Pacific and their implications for stock assessment: Proceedings of first annual meeting of NOAA's Ecological Indicators research program. AFSC Processed Rep.2005-04, Alaska Fish. Sci. Cent., Natl. Mar. Fish. Serv., NOAA, 7600 Sand Point Way N.E., Seattle, WA 98115.
- Canino, M.F, I.B. Spies, J.L. Guthridge, and M. M. Hollowed. 2010. Genetic assessment of the mating system and patterns of egg cannibalism in Atka mackerel. Marine and Coastal Fisheries, 2(1), pp. 388-398.
- Cooper, D. W.,F. McDermott and J. N. Ianelli. 2010. Spatial and temporal variability in Atka mackerel female maturity at length and age. Marine and Coastal Fisheries, 2:329-338. http://www.tandfonline.com/doi/abs/10.1577/C09-45.1
- Cooper, D., and S. McDermott. 2008. Variation in Atka mackerel, *Pleurogrammus monopterygius*, spatial and temporal distribution by maturity stage. Pages 11-42 in S. F. McDermott, M. Canino, N. Hillgruber, D. W. Cooper, I. Spies, J. Guthridge, J. N. Ianelli, P. Woods. 2008. Atka mackerel *Pleurogrammus monopterygius* reproductive ecology in Alaska. North Pacific Research Board Final report, 163p.

- Dragoo, D.E., G.V. Byrd, and D.B. Irons. 2001. Breeding status, population trends, and diets of seabirds in Alaska, 2000. U.S. Fish and Wildl. Serv. Report AMNWR 01/07.
- Francis, R.C., and S.R. Hare. 1994. Decadal scale regime shifts in the large marine ecosystems of the northeast Pacific: A case for historical science. Fish. Oceanogr. 3(1):279-291.
- Fritz, L.W. 1993. Trawl locations of walleye pollock and Atka mackerel fisheries in the Bering Sea, Aleutian Islands, and Gulf of Alaska from 1977-1992. AFSC Processed Report 93-08, NMFS, 7600 Sand Point Way, NE, Seattle, WA 98115. 162 pp.
- Fritz, L.W. and S.A. Lowe. 1998. Seasonal distributions of Atka mackerel (*Pleurogrammus monopterygius*) in commercially-fished areas of the Aleutian Islands and Gulf of Alaska. NOAA Tech. Memo. NMFS-AFSC-92. 29p.
- Gorbunova, N.N. 1962. Razmnozhenie I razvite ryb semeistva terpugovykh (Hexagrammidae) Spawning and development of greenlings (family Hexagrammidae). Tr. Inst. Okeanol., Akad. Nauk SSSR 59:118-182. In Russian. (Trans. by Isr. Program Sci. Trans., 1970, p. 121-185 in T.S. Rass (editor), Greenlings: taxonomy, biology, interoceanic transplantation; available from the U.S. Dep. Commerce, Natl. Tech. Inf. Serv., Springfield, VA., as TT 69-55097).
- Guthridge, J. L. and N. Hillgruber. 2008. Embryonic development of Atka mackerel (*Pleurogrammus monopterygius*) and the effect of temperature. Pages 43-65 in S. F. McDermott, M. Canino, N. Hillgruber, D. W. Cooper, I. Spies, J. Guthridge, J. N. Ianelli, P. Woods. 2008. Atka mackerel *Pleurogrammus monopterygius* reproductive ecology in Alaska. North Pacific Research Board Final report, 163p.
- Hare, S.R., and N.J. Mantua. 2000. Empirical evidence for North Pacific regime shifts in 1977 and 1989. Prog. Oceanogr. 47:103-145.
- Harris, J., E. A. Laman, J. L. Pirtle, M. C. Siple, C. N. Rooper, T. P. Hurst, and C. L. Conrath. 2022. Advancing model-based essential fish habitat descriptions for North Pacific species in the Aleutian Islands. U.S. Dep. Commer., NOAA Tech. Memo. NMFS-AFSC-458, 406 p. https://doi.org/10.25923/ffnc-cg42
- Hollowed, A.B., S.R. Hare, and W.S. Wooster. 2001. Pacific Basin climate variability and patterns of Northeast Pacific marine fish production. Prog. Oceanogr. 49:257-282.
- Hunt, G.L. Jr., H. Kato, and S.M. McKinnell [eds.] 2000. Predation by marine birds and mammals in the subarctic north Pacific Ocean. North Pacific Marine Science Organization (PICES) Scientific Report #25. 165 p.
- Kajimura, H. 1984. Opportunistic feeding of the northern fur seal *Callorhinus ursinus*, in the eastern north Pacific Ocean and eastern Bering Sea. NOAA Tech. Rept. NMFS SSRF-779. USDOC, NOAA, NMFS, 49 pp.
- Kendall, A.W., Jr., J.R. Dunn, and R.J. Wolotira, Jr. 1980. Zooplankton, including ichthyoplankton and decapod larvae, of the Kodiak shelf. NWAFC Processed Rept. 80-8, AFSC-NMFS, 7600 Sand Point Way, NE, Seattle, WA 98115. 393 p.
- Laman, E.A., C.N. Rooper, K. Turner, S. Rooney, D.W. Cooper, and M. Zimmerman. 2017. Using species distribution models to describe essential fish habitat in Alaska. Can. J. Fish. Aquat. Sci. Published on the web 29 September 2017, <u>https://doi.org/10.1139/cjfas-2017-0181</u>
- Laman, E. A., J. L. Pirtle, J. Harris, M. C. Siple, C. N. Rooper, T. P. Hurst, and C. L. Conrath. 2022. Advancing model-based essential fish habitat descriptions for North Pacific species in the Bering Sea. U.S. Dep. Commer., NOAA Tech. Memo. NMFS-AFSC-459, 538 p. <u>https://doi.org/10.25923/y5gc-nk42</u>
- Lauth, R. R., J. Guthridge, D. Nichol, S. W. Mcentire, and N. Hillgruber. 2007a. Timing and duration of mating and brooding periods of Atka mackerel (*Pleurogrammus monopterygius*) in the North Pacific Ocean. Fish. Bull., U.S. 105:560-570. <u>http://fishbull.noaa.gov/1054/lauth.pdf</u>
- Lauth, R. R., S. W. Mcentire, and H. H. Zenger, Jr. 2007b. Geographic distribution, depth range, and description of Atka mackerel *Pleurogrammus monopterygius* nesting habitat in Alaska. Alaska Fish. Res. Bull. 12:165-186. <u>http://www.adfg.state.ak.us/pubs/afrb/vol12_n2/lautv12n2.pdf</u>
- Lee, J.U. 1985. Studies on the fishery biology of the Atka mackerel *Pleurogrammus monopterygius* (Pallas) in the north Pacific Ocean. Bull. Fish. Res. Dev. Agency, 34, pp.65-125.
- Levada, T.P. 1979. Comparative morphological study of Atka mackerel. Pac. Sci. Res. Inst. Fish. Oceanogr. (TINRO), Vladivostok, U.S.S.R., Unpublished manuscript.
- Lowe, S., J. Ianelli, M. Wilkins, K. Aydin, R. Lauth, and I. Spies. 2007. Appendix B *In* Stock assessment of Aleutian Islands Atka mackerel. *In* Stock Assessment and Evaluation Report for the Groundfish Resources

of the Bering Sea/Aleutian Islands Regions. North Pacific Fisheries Management Council, P.O. Box 103136, Anchorage, Alaska, 99510. <u>http://www.afsc.noaa.gov/refm/docs/2007/BSAIatka.pdf</u>

- Malecha, P.W., R.P. Stone, and J. Heifetz. 2005. Living substrate in Alaska: Distribution, abundance, and species associations. Pages 289-299 *in* P.W. Barnes and J.P. Thomas, editors. Benthic habitats and the effects of fishing. American Fisheries Society, Symposium 41, Bethesda, Maryland.
- Materese, A.C., D. M. Blood, S. J. Piquelle, and J. L. Benson. 2003. Atlas of abundance and distribution patterns of ichthyoplankton from the Northeast Pacific Ocean and Bering Sea ecosystems based on research conducted by the Alaska Fisheries Science Center (1972-1996). U.S. Dep. Commer., NOAA Professional Paper, NMFS-1, 281 p.
- Matta, E.M, K.M. Rand, M. B. Arrington, B. A. Black, 2020, Competition-driven growth of Atka mackerel in the Aleutian Islands ecosystem revealed by an otolith biochronology. Estuarine, Coastal and Shelf Science 240 (2020). <u>https://doi.org/10.1016/j.ecss.2020.106775</u>
- McDermott, S.F. 2003. Improving abundance estimation of a patchily distributed fish, Atka mackerel (*Pleurogrammus monopterygius*). Dissertation, University of Washington, 150 p.
- McDermott, S.F. and S.A. Lowe. 1997. The reproductive cycle and sexual maturity of Atka mackerel (*Pleurogrammus monopterygius*) in Alaskan waters. Fishery Bulletin 95: 321-333.
- McDermott, S.F., K.E. Pearson and D.R. Gunderson. 2007. Annual fecundity, batch fecundity, and oocyte atresia of Atka mackerel (Pleurogrammus monopterygius) in Alaskan waters. Fish Bull. 105:19-29.
- McDermott, K. Rand, M. Levine, J.Ianelli, and E.Logerwell. 2014. Small-scale Atka mackerel population abundance and movement in the central Aleutian Islands, an area of continuing Steller sea lion decline. North Pacific Research Board Final Report:109.
- Mel'nikov, I.V. and A. YA. Efimkin. 2003. the young of the northern Atka mackerel *Pleurogrammus monopterygius* in the epipelagic zone over deep-sea areas of the northern Pacific Ocean. J. Ichthyol. 43: 424-437.
- Merrick, R.L., M.K. Chumbley, and G.V. Byrd. 1997. Diet diversity of Steller sea lions (*Eumetopias jubatus*) and their population decline in Alaska: a potential relationship. Can. J. Fish. Aquat. Sci. 54:1342-1348.
- Mordy, C. W., P. J. Stabeno, C. Ladd, S. Zeeman, D. P. Wisegarver, S. A. Salo, and G. L. Hunt. 2005. Nutrients and primary production along the eastern Aleutian Island Archipelago. Fisheries Oceanography 14:55-76.
- Nichol D.G., Somerton D.A. 2002. Diurnal vertical migration of the Atka mackerel *Pleurogrammus monopterygius* as shown by archival tags. Mar Ecol Prog Ser 239: 193-207.
- Okkonen, S. R. 1996. The influence of an Alaskan Stream eddy on flow through Amchitka Pass. Journal of Geophysical Research-Oceans 101:8839-8851.
- NMFS. 1995. Status review of the Unites States Steller sea lion (*Eumetopias jubatus*) population. National Marine Mammal Laboratory, Alaska Fishery Science Center, National Marine Fisheries Service, 7600 Sand Point Way, NE, Seattle, WA 98115.
- Ortiz, I. 2007. Ecosystem Dynamics of the Aleutian Islands. Ph.D. Thesis. University of Washington, Seattle.
- Rand, K. M., D. A. Beauchamp, and S. A. Lowe. 2010. Longitudinal growth differences and the influence of diet quality on Atka mackerel of the Aleutian Islands, Alaska: using a bioenergetics model to explore underlying mechanisms. Marine and Coastal Fisheries 2:362-374.
- Rutenberg, E.P. 1962. Survey of the fishes family Hexagrammidae. Trudy Instituta Okeanologii Akademiya Nauk SSSR 59:3-100. In Russian. (Translated by the Israel Program for Scientific Translations, 1970. Pages 1-103 in T.S. Rass (editor), Greenlings: taxonomy, biology, interoceanic transplantation; available from the U.S. Department of Commerce, National Technical Information Services, Springfield, Virginia, as TT 69-55097).
- Sinclair, E.H., D.S. Johnson, T.K. Zeppelin, and T.S. Gelatt. 2013. Decadal variation in the diet of western stock Steller sea lions (*Eumetopias jubatus*). U.S. Dep. Commer., NOAA Tech. Memo., NMFS-AFSC-248, 67 p.
- Sinclair E.H. and T.K. Zeppelin. 2002. Seasonal and spatial differences in diet in the western stock of Steller sea lions (*Eumetopias jubatus*). Journal of Mammalogy 83(4).
- Springer, A.M., J.F. Piatt, V.P. Shuntov, G.B. Van Vliet, V.L. Vladimirov, A.E. Kuzin, A.S. Perlov. 1999. Prog. in Oceanogr. 43(1999)443-487.

- Stone, R.P. 2006. Coral habitat in the Aleutian Islands of Alaska: depth distribution, fine-scale species associations, and fisheries interactions. Coral Reefs 25:229-238.Waldron, K.D. 1978. Ichthyoplankton of the eastern Bering Sea, 11 February-16 March 1978. REFM Report, AFSC, NMFS, 7600 Sand Point Way, NE, Seattle, WA 98115. 33 p.
- Yang, M-S. 1996. Diets of the important groundfishes in the Aleutian Islands in summer 1991. NOAA Technical Memorandum, NMFS-AFSC-60, U.S. Department of Commerce, NOAA. p. 105.
- Yang, M-S. 1999. The trophic role of Atka mackerel, *Pleurogrammus monopterygius*, in the Aleutian Islands area. Fishery Bulletin 97(4):1047-1057.
- Yang, M-S. 2003. Food habits of the important groundfishes in the Aleutian Islands in 1994 and 1997. AFSC Processed Rep.2003-07, Alaska Fish. Sci. Cent., Natl. Mar. Fish. Serv., NOAA, 7600 Sand Point Way N.E., Seattle, WA 98115. p. 233.
- Yang, M-S., K. Dodd, R. Hibpshman, and A. Whitehouse. 2006. Food habits of groundfishes in the Gulf of Alaska in 1999 and 2001. U.S. Dep. Commer., NOAA Tech. Memo. NMFS-AFSC-164, 199 p.
- Yang, M-S., and M.W. Nelson. 2000. Food habits of the commercially important groundfishes in the Gulf of Alaska in 1990, 1993, and 1996. NOAA Technical Memorandum, NMFS-AFSC-112, U.S. Department of Commerce, NOAA. p. 174.
- Zolotov, O.G. 1993. Notes on the reproductive biology of *Pleurogrammus monopterygius* in Kamchatkan waters. J. of Ichthy. 33(4), pp. 25-37.

D.4 Flathead sole/Bering flounder complex

Species Complex Summary

In the Bering Sea, the management category "flathead sole" is represented as a two-species complex consisting of true flathead sole (*Hippoglossoides elassodon*) and its close congener, Bering flounder (*H. robustus*), which is morphologically similar (McGilliard 2017). EBS trawl survey estimates of flathead sole and Bering flounder biomass indicate the latter comprises less than 3 percent of the combined biomass of these two species. Subadults of both species are found over most of the EBS shelf with exceptions around Nunivak Island, Norton Sound, and off the EBS shelf break. Distribution and abundance of both species is predicted to be highest in the southern EBS with elevated abundance along the U.S.-Russia Convention Line in the north.

Literature

McGilliard, C. R. 2017. Assessment of the Flathead Sole-Bering Flounder Stock in the Bering Sea and Aleutian Islands. In: Stock Assessment and Fishery Evaluation Report for the Groundfish Resources of the Bering Sea and Aleutian Islands. North Pacific Fishery Management Council, 1007 West Third, Suite 400, Anchorage, AK 99501-2252.

D.4.1 Bering flounder (Hippoglossoides robustus)

D.4.1.1 Life History and General Distribution

Bering flounder range from the EBS into the Chukchi and western Bering Seas at depths ranging form 18-425 m (Mecklenburg et al. 2002). An affinity for colder water temperatures has been attributed to Bering flounder when compared with flathead sole (Stark 2011).

D.4.1.2 Relevant Trophic Information

There is insufficient information on Bering flounder predator or prey relationships.

D.4.1.3 Habitat and Biological Associations

<u>Subadults</u>: The highest abundance of subadult Bering flounder can be found over the middle shelf at the U.S.-Russian Convention Line at depths around 150 m, water temperatures around 0°C, and over relatively flat bottom. Fewer subadult Bering flound are found in the southern EBS, and they are more common over the inner, middle, and outer shelf domains to the north. The covariates contributing the most to the final SDM EFH map for this life stage were Geographic position, bottom temperature, bottom depth, and tidal maximum (Laman et al. 2022). Their highest abundance was predicted over the middle shelf at the U.S.-Russia Convention line at depths around 150 m, water temperatures around 0°C, and over relatively flat bottom.

<u>Adults</u>: Similar to subadults, adult Bering flounder abundance may be highest on the middle shelf near the U.S.-Russia Convention Line at depths around 150 m and bottom water temperatures around 0°C, with fewer adults in the souther EBS and more over the inner, middle, and outer shelf domains to the north. The covariates contributing the most to the final SDM EFH map for this life stage were geographic position, bottom temperature, and bottom depth (Laman et al. 2022). Predicted abundance was highest on the middle shelf near the U.S.-Russia Convention Line at depths around 150 m and bottom water temperatures around 0°C.

D.4.1.4 Literature

- Laman, E. A., J. L. Pirtle, J. Harris, M. C. Siple, C. N. Rooper, T. P. Hurst, and C. L. Conrath. 2022. Advancing model-based essential fish habitat descriptions for North Pacific species in the Bering Sea. U.S. Dep. Commer., NOAA Tech. Memo. NMFS-AFSC-459, 538 p. <u>https://doi.org/10.25923/y5gc-nk42</u>
- Mecklenburg, C.W., T.A. Mecklenburg, and L.K. Thorsteinson. 2002. Fishes of Alaska. Bethesda, MD: American Fisheries Society.
- Stark, J. W. 2011. Contrasting the maturation, growth, spatial distribution and vulnerability to environmental warming of *Hippoglossoides robustus* (Bering flounder) with *H. elassodon* (Flathead sole) in the eastern Bering Sea. Mar. Biol. Res. 7 (8): 778–85.

D.4.2 Flathead sole (Hippoglossoides elassodon)

D.4.2.1 Life History and General Distribution

Flathead sole are distributed from northern California, off Point Reyes, northward along the west coast of North America, and throughout the Gulf of Alaska and the Bering Sea, the Kuril Islands and possibly the Okhotsk Sea (Hart 1973).

Adults exhibit a benthic lifestyle and occupy separate winter spawning and summertime feeding distributions on the eastern Bering Sea shelf and in the Gulf of Alaska. From over-winter grounds near the shelf margins, adults begin a migration onto the mid- and outer continental shelf in April or May each year for feeding. The spawning period may start as early as January but is known to occur in March and April, primarily in deeper waters near the margins of the continental shelf. Eggs are large (2.75 to 3.75 mm) and females have egg counts ranging from about 72,000 (200 mm fish) to almost 600,000 (380 mm fish). Eggs hatch in 9 to 20 days depending on incubation temperatures within the range of 2.4 to 9.8°C (Forrester and Alderdice 1967) and have been found in ichthyoplankton sampling on the southern portion of the Bering Sea shelf in April and May (Waldron 1981). Larvae absorb the yolk sac in 6 to 17 days but the extent of their distribution is unknown. Size at metamorphosis is 18 to 35 mm (Matarese et al. 2003). Juveniles less than age 2 have not been found with the adult population, remaining in shallow areas. Age at 50 percent maturity is 9.7 years (Stark 2004). The natural mortality rate used in recent stock assessments is 0.2 for both sexes (Monnahan and Haehn 2020).

D.4.2.2 Relevant Trophic Information

Groundfish predators include Pacific cod, Pacific halibut, arrowtooth flounder, and cannibalism by large flathead sole, mostly on fish less than 200 mm standard length (Livingston and DeReynier 1996).

D.4.2.3 Habitat and Biological Associations

Larvae: Planktonic larvae for an unknown time period until metamorphosis occurs, usually inhabiting shallow areas.

<u>Settled Early Juveniles</u>: In the EBS, the covariates contributing the most to the final SDM EFH map for this life stage were geographic position, bottom depth, bottom temperature, and sediment grain size (Laman et al. 2022) which was highest to the south and west over the outer shelf domain in waters shallower than 200 m with warmer bottom temperatures over increasingly coarse sediment grain sizes. In the AI, the covariates contributing the most to the final SDM EFH map for this life stage were geographic position, bottom depth, BPI, and tidal maximum (Harris et al. 2022). In general, the ensemble predicts high abundance in the far east and far west of the AI in areas of moderate to shallow depth, weak tidal currents, and a low BPI.

<u>Subadults</u>: In the EBS, the covariates contributing the most to the final SDM EFH map for this life stage were geographic position, bottom depth, sediment grain size, and bottom temperature (Laman et al. 2022). Predictions of numerical abundance increased to the south and west in the study area at depths around 300 m over increasing sediment grain sizes and bottom temperatures. In the AI, the covariates contributing the most to the final SDM EFH map for this life stage were geographic position, bottom depth, tidal maximum, current speed, and current variability (Harris et al. 2022). In general, the ensemble model predicted high abundance in patches around the major islands, and in areas with depths between 100 and 200 m, weak tidal currents, and currents that run in north or south directions.

<u>Adults</u>: Winter spawning and summer feeding on sand and mud substrates of the continental shelf. Widespread distribution mainly on the middle and outer portion of the shelf, feeding mainly on ophiuroids, tanner crab, osmerids, bivalves, and polychaete (Pacunski 1990). In the EBS, the covariates contributing the most to the final SDM EFH map for this life stage were geographic position, bottom depth, bottom temperature, and sediment grain size (Laman et al. 2022) which was highest in the south and west of the EBS in depths shallower than 300 m with increasing bottom temperatures and sediment grain sizes. In the AI, the covariates contributing the most to the final SDM EFH map for this life stage were bottom depth, geographic position, tidal maximum, and current (Harris et al. 2022). Adult flathead sole are predicted to be abundant in 100-250 m deep waters and areas with a low tidal maximum and southerly currents.

| Stage - EFH Level | Duration or Age | Diet/Prey | Season/ Time | Location | Water Column | Bottom Type | Oceano- graphic Features | Other |
|-------------------------------|--------------------|--|---|------------------|-----------------|----------------|--------------------------------|-------|
| Eggs | 9–20 days | NA | winter | ICS, MCS, OCS | Р | | | |
| Larvae | U | U phyto/zoo plankton? | spring summer | ICS, MCS, OCS | Ρ | | | |
| Settled Early Juveniles | to 2 yrs | polychaete bivalves ophiuroids | all year | MCS, ICS | D | S, M | | |
| Subadults | age 3–9 yrs | polychaete bivalves ophiuroids pollock and Tanner crab | all year | MCS, ICS, OCS | D | S, M | Juveniles | |
| Adults | age 9–30 yrs | polychaete bivalves ophiuroids pollock and Tanner crab | spawning Jan–April non- spawning May– December | MCS, OCS, ICS | D | S, M | ice edge | |

Habitat and Biological Associations: Flathead sole

D.4.2.4 Literature

- Auster, P.J., Malatesta, R.J., Langton, R.W., L. Watling, P.C. Valentine, C.S. Donaldson, E.W. Langton, A.N. Shepard, and I.G. Babb. 1996. The impacts of mobile fishing gear on sea floor habitats in the Gulf of Maine (Northwest Atlantic): Implications for conservation of fish populations. Rev. in Fish. Sci. 4(2): 185-202.
- Forrester, C.R. and D.F. Alderdice. 1967. Preliminary observations on embryonic development of the flathead sole (*Hippoglossoides elassodon*). Fish. Res. Board Can. Tech. Rep. 100: 20 p
- Harris, J., E. A. Laman, J. L. Pirtle, M. C. Siple, C. N. Rooper, T. P. Hurst, and C. L. Conrath. 2022. Advancing model-based essential fish habitat descriptions for North Pacific species in the Aleutian Islands. U.S. Dep. Commer., NOAA Tech. Memo. NMFS-AFSC-458, 406 p. https://doi.org/10.25923/ffnc-cg42
- Hart, J.L. 1973. Pacific fishes of Canada. Fish. Res. Board Canada, Bull. No. 180. 740 p.
- Laman, E. A., J. L. Pirtle, J. Harris, M. C. Siple, C. N. Rooper, T. P. Hurst, and C. L. Conrath. 2022. Advancing model-based essential fish habitat descriptions for North Pacific species in the Bering Sea. U.S. Dep. Commer., NOAA Tech. Memo. NMFS-AFSC-459, 538 p. https://doi.org/10.25923/y5gc-nk42
- Livingston, P.A. and Y. DeReynier. 1996. Groundfish food habits and predation on commercially important prey species in the eastern Bering Sea from 1990 to 1992. AFSC processed Rep. 96-04, 51 p. Alaska Fish. Sci. Cent., Natl. Mar. Fish. Serv., NOAA, 7600 Sand Point Way NE., Seattle, WA 98115.
- Matarese, A.C., D.M. Blood, S.J. Piquelle and J. Benson. 2003. Atlas of abundance and distribution patterns of ichthyoplankton form the northeast Pacific Ocean and Bering Sea ecosystems based on research conducted by the Alaska Fisheries Science Center (1972-1996). NOAA Prof. Paper NMFS 1. 281 p.
- McConnaughey, R.A. and K.R. Smith. 2000. Associations between flatfish abundance and surficial sediments in the eastern Bering Sea. Can. J. Fish. Aquat. Sci. 57: 2410-2419.
- Miller, B.S. 1969. Life history observations on normal and tumor bearing flathead sole in East Sound, Orcas Island (Washington). Ph.D. Thesis. Univ. Wash. 131 p.
- Monnahan, C.C. and R. Haehn. 2020. 9. Assessment of the Flathead Sole-Bering Flounder Stock in the Bering Sea and Aleutian Islands. In Appendix A: Stock Assessment and Fishery Evaluation Report for the Groundfish

Resources of the Bering Sea/Aleutian Islands Region. 1-91. North Pacific Fishery Management Council, 605 W 4th Ave.,

- Pacunski, R.E. 1990. Food habits of flathead sole (*Hippoglossoides elassodon*) in the eastern Bering Sea. M.S. Thesis. Univ. Wash. 106 p.
- Stark, J.W. 2004. A comparison of the maturation and growth of female flathead sole in the central Gulf of Alaska and south-eastern Bering Sea. J. Fish. Biol. 64: 876-889.
- Waldron, K.D. 1981. Ichthyoplankton. In D.W. Hood and J.A. Calder (Editors), The eastern Bering Sea shelf: Oceanography and resources, Vol. 1, p. 471-493. U.S. Dep. Commer., NOAA, Off. Mar. Poll. Asess., U.S. Gov. Print. Off., Wash., D.C.
- Walters, G.E. and T.K. Wilderbuer 1996. Flathead sole. *In* Stock assessment and fishery evaluation Report for the groundfish resources of the Bering Sea/Aleutian Islands Regions. p 279-290. North Pacific Fishery Management Council, 605 West 4th Ave., Suite 306, Anchorage, AK 99501.

D.5 Greenland turbot (Reinhardtius hippoglossoides)

D.5.1 Life History and General Distribution

Greenland turbot has an amphiboreal distribution, occurring in the North Atlantic and North Pacific. In the North Pacific, species abundance is centered in the eastern Bering Sea and, secondly, in the Aleutian Islands. On the Asian side, they occur in the Gulf of Anadyr along the Bering Sea coast of Russia, in the Okhotsk Sea, around the Kurile Islands, and south to the east coast of Japan to northern Honshu Island (Hubbs and Wilimovsky 1964, Mikawa 1963, Shuntov 1965). Adults exhibit a benthic lifestyle, living in deep waters of the continental slope but are known to have a tendency to feed off the sea bottom. During their first few years as immature fish, they inhabit relatively shallow continental shelf waters (less than 200 m) until about age 4 or 5 before joining the adult population (200 to 1,000 m or more, Templeman 1973). Adults appear to undergo seasonal shifts in depth distribution moving deeper in winter and shallower in summer (Chumakov 1970, Shuntov 1965). Spawning is reported to occur in winter in the eastern Bering Sea and may be protracted starting in September or October and continuing until March with an apparent peak period in November to February (Shuntov 1965, Bulatov 1983). Females spawn relatively small numbers of eggs with fecundity ranging from 23,900 to 149,300 for fish 830 mm and smaller in the Bering Sea (D'yakov 1982).

Eggs and early larval stages are benthypelagic (Musienko 1970). In the Atlantic Ocean, larvae (100 to 180 mm) have been found in benthypelagic waters which gradually rise to the pelagic zone in correspondence to absorption of the yolk sac which is reported to occur at 15 to 18 mm with the onset of feeding (Pertseva-Ostroumova 1961). The period of larval development extends from April to as late as August or September (Jensen 1935) which results in an extensive larval drift and broad dispersal from the spawning waters of the continental slope. Metamorphosis occurs in August or September at about 70 to 80 mm in length at which time the demersal life begins. Juveniles are reported to be quite tolerant of cold temperatures to less than 0 °C (Hognestad 1969) and have been found on the northern part of the Bering Sea shelf in summer trawl surveys (Alton et al. 1988).

The age of 50 percent maturity is estimated to range from 5 to 10 years (D'yakov 1982, 600 mm used in stock assessment) and a natural mortality rate of 0.112 has been used in the most recent stock assessments (Barbeaux et al. 2015). The approximate upper size limit of juvenile fish is 590 mm.

D.5.2 Relevant Trophic Information

Groundfish predators include Pacific cod, pollock, and yellowfin sole, mostly on fish ranging from 20 to 50 mm standard length (probably age 0).

D.5.3 Habitat and Biological Associations

Larvae: Planktonic larvae for up to 9 months until metamorphosis occurs, usually with a widespread distribution inhabiting shallow waters.

<u>Settled Early Juveniles/Subadults</u>: Juveniles live on the continental shelf until about age 4 or 5 feeding primarily on euphausiids, polychaetes, and small walleye pollock. The covariates contributing the most to the final SDM EFH map for the subadult life stage (older juveniles) in the EBS were geographic position, bottom temperature, bottom depth, and sediment grain size (Laman et al. 2022). Ensemble-predicted subadult Greenland turbot abundance was highest over the outer shelf domain and upper continental slope in the northern part of the EBS in cooler bottom temperatures (< 2°C), depths around 450 m, and over coarser bottom sediments.

<u>Adults</u>: Inhabit continental slope waters with annual spring/fall migrations from deeper to shallower waters. In the Bering Sea diet consists of primarily walleye pollock, squid, crustaceans, and other miscellaneous fish species. In the Aleutian Islands although there is walleye pollock in the diet, there is a higher proportion of squid and Atka mackerel. In the EBS, the covariates contributing the most to the final SDM EFH map for this life stage were bottom depth, geographic position, bottom temperature, ROMS current variation, and sediment grain size (Laman et al. 2022), and predicted abundance was highest at depths around 500 m along the continental slope with relatively stable bottom currents and coarser sediment grain sizes. In the AI, the covariate contributing the most to the final SDM EFH map for this life stage was bottom depth (Harris et al. 2022). In general, abundance was expected to be higher in locations with high bottom depth, low temperature, weak currents, and farther west.

| Stage - EFH Level | Duratio n or Age | Diet/Prey | Season/ Time | Location | Water Column | Bottom Type | Oceano- graphic Features | Other |
|---|------------------------|---|-------------------------------|-------------------------|-----------------|----------------|--------------------------------|-------|
| Eggs | | NA | winter | OCS, MCS | SD, SP | | | |
| Larvae | 8–9 months | U phyto/zoo plankton? | spring summer | OCS, ICS MCS | Ρ | | | |
| Settled Early Juvenile s/Subad ults | 1–5 yrs | euphausiids polychaetes small pollock | all year | ICS, MCS OCS, USP | D, SD | MS, M | | |
| Adults | 5+ years | pollock small fish | spawning Nov– February | OCS, USP LSP | D, SD | MS, M | | |
| | | | non- spawning March–Oct | USP, LSP | | | | |

D.5.4 Literature

Alton, M.S., R.G. Bakkala, G.E. Walters and P.T. Munro. 1988. Greenland turbot, Reinhardtius hippoglossoides, of the Eastern Bering Sea and Aleutian Islands. U.S. Dept. Commer., NOAA Tech. Rpt. NMFS 71, 31 pages.

Auster, P.J., Malatesta, R.J., Langton, R.W., L. Watling, P.C. Valentine, C.S. Donaldson, E.W. Langton, A.N. Shepard, and I.G. Babb. 1996. The impacts of mobile fishing gear on seafloor habitats in the Gulf of Maine (Northwest Atlantic): Implications for conservation of fish populations. Rev. in Fish. Sci. 4(2): 185-202.

- Barber WE, Smith RL, Vallarino M, Meyer RM (1997) Demersal fish assemblages of the northeastern Chukchi Sea, Alaska. Fish Bull 95:195–209
- Bulatov, O.A. 1983. Distribution of eggs and larvae of Greenland halibut, Reinhardtius hippoglossoides, (Pleuronectidae) in the eastern Bering Sea. J. Ichthyol. [Engl. Transl. Vopr. Ikhtiol.] 23(1):157-159.
- Chiperzakl, D.B., F Aurette, and P Raddi. 1995. First Record of Greenland Halibut (Reinhardtius hippoglossoides) in the Beaufort Sea (Arctic Ocean). Arctic 48(4)368-371.
- Chumakov, A.K. 1970. The Greenland halibut, Reinhardtius hippoglossoides, in the Iceland area-The halibut fisheries and tagging. Tr. Polyarn. Nauchno-Issled. Proektn. Inst. Morsk. Rybn. Khoz. 1970:909-912.
- D'yakov, Yu. P. 1982. The fecundity of the Greenland halibut, Reinhardtius hippoglossoides (Pleuronectidae), from the Bering Sea. J. Ichthyol. [Engl. Trans. Vopr. Ikhtiol.] 22(5):59-64.
- Filina, E. and K. Budnova. 2015. On the Finding of mature individuals of the Greenland halibut Reinhardtius hippoglossoides (Pleuronectidae) in the Kara Sea. Journal of Ichthyology. 55: 138–142.
- Harris, J., E. A. Laman, J. L. Pirtle, M. C. Siple, C. N. Rooper, T. P. Hurst, and C. L. Conrath. 2022. Advancing model-based essential fish habitat descriptions for North Pacific species in the Aleutian Islands. U.S. Dep. Commer., NOAA Tech. Memo. NMFS-AFSC-458, 406 p. https://doi.org/10.25923/ffnc-cg42
- Hognestad, P.T. 1969. Notes on Greenland halibut, Reinhardtius hippoglossoides, in the eastern Norwegian Sea. Fiskeridir. Skr. Ser. Havunders. 15(3):139-144.
- Hubbs, C.L., and N.J. Wilimovsky. 1964. Distribution and synonymy in the Pacific Ocean and variation of the Greenland halibut, Reinhardtius hippoglossoides (Walbaum). J. Fish. Res. Board Can. 21:1129-1154.
- Ianelli, J.N., T.K. Wilderbuer, and D. Nichol. 2010. Greenland turbot. In Stock Assessment and Fishery Evaluation Report for Groundfish Resources of the Bering Sea/Aleutian Islands Regions. North Pacific Fishery Management Council, 605 W 4th Ave, Suite 306, Anchorage, Alaska 99501.
- Jensen, A.S. 1935. (Reinhardtius hippoglossoides) its development and migrations. K. dan. Vidensk. Selsk. Skr. 9 Rk., 6:1-32.
- Laman, E. A., J. L. Pirtle, J. Harris, M. C. Siple, C. N. Rooper, T. P. Hurst, and C. L. Conrath. 2022. Advancing model-based essential fish habitat descriptions for North Pacific species in the Bering Sea. U.S. Dep. Commer., NOAA Tech. Memo. NMFS-AFSC-459, 538 p. https://doi.org/10.25923/y5gc-nk42
- Livingston, P.A. and Y. DeReynier. 1996. Groundfish food habits and predation on commercially important prey species in the eastern Bering Sea from 1990 to 1992. AFSC processed Rep. 96-04, 51 p. Alaska Fish. Sci. Cent., Natl. Mar. Fish. Serv., NOAA, 7600 Sand Point Way, NE., Seattle, WA 98115.
- Mecklenburg, C. W., P. R. Moller, and D. Steinke. 2011. Biodiversity of arctic marine fishes: taxonomy and zoogeography. Marine Biodiversity 41: 109-140
- Mikawa, M. 1963. Ecology of the lesser halibut, Reinhardtius hippoglossoides matsuurae Jordan and Snyder. Bull. Tohoku Reg. Fish. Res. Lab. 29:1-41.
- Musienko, L.N. 1970. Reproduction and Development of Bering Sea. Tr. Vses Nauchno-issled. Inst. Morsk. Rybn. Khoz. Okeanogr. 70 (Izv. Tikhookean. Nauchno-issled. Inst. Rybn. Khoz. Okeanogr. 72)161-224. [In Russ.] Transl. By Isr. Prog. Sci. Transl., 1972, p. 161-224. In P. A. Moiseev (Editor), Soviet fisheries investigations in the northeastern Pacific, Part V. Avail. Natl. Tech. Inf. Serv., Springfield, VA., as TT71-50127.
- Pertseva-Ostroumova, T.A. 1961. The reproduction and development of far eastern flounders. Izdatel'stvo Akad. Nauk. SSSR, 483 p. [Transl. By Fish. Res. Board Can., 1967, Transl. Ser. 856, 1003 p.]
- Rand, K. M., and E. A. Logerwell, 2011: The first demersal trawl survey of benthic fish and invertebrates in the Beaufort Sea since the late 1970's. Polar Biol., 34, 475-488.
- Shuntov, V.P. 1965. Distribution of the Greenland halibut and arrowtooth halibuts in the North Pacific. Tr. Vses. Nauchno-issled. Inst. Morsk. Rybn. Khoz. Okeanogr. 58 (Izv. Tikhookean. Nauchno-issled. Inst. Morsk. Rybn. Khoz. Okeanogr. 53):155-163. [Transl. In Soviet Fisheries Investigation in the Northeastern Pacific, Part IV, p. 147-156, by Israel Prog. Sci. Transl., 1972, avail. Natl. Tech. Inf. Serv., Springfield, VA as TT71-50127.]
- Templeman, W. 1973. Distribution and abundance of the Greenland halibut, Reinhardtius hippoglossoides (Walbaum), in the Northwest Atlantic. Int. Comm. Northwest Atl. Fish. Res. Bull. 10:82-98.

D.6 Kamchatka flounder (Atheresthes evermani)

D.6.1 Life History and General Distribution

Kamchatka flounder (*Atheresthes evermani*) is a large-bodied flatfish found from the Sea of Okhotsk through the Bering Sea and into the western Gulf of Alaska (Zimmermann and Goddard 1996). In U.S. waters, they occur in high concentrations in the western Aleutians, generally declining in abundance east of there (Bryan et. al. 2018). The species is morphologically similar to the more common arrowtooth flounder (*A. stomias*) and the two species were not routinely distinguished in assessment surveys until 1992 (Bryan et al. 2018). The majority of Kamchatka flounder become sexually mature at a relatively large size ($L_{so} = 550$ mm; Stark 2012b), and can eventually grow to be 860 mm or more. This species was managed as a stock complex with arrowtooth flounder until 2011, when the start of a directed fishery prompted the development of separate management plans (Bryan et. al. 2018).

D.6.2 Relevant Trophic Information

Given its large size and predatory habits, this species is thought to be an important part of the marine food web and is a major predator of juvenile walleye pollock (*Gadus chalcogrammus*; Yang and Livingston 1986).

D.6.3 Habitat and Biological Associations

<u>Subadults</u>: Subadult Kamchatka flounder is often found north of Atka and Adak Islands, as well as around Agattu Island in the AI. Subadults show a preference for areas on the northern side of the islands, and seem to occupy habitats where the 100 m depth contour runs close to the shore. In the EBS, subadults are most common over the EBS outer shelf domain and upper continental slope. In the EBS, the covariates contributing the most to the final SDM EFH map for this life stage were geographic position, bottom depth, and bottom temperature (Laman et al. 2022). Ensemble-predicted abundance of subadult Kamchatka flounder was highest over the outer shelf domain and along the EBS shelf break at depths around 450 m with increasing bottom temperatures. In the AI, the covariates contributing the most to the final SDM EFH map for this life stage were geographic position and bottom current (Harris et al. 2022). In general, high abundance was predicted for areas farther west, with northerly currents, and with bottom depths between 150 and 300 m.

<u>Adults</u>: Contrary to subadults, adult Kamchatka flounder appear in high densities around the deep passes in the AI island chain, including around Seguam Island and to the east and west of Rat Islands. The majority of adults are found at depths greater than 300 m, and typically close to 100 percent at depths greater than 300 m. In the EBS, adults are common on the upper continental slope and are also over the outer shelf domain in the northern portion of the EBS. In the EBS, the covariates contributing the most to the final SDM EFH map for this life stage were bottom depth and geographic position (Laman et al. 2022). Ensemble-predicted adult Kamchatka flounder abundance was highest on the upper continental slope at depths around 500 m. In the AI, the covariates contributing the most to the final SDM EFH map for this life stage were geographic position, bottom current covariates, and terrain aspect (Harris et al. 2022). High abundance was associated with increasing bottom depth, western longitudes, southerly currents, and north-facing terrain.

D.6.4 Literature

- Bryan, M. D., T.K. Wilderbuer, J. Ianelli, D.G. Nichol, and R. Lauth. 2018. Assessment of the Kamchatka Flounder stock in the Bering Sea and Aleutian Islands. In Stock Assessment and Fishery Evaluation Report for the Groundfish Resources of the Bering Sea/Aleutian Islands Regions. Alaska Fisheries Science Center, Seattle, WA. 74 p.
- Bryan, M. D., K. Shotwell, S. Zador, and J. Ianelli. 2020. Assessment of the Kamchatka flounder stock in the Bering Sea/Aleutian Islands. In: Stock Assessment and Fishery Evaluation Report for the Groundfish Resources of

the Bering Sea/Aleutian Islands Regions. North Pacific Fishery Management Council, 1007 West Third, Suite 400, Anchorage, AK 99501-2252.

- Harris, J., E. A. Laman, J. L. Pirtle, M. C. Siple, C. N. Rooper, T. P. Hurst, and C. L. Conrath. 2022. Advancing model-based essential fish habitat descriptions for North Pacific species in the Aleutian Islands. U.S. Dep. Commer., NOAA Tech. Memo. NMFS-AFSC-458, 406 p. https://doi.org/10.25923/ffnc-cg42
- Laman, E. A., J. L. Pirtle, J. Harris, M. C. Siple, C. N. Rooper, T. P. Hurst, and C. L. Conrath. 2022. Advancing model-based essential fish habitat descriptions for North Pacific species in the Bering Sea. U.S. Dep. Commer., NOAA Tech. Memo. NMFS-AFSC-459, 538 p. https://doi.org/10.25923/y5gc-nk42
- Stark, J. W. 2012b. Female maturity, reproductive potential, relative distribution, and growth compared between arrowtooth flounder (*Atheresthes stomias*) and Kamchatka flounder (*A. evermanni*) indicating concerns for management. J. Appl. Ichthyol. 28: 226–30.
- Yang, M. S., and P. A. Livingston. 1986. Food habits and diet overlap of two congeneric species, *Atheresthes stomias* and *Atheresthes evermanni*, in the eastern Bering Sea. Fish. Bull., U.S. 82: 615–23.
- Zimmerman, M., and P. Goddard. 1996. Biology and distribution of arrowtooth, *Athersthes stomias*, and Kamchatka, *A. evermanni*, flounders in Alaskan waters. Fish. Bull., U.S. 94: 358–70.

D.7 Northern rock sole (Lepidopsetta polyxystra)

D.7.1 Life History and General Distribution

Members of the genus Lepidopsetta are distributed from California waters north into the Gulf of Alaska and Bering Sea to as far north as the Gulf of Anadyr. The distribution continues along the Aleutian Islands westward to the Kamchatka Peninsula and then southward through the Okhotsk Sea to the Kurile Islands, Sea of Japan, and off Korea. Centers of abundance occur off the Kamchatka Peninsula (Shubnikov and Lisovenko 1964), British Columbia (Forrester and Thompson 1969), the central Gulf of Alaska, and in the southeastern Bering Sea (Alton and Sample 1976). Two forms were found to exist in Alaska by Orr and Matarese (2000), a southern rock sole (L. bilineatus) and a northern rock sole (L. *polyxystra*). Resource assessment trawl surveys indicate that northern rock sole comprise more than 95 percent of the Bering Sea population. Adults exhibit a benthic lifestyle and, in the eastern Bering Sea, occupy separate winter (spawning) and summertime feeding distributions on the continental shelf. Northern rock sole spawn during the winter and early spring period of December through March. Soviet investigations in the early 1960s established two spawning concentrations: an eastern concentration north of Unimak Island at the mouth of Bristol Bay and a western concentration eastward of the Pribilof Islands between 55°30' N. and 55°0' N. and approximately 165°2' W. (Shubnikov and Lisovenko, 1964). Rock sole spawning in the eastern and western Bering Sea was found to occur at depths of 125 to 250 m, close to the shelf/slope break. Spawning females deposit a mass of eggs which are demersal and adhesive (Alton and Sample 1976). Fertilization is believed to be external. Incubation time is temperature dependent and may range from 6.4 days at 11 °C to about 25 days at 2.9 °C (Forrester 1964). Newly hatched larvae are pelagic and have occurred sporadically in eastern Bering Sea plankton surveys (Waldron and Vinter 1978). Kamchatka larvae are reportedly 20 mm in length when they assume their side-swimming, bottom-dwelling form (Alton and Sample 1976). Norcross et al. (1996) and Cooper et al. (2014) found newly settled larvae in the 40 to 50 mm size range. Forrester and Thompson (1969) report that by age 1 they are found with adults on the continental shelf during summer, but this has not been observed in the eastern Bering Sea.

In the springtime, after spawning, rock sole begin actively feeding and commence a migration to the shallow waters of the continental shelf. This migration has been observed on both the eastern (Alton and Sample 1976) and western (Shvetsov 1978) areas of the Bering Sea. During this time they spread out and form much less dense concentrations than during the spawning period. Summertime trawl surveys indicate most of the population can be found at depths from 50 to 100 m (Armistead and Nichol 1993). The movement from winter/spring to summer grounds is in response to warmer temperatures in the shallow waters and the distribution of prey on the shelf seafloor (Shvetsov 1978). In September, with the

onset of cooling in the northern latitudes, rock sole begin the return migration to the deeper wintering grounds. Fecundity varies with size and was reported to be 450,00 eggs for fish 420 mm long. Northern rock sole mature (L_{50}) at about 309 mm (Stark 2012). Larvae are pelagic but their occurrence in plankton surveys in the eastern Bering Sea were rare in the early 1960s (Musienko 1963). However, ichthyoplankton surveys conducted since the early 2000s have captured northern rock sole larvae (Lanksbury et al. 2007). Juveniles are separate from the adult population, remaining in shallow areas until they reach age 1 (Forrester 1969). The estimated age of 50 percent maturity is 9 years (approximately 350 mm) for southern rock sole females and 7 years for northern rock sole females (Stark and Somerton 2002). Natural mortality rate is believed to range from 0.18 to 0.20.

D.7.2 Relevant Trophic Information

Groundfish predators include Pacific cod, walleye pollock, skates, Pacific halibut, and yellowfin sole, mostly on fish ranging from 50 to 150 mm standard length.

D.7.3 Habitat and Biological Associations

Larvae: Planktonic larvae for at least 2 to 3 months until metamorphosis occurs.

<u>Settled Early Juveniles</u>: Juveniles inhabit shallow areas at least until age 1. In the EBS, the covariates contributing the most to the final SDM EFH map for this life stage were bottom depth, geographic position, and bottom temperature (Laman et al. 2022). Settled early juvenile NRS abundance was predicted to be highest over the central and southern portions of the EBS inner shelf domain in shallow depths and warmer bottom temperatures. In the AI, the covariate contributing the most to the final SDM EFH map for this life stage was bottom depth along with bottom current, terrain aspect, tidal maximum, and geographic position (Harris et al. 2022). In general, predicted abundance was high in shallow locations with southerly currents, northwest-facing terrain, and weak tides.

<u>Subadults</u>: In the EBS, the covariates contributing the most to the final SDM EFH map for this life stage were bottom depth, geographic position, and bottom temperature (Laman et al. 2022). Ensemblepredicted subadult NRS abundance was highest in Bristol Bay and along the Alaska Peninsula in shallower water and bottom temperatures around 3°C. In the AI, the covariate contributing the most to the final SDM EFH map for this life stage was bottom depth (Harris et al. 2022). Predicted abundance was highest in shallow locations, consistent south westerly currents, and locations farther west in the AI like Attu Island and the Rat Islands.

<u>Adults</u>: Summertime feeding on primarily sandy substrates of the eastern Bering Sea shelf. Widespread distribution mainly on the middle and inner portion of the shelf, feeding on bivalves, polychaete, amphipods, and miscellaneous crustaceans. Wintertime migration to deeper waters of the shelf margin for spawning and to avoid extreme cold water temperatures, feeding diminishes. In the EBS, the covariates contributing the most to the final SDM EFH map for this life stage were geographic position, bottom depth, and sediment grain size (Laman et al. 2022). The highest adult NRS abundances were predicted in shallower, warmer waters along the inner shelf around Bristol Bay and in the vicinities of the Pribilofs and St. Matthew Island. In the AI, the covariates contributing the most to the final SDM EFH map for this life stage were bottom depth, geographic position, current, and current variability (Harris et al. 2022). Adult northern rock sole were predicted to be abundant in shallow waters in the western AI and favor locations with low variability westerly bottom currents.

| Stage - EFH Level | Duration or Age | Diet/Prey | Season/ Time | Location | Water Column | Bottom Type | Oceano- graphic Features | Other |
|-------------------------------|--------------------|---|------------------------------|-----------------------------|-----------------|--------------------|--------------------------------|-------|
| Eggs | | NA | winter | OCS | D | | | |
| Larvae | 2–3 months? | U phyto/zoo plankton? | winter/spring | OCS, MCS, ICS | Ρ | | | |
| Settled Early Juveniles | to 3.5 yrs | polychaete bivalves amphipods misc. crustaceans | all year | BAY, ICS | D | S G | | |
| Subadult s | to 9 years | polychaete bivalves amphipods misc. crustaceans | all year | BAY, ICS, MCS, OCS | D | S, SM,MS G | | |
| Adults | 9+ years | polychaete bivalves amphipods misc. crustaceans | feeding May– September | MCS, ICS | D | S,SM,M S,M G | | |
| | | | spawning Dec.–April | ocs | | | ice edge | |

Habitat and Biological Associations: Rock sole

D.7.4 Literature

- Alton, M.S. and Terry M. Sample 1976. Rock sole (Family Pleuronectidae) p. 461-474. *In*: Demersal fish and shellfish resources in the Bering Sea in the baseline year 1975. Principal investigators Walter T. Pereyra, Jerry E. Reeves, and Richard Bakkala. U.S. Dep. Comm., Natl. Oceanic Atmos. Admin., Natl. Mar. Serv., Northwest and Alaska Fish Center, Seattle, WA. Processed Rep., 619 p.
- Armistead, C.E. and D.G. Nichol 1993. 1990 Bottom Trawl Survey of the Eastern Bering Sea Continental Shelf. U.S. Dep. Commer., NOAA Tech. Mem. NMFS-AFSC-7, 190 p.
- Auster, P.J., Malatesta, R.J., Langton, R.W., L. Watling, P.C. Valentine, C.S. Donaldson, E.W. Langton, A.N. Shepard, and I.G. Babb. 1996. The impacts of mobile fishing gear on seafloor habitats in the Gulf of Maine (Northwest Atlantic): Implications for conservation of fish populations. Rev. in Fish. Sci. 4(2): 185-202.
- Cooper, D., J. Duffy-Anderson, B. Norcross, B. Holladay and P. StabenoNursery areas of juvenile northern rock sole (Lepidopsetta polyxystra) in the eastern Bering Sea in relation to hydrography and thermal regimes. ICES J. Mar. Sci.;doi:10.1093/icesjms/fst210.
- Forrester, C.R. 1964. Demersal Quality of fertilized eggs of rock sole. J. Fish. Res. Bd. Canada, 21(6), 1964. P. 1531.
- Forrester, C.R. and J.A. Thompson 1969. Population studies on the rock sole, *Lepidopsetta bilineata*, of northern Hecate Strait British Columbia. Fish. Res. Bd. Canada, Tech. Rep. No. 108, 1969. 104 p.
- Harris, J., E. A. Laman, J. L. Pirtle, M. C. Siple, C. N. Rooper, T. P. Hurst, and C. L. Conrath. 2022. Advancing model-based essential fish habitat descriptions for North Pacific species in the Aleutian Islands. U.S. Dep. Commer., NOAA Tech. Memo. NMFS-AFSC-458, 406 p. https://doi.org/10.25923/ffnc-cg42
- Laman, E. A., J. L. Pirtle, J. Harris, M. C. Siple, C. N. Rooper, T. P. Hurst, and C. L. Conrath. 2022. Advancing model-based essential fish habitat descriptions for North Pacific species in the Bering Sea. U.S. Dep. Commer., NOAA Tech. Memo. NMFS-AFSC-459, 538 p. https://doi.org/10.25923/y5gc-nk42

- Lanksbury, J., J. Duffy-Anderson, M. Busby, P. Stabeno, and K. Meir. 2007. Distribution and transport patterns of northern rock sole larvae, Lepidopsetta polyxystra, in the Southeastern Bering Sea. Prog.Oceanog. 72.1 (2007): 39-62.
- Livingston, P.A. and Y. DeReynier. 1996. Groundfish food habits and predation on commercially important prey species in the eastern Bering Sea from 1990 to 1992. AFSC processed Rep. 96-04, 51 p. Alaska Fish. Sci. Cent., Natl. Mar. Fish. Serv., NOAA, 7600 Sand Point Way NE., Seattle, WA 98115.
- Musienko, L.N. 1963. Ichthyoplankton of the Bering Sea (data of the Bering Sea expedition of 1958-59). Tr. Vses Nauchno-issled. Inst. Morsk. Rybn. Khoz. Okeanogr. 48 (Izv. Tikhookean. Nauchno-issled. Inst. Rybn. Khoz. Okeanogr. 50)239-269. [In Russ.] Transl. By Isr. Prog. Sci. Transl., 1968, p. 251-286. In P. A. Moiseev (Editor), Soviet fisheries investigations in the northeastern Pacific, Part I. Avail. Natl. Tech. Inf. Serv., Springfield, VA., as TT67-51203.
- Norcross, B.L., B.A. Holladay, S. C. Dressel, and M. Frandsen. 1996 .Recruitment of juvenile flatfishes in Alaska: habitat preference near Kodiak Island. U. Alaska, Coastal Marine Institute, OCS study MMS 96-003. Vol. 1.
- Orr, J. M. and A. C. Matarese. 2000. Revision of the genus *Lepidipsetta* Gill, 1862 (Teleostei: Pleuronectidae) based on larval and adult morphology, with a description of a new species from the North Pacific Ocean and Bering Sea. Fish. Bull.98:539-582 (2000).
- Shubnikov, D.A. and L.A. Lisovenko 1964. Data on the biology of rock sole in the southeastern Bering Sea. Tr. Vses. Nauchno-issled. Inst. Morsk. Rybn. Khoz. Okeanogr. 49 (Izv. Tikookean. Nauchno-issled. Inst. Morsk. Rybn. Khoz. Okeanogr. 51): 209-214. (Transl. In Soviet Fisheries Investigations in the Northeast Pacific, Part II, p. 220-226, by Israel Program Sci. Transl., 1968, available Natl. Tech. Inf. Serv., Springfield, VA, as TT 67-51204).
- Shvetsov, F.G. 1978. Distribution and migrations of the rock sole, *Lepidopsetta bilineata*, in the regions of the Okhotsk Sea coast of Paramushir and Shumshu Islands. J. Ichthol., 18 (1), 56-62, 1978.
- Stark, J. W. 2012. Contrasting maturation and growth of northern rock sole in the eastern Bering Sea and Gulf of Alaska for the purpose of stock management. N. Amer. J. Fish. Manage. 32: 93–99.
- Stark, J. W. and D. A. Somerton. 2002. Maturation, spawning and growth of rock sole off Kodiak Island in the Gulf of Alaska. J. Fish. Biology (2002)61, 417-431.
- Waldron, K.D. And B. M. Vinter 1978. Ichthyoplankton of the eastern Bering Sea. U. S. Dep. Commer., Natl. Oceanic Atmos. Admin., Natl. Mar. Fish. Serv. Seattle, WA, Processed rep., 88 p.
- Wilderbuer, T.K. and D.G. Nichol. 2010. Northern Rock sole. In Stock Assessment and Fishery Evaluation Report for Groundfish Resources of the Bering Sea/Aleutian Islands Regions. North Pacific Fishery Management Council, 605 W 4th Ave, Suite 306, Anchorage, Alaska 99501. Pp. 781-868.

D.8 Northern rockfish (Sebastes polyspinus)

D.8.1 Life History and General Distribution

Northern rockfish range from northern British Columbia through the Gulf of Alaska and Aleutian Islands to eastern Kamchatka, including the Bering Sea. The species is most abundant from about Portlock Bank in the central Gulf of Alaska to the western end of the Aleutian Islands. Within this range, adult fish appear to be concentrated at discrete, relatively shallow offshore banks of the outer continental shelf. The preferred depth range is approximately 75 to 125 m in the Gulf of Alaska, and approximately 100 to 150 m in the Aleutian Islands. The fish appear to be semipelagic, and along the EBS slope they have been observed to move into the water column during the day and onto the bottom at night. In common with many other rockfish species, northern rockfish tend to have a localized, patchy distribution, even within their preferred habitat, and most of the population occurs in aggregations. Summer bottom trawl surveys conducted by the Alaska Fisheries Science Center indicate that high density BSAI catches occurred primarily in the western Aleutian Islands, with large differences in density between high and low density catches. Species distribution models indicate that abundance of adult northern rockfish inthe AI was high, especially near seamounts in Buldir Strait and Stalemate Bank. Northern rockfish are not commonly encountered in the eastern Bering Sea during summer surveys, although species distribution models

indicate that predicted adult abundance in the EBS is highest on the shelf break between Bering Canyon and Pribilof Canyon. Most of what is known about northern rockfish is based on data collected during the summer months from the commercial fishery or in research surveys. Consequently, there is little information on seasonal movements or changes in distribution for this species.

Life history information on northern rockfish is extremely sparse. The fish are assumed to be viviparous, as are other *Sebastes*, with internal fertilization and incubation of eggs. Northern rockfish can show skipped spawning in some years, although this is less common in larger individuals. The length of 50% maturity for AI northern rockfish is estimated at 277 mm (Tenbrink and spencer 2013). Observations during research surveys in the Gulf of Alaska suggest that parturition (larval release) occurs in the spring, and is mostly completed by summer. Pre-extrusion larvae have been described, but field-collected larvae cannot be identified to species at present. Length of the larval stage is unknown, but the fish apparently metamorphose to a pelagic juvenile stage, which also has been described. There is no information on when the juveniles become benthic or what habitat they occupy. Older juveniles are found on the continental shelf, generally at locations inshore of the adult habitat.

Northern rockfish have a low population growth rate, with a low rate of natural mortality (estimated at 0.5), a relatively old age at 50 percent maturity (8.2 years for females in the Aleutian Islands), and an old maximum age of 74 years in the Aleutian Islands. No information on fecundity is available for AI northern rockfish, although estimates in the Gulf of Alaska ranged from 110 - 165 oocytes/g, depending on season of sampling.

D.8.2 Relevant Trophic Information

Although no comprehensive food study of northern rockfish has been done, several smaller studies have all shown euphausiids to be the predominant food item of adults in both the Gulf of Alaska and Bering Sea. Copepods, hermit crabs, and shrimp have also been noted as prey items in much smaller quantities.

Predators of northern rockfish have not been documented, but likely include species that are known to consume rockfish in Alaska, such as Pacific halibut, sablefish, Pacific cod, and arrowtooth founder.

D.8.3 Habitat and Biological Associations

Eggs: No information known, except that parturition probably occurs in the spring.

Larvae: No information known.

<u>Pelagic/Settled Early Juveniles</u>: No information known for small juveniles (less than 200 mm), except that juveniles apparently undergo a pelagic phase immediately after metamorphosis from the larval stage. Larger juveniles have been taken in bottom trawls at various localities of the continental shelf, usually inshore of the adult fishing grounds.

<u>Subadults</u>: The covariates contributing the most to the final SDM EFH map for this life stage in the AI were geographic position, bottom depth, and current (Harris et al. 2022). Predicted, abundance increased farther west in the AI and in shallow depths and southerly currents.

<u>Adults</u>: Commercial fishery and research survey data have indicated that adult northern rockfish are primarily found over hard, rocky, or uneven bottom of offshore banks of the outer continental shelf at depths of 75 to 200 m. Generally, the fish appear to be semipelagic, extending into the water column, and most of the population occurs in large aggregations. There is no information on seasonal migrations. Northern rockfish often co-occur with dusky rockfish. In the EBS, the covariates contributing the most to the final SDM EFH map for this life stage were bottom depth, geographic position, and bottom current vector (Laman et al. 2022). Adult northern rockfish were predicted to be present in higher abundance along the shelf break from the Bering Canyon to north of Pribilof Canyon in waters shallower than 300 m with variable northerly bottom currents and decreasing tidal maxima. In the AI, the covariates contributing the most to the final SDM EFH map for this life stage were geographic position and bottom

depth (Harris et al. 2022). According to the model, abundance is expected to increase from east to west, in depths between 100 and 200 m, and with strong but variable southerly currents.

| Stage - EFH Level | Duration or Age | Diet/Prey | Season/ Time | Location | Water Column | Bottom Type | Oceano- graphic Features | Other |
|---|--|-----------------|---|-------------|-----------------------------------|---|--------------------------------|-------|
| Eggs | U | NA | U | NA | NA | NA | NA | NA |
| Larvae | U | U | spring-summer? | U | P (assume d) | NA | U | U |
| Pelagic/ Settled Early Juveniles | from end of larval stage to ? | U | all year | MCS, OCS | P? (early juvenile only), D | U (juvenile< 200 mm); substrate (juvenile> 200 mm) | U | U |
| Subadult s | to 8 yrs | U | all year | OCS | D | CB, R | U | U |
| Adults | 8 – 57 years of age | euphausiid s | U, except that larval release is probably in the spring in the Gulf of Alaska | OCS, USP | SD/SP | CB, R | U | U |

Habitat and Biological Associations: Northern Rockfish

D.8.4 Literature

- Allen, M.J., and G.B. Smith. 1988. Atlas and zoogeography of common fishes in the Bering Sea and northeastern Pacific. U.S. Dep. Commerce, NOAA Tech. Rept. NMFS 66, 151 p.
- Conrath, C.L. 2019. Reproductive potential of light dusky rockfish (Sebastes variabilis) and northern rockfish (*S. polyspinis*) in the Gulf of Alaska. Fish. Bull 117:140-150.
- Conrath, C.L. C.N. Rooper, R.E. Wilborn, B.A. Knoth, and D.T. Jones. 2019. Seasonal habitat use and community structure of rockfishes in the Gulf of Alaska. Fisheries Research 219: 105331.
- Harris, J., E. A. Laman, J. L. Pirtle, M. C. Siple, C. N. Rooper, T. P. Hurst, and C. L. Conrath. 2022. Advancing model-based essential fish habitat descriptions for North Pacific species in the Aleutian Islands. U.S. Dep. Commer., NOAA Tech. Memo. NMFS-AFSC-458, 406 p. https://doi.org/10.25923/ffnc-cg42
- Harrison, R.C. 1993. Data report: 1991 bottom trawl survey of the Aleutian Islands area. U.S. Dep. Commerce, NOAA Tech. Memo. NMFS-AFSC-12. 144 p.
- Heifetz, J., and D. Ackley. 1997. Bycatch in rockfish fisheries in the Gulf of Alaska. Unpubl. Manuscr. 20 p. (Available from NMFS Auke Bay Laboratory, 11305 Glacier Hwy., Juneau, AK 99801.)
- Heifetz, J., J.N. Ianelli, and D.M. Clausen. 1996. Slope rockfish. *In* Stock assessment and fishery evaluation report for the groundfish resources of the Gulf of Alaska, p.229-269. North Pacific Fishery Management Council, 605 W. 4th. Ave., Suite 306, Anchorage, AK 99501-2252.
- Jones, D.T, C.D. Wilson, A. De Robertis, C.N. Rooper, T.C. Weber, and J.L. Butler. 2012. Evaluation of rockfish abundance in untrawlable habitat: combining acoustic and complementary sampling tools. Fish Bull. 110:332-343.
- Kendall, A.W. 1989. Additions to knowledge of *Sebastes* larvae through recent rearing. NWAFC Proc.Rept. 89-21. 46 p.
- Laman, E. A., J. L. Pirtle, J. Harris, M. C. Siple, C. N. Rooper, T. P. Hurst, and C. L. Conrath. 2022. Advancing model-based essential fish habitat descriptions for North Pacific species in the Bering Sea. U.S. Dep. Commer., NOAA Tech. Memo. NMFS-AFSC-459, 538 p. https://doi.org/10.25923/y5gc-nk42
- Martin, M.H. and D.M. Clausen. 1995. Data report: 1993 Gulf of Alaska bottom trawl survey. U.S. Dep. Commerce, NOAA Tech. Memo. NMFS-AFSC-59. 217 p.

- Matarese, A.C., A.W. Kendall, Jr., D.M. Blood, and B.M. Vinter. 1989. Laboratory guide to early life history stages of Northeast Pacific fishes. U.S. Dep. Commerce NOAA Tech. Rept. NMFS 80, 652 p.
- Ronholt, L.L., K. Teshima, and D.W. Kessler. 1994. The groundfish resources of the Aleutian Islands region and southern Bering Sea 1980, 1983, and 1986. U.S. Dep. Commerce, NOAA Tech. Memo. NMFS-AFSC-31. 351 p.
- Rooper, C.N., G.R. Hoff, and A. DeRobertis. 2010. Assessing habitat utilization and rockfish (*Sebastes* spp.) biomass on an isolated rocky ridge using acoustics and stereo image analysis. Can J. Fish. Aquat. Sci. 67:1658-1670.
- Rooper, C.N. M.H. Martin., J.L. Butler, D.T Jones, and M Zimmerman. 2012. Estimating species and size composition of rockfishes to verify targets in acoustic surveys of untrawlable areas. Fish Bull. 110:317-331.
- Spencer, P.D., and J.N. Ianelli. 2019. Assessment of the northern rockfish stock in the eastern Bering Sea/Aleutian Islands. *In* Stock assessment and fishery evaluation report for the groundfish resources of the Bering Sea/Aleutian Islands regions, pp. 1395-14514th Ave, suite 306. Anchorage, AK 99501
- Stark, J.W., and D.M. Clausen. 1995. Data report: 1990 Gulf of Alaska bottom trawl survey. U.S. Dep. Commerce, NOAA Tech. Memo. NMFS-AFSC-49. 221 p.
- Tenbrink, T. T., and P. D. Spencer. 2013. Reproductive biology of Pacific ocean perch and northern rockfish in the Aleutian Islands. N. Amer. J. Fish. Manage. 33 (2): 373–83.
- Westrheim, S.J., and H. Tsuyuki. 1971. Taxonomy, distribution, and biology of the northern rockfish, *Sebastes polyspinis*. J. Fish. Res. Bd. Can. 28: 1621-1627.
- Yang, M-S, K. Dodd, R. Hibpshman, and A. Whitehouse. 1996. Food Habits of Groundfishes in the Gulf of Alaska in 1999 and 2001. U.S. Dep. Commer., NOAA Tech. Memo. NMFS-AFSC-164, 199 p.

D.9 Octopuses

There are at least seven species of octopuses currently identified from the Bering Sea (Jorgensen 2009). The species most abundant at depths less than 200m is the giant Pacific octopus *Enteroctopus dofleini* (formerly *Octopus dofleini*). Several species are found primarily in deeper waters along the shelf break and slope, including, *Sasakiopus salebrosus, Benthoctopus leioderma, Benthoctopus oregonensis, Graneledone boreopacifica,* and the cirrate octopus *Opisthoteuthis* cf *californiana. Japetella diaphana* is also reported from pelagic waters of the Bering Sea. Preliminary evidence (Conners and Jorgensen 2008) indicates that octopuses taken as incidental catch in groundfish fisheries are primarily *Enteroctopus dofleini*. This species has been extensively studied in British Columbia and Japan, and is used as the primary indicator for the assemblage. Species identification of octopuses in the Bering Sea and Gulf of Alaska (GOA) has changed since the previous EFH review and is still developing. The state of knowledge of octopuses in the Bering Sea and Aleutian Islands (BSAI), including the true species composition, is very limited.

D.9.1 Life History and General Distribution

Octopuses are members of the molluscan class Cephalopoda, along with squid, cuttlefish, and nautiloids. The octopuses (order Octopoda) have only eight appendages or arms and unlike other cephalopods, they lack shells, pens, and tentacles. There are two groups of Octopoda, the cirrate and the incirrate. The cirrate have cirri and are by far less common than the incirrate, which contain the more traditional forms of octopus. Octopuses are found in every ocean in the world and range in size from less than 200 mm (total length) to over 3 m (total length); the latter is a record held by *Enteroctopus dofleini*.

In the Bering Sea octopuses are found from subtidal waters to deep areas near the outer slope (Conners et al. 2014). The highest diversity is along the shelf break region where three to four species of octopus can be collected in approximately the same area. The highest diversity is found between 200 m and 750 m. The observed take of octopus from both commercial fisheries and Alaska Fisheries Science Center Resource Assessment and Conservation Engineering Division surveys indicates few octopus occupy

federal waters of Bristol Bay and the inner front region. Some octopuses have been observed in the middle front, especially in the region south of the Pribilof Islands. The majority of observed commercial and survey hauls containing octopus are concentrated in the outer front region and along the shelf break, from the horseshoe at Unimak Pass to the northern limit of the federal regulatory area. Octopuses have been observed throughout the western GOA and Aleutian Islands chain. Of the octopus species found in shallower waters, the distribution between state waters (within three miles of shore) and federal waters remains unknown. *Enteroctopus dofleini* in Japan undergo seasonal depth migrations associated with spawning; it is unknown whether similar migrations occur in Alaskan waters.

In general, octopus life spans are either 1 to 2 years or 3 to 5 years depending on species. Life histories of six of the seven species in the Bering Sea are largely unknown. *Enteroctopus dofleini* has been studied in waters of northern Japan and western Canada, but reproductive seasons and age/size at maturity in Alaskan waters are still undocumented. General life histories of the other six species are inferred from what is known about other members of the genus.

E. dofleini samples collected during research in the Bering Sea indicate that E. dofleini are reproductively active in the fall with peak spawning occurring in the winter to early spring months. Like most species of octopods, E. dofleini are terminal spawners, dying after mating (males) and the hatching of eggs (females) (Jorgensen 2009). E. dofleini within the Bering Sea have been found to mature between 10 to 13 kg with 50% maturity values of 12.8 kg for females and 10.8 kg for males (Brewer and Norcross 2013). E. dofleini are problematic to age due to a documented lack of beak growth checks and soft chalky statoliths (Robinson and Hartwick 1986). Therefore the determination of age at maturity is difficult for this species. In Japan this species is estimated to mature at 1.5 to 3 years and at similar size ranges (Kanamaru and Yamashita 1967, Mottet1975). Within the Bering Sea, female E. dofleini show significantly larger gonad weight and maturity in the fall months (Brewer and Norcross 2013). Due to differences in the timing of peak gonad development between males and females it is likely that females have the capability to store sperm. Fecundity for this species in the Gulf of Alaska ranges from 40,000 to 240,000 eggs per female with an average fecundity of 106,800 eggs per female (Conrath and Conners 2014). Hatchlings are approximately 3.5 mm. Mottet (1975) estimated survival to 6 mm at 4% while survival to 10 mm was estimated to be 1%; mortality at the 1 to 2 year stage is also estimated to be high (Hartwick, 1983). Since the highest mortality occurs during the larval stage it is likely that ocean conditions have the largest effect on the number of E. dofleini in the Bering Sea and large fluctuations in numbers of E. dofleini should be expected. Based on larval data, E. dofleini is the only octopus in the Bering Sea with a planktonic larval stage.

Sasakiopus salebrosus is a small benthic octopus recently identified from the Bering Sea slope in depths ranging from 200 to1200 m (Jorgensen 2010). It was previously identified in surveys as *Benthoctopus sp.* or as *Octopus sp. n.* In recent groundfish surveys of the Bering Sea slope this was the most abundant octopus collected; multiple specimens were collected in over 50% of the tows. *Sasakiopus salebrosus* is a small-sized species with a maximum total length < 250 mm. Mature females collected in the Bering Sea carried 100 to 120 eggs (Laptikhovsky 1999). Hatchlings and paralarvae have not been collected or described (Jorgensen 2009).

Benthoctopus leioderma is a medium sized species, with a maximum total length of approximately 600 mm. Its life span is unknown. It occurs from 250 to 1400 m and is found throughout the shelf break region. It is a common octopus and often occurs in the same areas where *E. dofleini* are found. The eggs are brooded by the female but mating and spawning times are unknown. Members of this genus in the North Pacific Ocean have been found to attach their eggs to hard substrate under rock ledges and crevices (Voight and Grehan 2000). *Benthoctopus* tend to have small numbers of eggs (< 200) that develop into benthic hatchlings.

Benthoctopus oregonensis is larger than *B. leioderma*, with a maximum total length of approximately 1 m. This is the second largest octopus in the Bering Sea and based on size could be confused with *E*.

dofleini. We know very little about this species of octopus. Other members of this genus brood their eggs and we would assume the same for this species. The hatchlings are demersal and likely much larger than those of *E. dofleini*. The samples of *B. oregonensis* all come from deeper than 500 m. This species is the least collected incirrate octopus in the Bering Sea and may occur in depths largely outside of the sampling range of AFSC surveys.

Graneledone boreopacifica is a deep water octopus with only a single row of suckers on each arm (the other benthic incirrate octopuses have two rows of suckers). It is most commonly collected north of the Pribilof Islands but occasionally is found in the southern portion of the shelf break region. This species has been shown to occur at hydrothermal vent habitats and prey on vent fauna (Voight 2000). Samples of *G. boreopacifica* all come from deeper than 650 m and this deep water species has not been found on the continental shelf. *Graneledone* species have also been shown to individually attach eggs to hard substrate and brood their eggs throughout development. Recently collected hatchlings of this species were found to be very large (55 mm long) and advanced (Voight 2004) and this species has been shown to employ multiple paternity (Voight and Feldheim 2009).

Opisthoteuthis californiana is a cirrate octopus with fins and cirri (on the arms). It is common in the Bering Sea but would not be confused with *E. dofleini*. It is found from 300 to 1100 m and likely common over the abyssal plain. *Opisthoteuthis californiana* in the northwestern Bering Sea have been found to have a protracted spawning period with multiple small batch spawning events. Potential fecundity of this species was found to range from 1,200 to 2,400 oocytes (Laptikhovsky 1999). There is evidence that *Opisthoteuthis* species in the Atlantic undergo 'continuous spawning' with a single, extended period of egg maturation and a protracted period of spawning (Villanueva 1992). Other details of its life history remain unknown.

Japetella diaphana is a small pelagic octopus. Little is known about members of this family. In Hawaiian waters gravid females are found near 1,000 m and brooding females near 800 m. Hatchlings have been observed to be about 3 mm mantle length (Young 2008). This is not a common octopus in the Bering Sea and would not be confused with *E. dofleini*.

D.9.2 Relevant Trophic Information

Octopus are eaten by pinnipeds (principally Steller sea lions, and spotted, bearded, and harbor seals) and a variety of fishes, including Pacific halibut and Pacific cod (Yang 1993). When small, octopods eat planktonic and small benthic crustaceans (mysids, amphipods, copepods). As adults, octopus eat benthic crustaceans (crabs) and molluscs (clams). Large octopuses are also able to catch and eat benthic fishes; the Seattle Aquarium has documented a giant Pacific octopus preying on a 4-foot dogfish. The pelagic larvae of *E. dofleini* are presumed to prey on planktonic zooplankton.

D.9.3 Habitat and Biological Associations

Eggs: shelf, *E. dofleini* lays strings of eggs in cave or den in boulders or rubble, which are guarded by the female until hatching. The exact habitat needs and preferences for denning are unknown.

Larvae: pelagic for Enteroctopus dofleini, demersal for other octopus species.

<u>Pelagic/Settled Early Juveniles</u>: semi-demersal; widely dispersed on shelf, upper slope

<u>Subadults and Adults</u>: demersal, widely dispersed on shelf and upper slope, preferentially among rocks, cobble, but also on sand/mud. In the EBS, the covariates contributing the most to the final SDM EFH map for all life stages combined were geographic position, bottom depth, ROMS bottom current, and bottom temperature (Laman et al. 2022). The predicted abundance of giant octopus was highest along the EBS shelf break and upper continental slope in depths around 300 m with northerly bottom currents and increasing bottom temperatures. In the AI, the covariate contributing the most to the final SDM EFH map for all life stages combined was presence of sponges, though a variety of other covariates contributed such as bottom depth, geographic position, bottom temperature, currents, and tidal maximum (Harris et al.

2022). Predicted abundance was high in areas with moderate depth and in patches near Atka, Adak, and the Rat islands.

| Stage - EFH Level | Duration or Age | Diet/Prey | Season/ Time | Location | Water Column | Bottom Type | Oceano- graphic Features | Other |
|--|--|------------------------------------|------------------------|-----------------------------|-----------------|-----------------|--------------------------------|--------------------|
| Eggs | U (1–2 months?) | NA | spring– summer ? | U, ICS, MCS | P*,D | R, G? | U | euhaline waters |
| Pelagic/Se ttled Early juveniles | U | zooplankton | summer –fall? | U, ICS, MCS, OCS, USP | D, SD | U | U | euhaline waters |
| Subadults and Adults | 3–5 yrs for <i>E.dofleini,</i> 1–2 yrs for other species | crustaceans , mollusks, fish | all year | ICS, MCS, OCS, USP | D | R, G, S, MS? | U | euhaline waters |

Habitat and Biological Associations: Octopus dofleini, O. gilbertianus

D.9.4 Literature

- Akimushkin, I.I. 1963. Cephalopods of the seas of the U.S.S.R. Academy of Sciences of the U.S.S.R., Institute of Oceanology, Moscow. Translated from Russian by Israel Program for Scientific Translations, Jerusalem 1965. 223 p.
- Alaska Department of Fish and Game. 2004. Annual management report of the commercial and subsistence shellfish fisheries of the Aleutian Islands, Bering Sea, and the westward region's shellfish observer program, 2003. Regional Information Report No. 4K04-43
- Aydin, K., S. Gaichas, I. Ortiz, D. Kinzey, and N. Friday. 2008. A comparison of the Bering Sea, Gulf of Alaska, and Aleutian Islands large marine ecosystems through food web modeling. NOAA Tech Memo.
- Bowers, F.R., M. Schwenzfeier, K Herring, M Salmon, K Milani, J. Shaishnikoff, H. Barnhart, J. Alas, R. Burt, B. Baechler, and A. Buettner. 2010. Annual management report of the commercial and subsistence shellfish fisheries of the Aleutian Islands, Bering Sea, and the westward region's shellfish observer program, 2008/09. ADF&G Fishery Management Report No 10-24.
- Boyle, P. and P. RodhouseCephalopods: Ecology and Fisheries. Blackwell Publishing, Oxford, UK.
- Brewer, R.S. and B.L. Norcross. Long-term retention of internal elastomer tags in a wild population of North Pacific giant octopus (Enteroctopus dofleini), Fisheries Research 134-136: 17-20.
- Brewer, R.S. and B.L. Norcross. 2013. Seasonal changes in the sexual maturity and body condition of the North Pacific giant octopus (Enteroctopus dofleini).
- Caddy, J.F. 1979. Preliminary analysis of mortality, immigration, and emigration on Illex population on the Scotian Shelf. ICNAF Res. Doc. 79/VI/120, Ser. No. 5488.
- Caddy, J.F. 1983. The cephalopods: factors relevant to their population dynamics and to the assessment and management of stocks. Pages 416-452 In J.F. Caddy, ed. Advances in assessment of world cephalopod resources. FAO Fisheries Tech. Paper 231.
- Caddy, J.F. 2004. Current usage of fisheries indicators and reference points, and their potential application to management of fisheries for marine invertebrates. Can. J Fish. Aquat. Sci. 61:1307-1324.
- Caddy, J.F. and P.G. Rodhouse. 1998. Cephalopod and groundfish landings: evidence for ecological change in global fisheries? Rev. Fish Biology and Fisheries 8:431-444.
- Charnov e.L. and D. Berrigan. 1991. Evolution of life history parameters in animals with indeterminate growth, particularly fish. Evol. Ecol. 5:63-68.
- Conners, M. E., P. Munro, and S. Neidetcher. 2004. Pacific cod pot studies 2002-2003. AFSC Processed Report 2004-04. June 2004

- Conners, M.E., C. Conrath, and K. Aydin 2014. Octopus Complex in the Bering Sea and Aleutian Islands. In: Stock assessment and fishery evaluation report for the groundfish resources of the Bering Sea/Aleutian Islands regions. North Pac. Mgmt. Council, Anchorage, AK,
- Conners, M. E., C. L. Conrath, and R. Brewer. 2012. Field studies in support of stock assessment for the giant Pacific octopus Enteroctopus dofleini. NPRB Project 906 Final Report. North Pacific Research Board, Anchorage, AK.
- Conrath, C. and M. E. Conners. 2014, Aspects of the reproductive biology of the giant Pacific octopus, Enteroctopus dofleini, in the Gulf of Alaska. Fishery Bulletin 112(4):253-260.
- Fritz, L.W. 1996. Other species In Stock Assessment and Fishery Evaluation Report for the Groundfish Resources of the Bering Sea/Aleutian Islands Regions as Projected for 1997. North Pacific Fishery Management Council, 605 West 4th Avenue, Suite 306, Anchorage, AK 99501.
- Fritz, L. 1997. Summary of changes in the Bering Sea Aleutian Islands squid and other species assessment. (in) Stock assessment and fishery evaluation report for the groundfish resources of the Bering Sea/Aleutian Islands regions. N. Pacific Fish. Management Council, Anchorage, AK.
- Gabe, S.H. 1975. Reproduction in the Giant Octopus of the North Pacific, Octopus dofleini martini. Veliger 18 (2): 146-150.
- Gaichas, S. 2004. Other Species (in) Stock assessment and fishery evaluation report for the groundfish resources of the Bering Sea / Aleutian Islands regions. N. Pacific Fish. Management Council, Anchorage, AK.
- Harris, J., E. A. Laman, J. L. Pirtle, M. C. Siple, C. N. Rooper, T. P. Hurst, and C. L. Conrath. 2022. Advancing model-based essential fish habitat descriptions for North Pacific species in the Aleutian Islands. U.S. Dep. Commer., NOAA Tech. Memo. NMFS-AFSC-458, 406 p. https://doi.org/10.25923/ffnc-cg42
- Hatanaka, H. 1979. Studies on the fisheries biology of common octopus off the northwest coast of Africa. Bull Far Seas Research Lab 17:13-94.
- Hartwick, B. 1983. Octopus dofleini. In Cephalopod Life Cycles Vol. I. P.R. Boyle eds. 277-291.
- Hartwick, E.B., R.F. Ambrose, and S.M.C. Robinson. 1984. Dynamics of shallow-water populations of *Octopus dofleini*. Mar. Biol. 82:65-72.
- Hartwick, E.B, and I. Barriga. 1997. Octopus dofleini: biology and fisheries in Canada (in) Lang, M. A. and F.G.
 Hochberg (eds.) (1997). Proceedings of the Workshop on the Fishery and market potential of octopus in California. Smithsonian Institutions: Washington. 192 p.
- Iverson, S.J., K.J. Frost, and S.L.C. Lang. 2002. Fat content and fatty acid composition of forage fish and invertebrates in Prince William Sound, Alaska: factors contributing to among and within species variability. Marine Ecol. Prog. Ser. 241:161-181.
- Kanamaru, S. 1964. The octopods off the coast of Rumoi and the biology of mizudako. Hokkaido Marine Research Centre Monthly Report 21(4&5):189-210.
- Kanamaru, S. and Y. Yamashita. 1967. The octopus mizudako. Part 1, Ch. 12. Investigations of the marine resources of Hokkaido and developments of the fishing industry, 1961 1965.
- Kubodera, T. 1991. Distribution and abundance of the early life stages of octopus, Octopus dofleini Wulker, 1910 in the North Pacific. 49(1-2) 235-243.
- Laman, E. A., J. L. Pirtle, J. Harris, M. C. Siple, C. N. Rooper, T. P. Hurst, and C. L. Conrath. 2022. Advancing model-based essential fish habitat descriptions for North Pacific species in the Bering Sea. U.S. Dep. Commer., NOAA Tech. Memo. NMFS-AFSC-459, 538 p. https://doi.org/10.25923/y5gc-nk42
- Laptikhovsky, V.V. 1999. Fecundity and reproductive strategy of three species of octopods from the Northwest Bering Sea. Russian Journal of Marine Biology 25: 342-346.
- Laptikhovsky, V. Fecundity, egg masses and hatchlings of Benthoctopus spp. (Octopodidae) in Falkland waters. J.Biol. Ass. U.K. 81: 267-270.
- Livingston, P.L., Aydin, K.Y., J. Boldt., S. Gaichas, J. Ianelli, J. Jurado-Molina, and I. Ortiz. 2003. Ecosystem Assessment of the Bering Sea/Aleutian Islands and Gulf of Alaska Management Regions. In: Stock assessment and fishery evaluation report for the groundfish resources or the Bering Sea/Aleutian Islands regions. North. Pac. Fish. Mgmt. Council, Anchorage, AK.
- Merrick, R.L., M.K. Chumbley, and G.V. Byrd, 1997. Diet diversity of Steller sea lions (*Eumetpias jubatus*) and their population decline in Alaska: a potential relationship. Can J. Fish. Aquat. Sci. 54: 1342-1348.

Mottet, M. G. 1975. The fishery biology of *Octopus dofleini*. Washington Department of Fisheries Technical Report No. 16, 39 pp.

National Research Council. 1998. Improving fish stock assessments. National Academy Press, Washington, D.C.

Nesis, K.N. 1987. Cephalopods of the world. TFH Publications, Neptune City, NJ, USA. 351 pp.

- Osako, M. and. Murata. 1983. Stock assessment of cephalopod resources in the northwestern Pacific. Pages55-144 In J.F. Caddy, ed. Advances in assessment of world cephalopod resources. FAO Fisheries Tech. Paper 231.
- Paust, B.C. 1988. Fishing for octopus, a guide for commercial fishermen. Alaska Sea Grant Report No. 88-3, 48 pp.
- Paust, B.C. 1997. Octopus dofleini: Commercial fishery in Alaska (in) Lang, M. A. and F.G. Hochberg (eds.) (1997). Proceedings of the Workshop on the Fishery and market potential of octopus in California. Smithsonian Institutions: Washington. 192 p.
- Perez, M. 1990. Review of marine mammal population and prey information for Bering Sea ecosystem studies. U.S. Dep. Commerce, NOAA Tech. Memo. NMFS F/NWC-186, 81 p.
- Perry, R.I., C.J. Walters, and J.A. Boutillier. 1999. A framework for providing scientific advice for the management of new and developing invertebrate fisheries. Rev. Fish Biology and Fisheries 9:125-150.
- Punt, A.E. 1995. The performance of a production-model management procedure. Fish. Res. 21:349-374.
- Rikhter, V.A. and V.N. Efanov, 1976. On one of the approaches to estimation of natural mortality of fish populations. ICNAF Res.Doc., 79/VI/8, 12p.
- Robinson, S.M.C. 1983.Growth of the Giant Pacific octopus, Octopus dofleini martini on the west coast of British Columbia. MSc thesis, Simon Fraser University.
- Robinson, S.M.C. and E.B. Hartwick. 1986. Analysis of growth based on tag-recapture of the Giant Pacific octopus Octopus dofleini martini. Journal of Zoology 209: 559-572.
- Rooper, C.F.E., M.J. Sweeny, and C.E. Nauen. 1984. FAO Species catalogue vol. 3 cephalopods of the world. FAO Fisheries Synopsis No. 125, Vol. 3.
- Sagalkin, N.H. and K Spalinger. Annual management report of the commercial and subsistence shellfish fisheries in the Kodiak, Chignik, and Alaska Peninsula areas, 2010. ADF&G Fishery Management Report No. 11-43.
- Sato, K. 1996. Survey of sexual maturation in Octopus dofleini in the coastal waters off Cape Shiriya, Shimokita Peninsula, Aomori Prefecture. Nippon Suisan Gakkaishi 62(3): 355-360.
- Sato, R. and H. Hatanaka. 1983. A review of assessment of Japanese distant-water fisheries for cephalopods. Pages 145-203 In J.F. Caddy, ed. Advances in assessment of world cephalopod resources. FAO Fisheries Tech. Paper 231.
- Scheel, D. 2002. Characteristics of habitats used by *Enteroctopus dofleini* in Prince William Sound and Cook Inlet, Alaska. Marine Ecology 23(3):185-206.
- Sinclair, E.H. and T.K. Zeppelin. 2002. Seasonal and spatial differences in diet in the western stock of Steller sea lions (*Eumetopias jubatus*). J Mammology 83:973-990.
- Toussaint, R.K., D. Scheel, G.K. Sage, and S.L. Talbot. 2012. Nuclear and mitochondrial markers reveal evidence for genetically segregated cryptic speciation in giant Pacific octopuses from Prince William Sound, Alaska. Conservation Genetics. Online First: DOI 10.1007/s10592-012-0392-4.
- Villanueva, R. 1992. Continuous spawning in the cirrate octopods Opisthoteuthis agassizii and O. vossi: features of sexual maturation defining a reproductive strategy in cephalopods. Marine Biology 114: 265-275.
- Voight, J.R. 2004. Hatchlings of the deep-sea Graneledone boreopacifica are the largest and most advanced known. Journal of Molluscan Studies 70: 400-402.
- Voight, J.R. and K.A. Feldheim. 2009. Microsatellite inheritance and multiple paternity in the deep-sea octopus, Graneledone boreopacifica (Mollusca: Cephalopoda). Invertebrate Biology 128:26-30.
- Voight, J. R. and A. J. Grehan. 2000. Egg brooding by deep-sea octopuses in the North Pacific Ocean. Biological Bulletin 198: 94–100.
- Wakabayashi, K, R.G. Bakkala, and M. S. Alton. 1985. Methods of the U.S.-Japan demersal trawl surveys (in) R.G. Bakkala and K. Wakabayashi (eds.), Results of cooperative U.S. - Japan groundfish investigations in the Bering Sea during May - August 1979. International North Pacific Fisheries Commission Bulletin 44.

- Walters, G. E. Report to the fishing industry on the results of the 2004 Eastern Bering Sea Groundfish Survey. AFSC Process Report 2005-03. Feb 2005.
- Wilson, J.R. and A.H. Gorham. 1982. Alaska underutilized species Volume II: Octopus. Alaska Sea Grant Report 82-3. May 1982. 64 p.
- Yang, M.S. 1993. Food habits of the commercially important groundfishes in the Gulf of Alaska in 1990. U.S. Dep. Commerce, NOAA Tech. Memo. NMFS-AFSC-22, 150 p.
- Young, R.E. 2008. Japetella diaphana (Hoyle 1885). Version 28 April 2008 (under construction). http://tolweb.org/Japetella_diaphana/20224/2008.04.28 in the Tree of Life Web Project, http://tolweb.org/
- Young, R.E., and M. Vecchione. 1999. Morphological observations on a hatchling and a paralarva of the vampire squid, *Vampyroteuthis infernalis* Chun (Mollusca: Cephalopoda). Proceedings of the Biological Society of Washington 112:661-666.

D.10 Other Flatfish complex

The Other flatfish complex includes:

Butter sole, Deepsea sole, Dover sole, English sole, Longhead dab, Rex sole, Sakhalin sole, Southern rock sole, and Starry flounder.

Species Complex Summary

The other flatfish stock complex in the BSAI (Conners et al. 2016, Wilderbuer and Nichol 2015) represents eight flatfish species (butter sole, deepsea sole, Dover sole, longhead dab, rex sole, Sakhalin sole, and starry flounder). Species in this complex are commonly found over the inner shelf on the eastern margin of the EBS and along the Alaska Peninsula, as well as in association with the shelf break and outer shelf domain. In the Bering Sea region, starry flounder is the most abundant species, but it is largely absent from the AI. In contrast, rex sole is the most common species in this complex in the AI, and it constitutes a majority of the "other flatfish" catch. Rex sole and southern rock sole are typically caught in the eastern AI and can appear in very high densitities, whereas Dover sole is primarily caught in deeper water and further west, and rarely more than a few fish at at time. Because of these traits, EFH maps for the complex tend to favor the more numerous species.

Literature

- Conners, M. E., T. K. Wilderbuer, and D. G. Nichol. 2016. Assessment of the Other Flatfish Stock Complex in the Bering Sea and Aleutian Islands. In: Stock Assessment and Fishery Evaluation Report for the Groundfish Resources of the Bering Sea and Aleutian Islands. North Pacific Fishery Management Council, 1007 West Third, Suite 400, Anchorage, AK 99501-2252.
- Wilderbuer, T. K., and D. G. Nichol. 2015. Assessment of Alaska Plaice in the Bering Sea and Aleutian Islands. In: Stock Assessment and Fishery Evaluation Report for the Groundfish Resources of the Bering Sea/Aleutian Islands Regions. North Pacific Fishery Management Council, 1007 West Third, Suite 400, Anchorage, AK 99501-2252.

D.10.1 Butter sole (Isopsetta isolepis)

D.10.1.1 Life History and General Distribution

Butter sole (*Isopsetta isolepis*) range from the southeastern Bering Sea and Aleutian Islands at Amchitka Island to southern California over soft bottom habitats in relatively shallow (< 150 m) water (Mecklenburg et al. 2002). In EBS RACE-GAP summer bottom trawl surveys, butter sole are not uncommon in catches from southeastern Bristol Bay and have been collected as far north as the waters around St. Matthew Island. There is no directed fishery for butter sole in the EBS and they are managed in the "other flatfishes" stock complex (Wilderbuer and Nichol 2015). Length-based definitions of ontogenetic stages of butter sole were not available so all life stages collected are modeled in composite for EFH of this species.

D.10.1.2 Relevant Trophic Information

There is insufficient information on butter sole predator or prey relationships.

D.10.1.3 Habitat and Biological Associations

<u>Subadults/Adults</u>: The covariates contributing the most to the final SDM EFH map for this life stage were geographic position, bottom currents, bottom temperature, and sediment size (Laman et al. 2022). The predicted abundance of butter sole was highest along the Alaska Peninsula at depths of 200 m and in areas with warm temperatures or fine sediments.

D.10.1.4 Literature

- Laman, E. A., J. L. Pirtle, J. Harris, M. C. Siple, C. N. Rooper, T. P. Hurst, and C. L. Conrath. 2022. Advancing model-based essential fish habitat descriptions for North Pacific species in the Bering Sea. U.S. Dep. Commer., NOAA Tech. Memo. NMFS-AFSC-459, 538 p. https://doi.org/10.25923/y5gc-nk42
- Mecklenburg, C.W., T.A. Mecklenburg, and L.K. Thorsteinson. 2002. Fishes of Alaska. Bethesda, MD: American Fisheries Society.
- Wilderbuer, T. K., and D. G. Nichol. 2015. Assessment of Alaska Plaice in the Bering Sea and Aleutian Islands. In: Stock Assessment and Fishery Evaluation Report for the Groundfish Resources of the Bering Sea/Aleutian Islands Regions. North Pacific Fishery Management Council, 1007 West Third, Suite 400, Anchorage, AK 99501-2252.

D.10.2 Deepsea sole (Embassichthys bathybius)

D.10.2.1 Life History and General Distribution

Deepsea sole (*Embassichthys bathybius*) is a deep-dwelling (320–1433 m) flatfish species ranging from Japan to southern California and the Bering Sea and reaches a maximum length of 470 mm F.L (Mecklenberg et al. 2002). In RACE-GAP EBS summer bottom trawl surveys, they occur only on the upper continental slope in depths greater than 500 m. Little is known of their biology and life history (Orlov and Tokranov 2007) and they are uncommon in RACE-GAP bottom trawl catches. There is no directed fishery for deepsea sole in the EBS and they are managed in composite in the "other flatfishes" stock complex in the BSAI (Wilderbuer and Nichol 2015).

D.10.2.2 Relevant Trophic Information

There is insufficient information on deepsea sole predator or prey relationships.

D.10.2.3 Habitat and Biological Associations

<u>Adults</u>: The covariates contributing the most to the final SDM EFH map for this life stage in the EBS were bottom depth and currents (i.e., ROMS bottom current and variability) (Laman et al. 2022). The predicted abundance of deepsea sole was highest at around 600 m depth on the continental slope with moderately variable northerly bottom currents.

D.10.2.4 Literature

- Laman, E. A., J. L. Pirtle, J. Harris, M. C. Siple, C. N. Rooper, T. P. Hurst, and C. L. Conrath. 2022. Advancing model-based essential fish habitat descriptions for North Pacific species in the Bering Sea. U.S. Dep. Commer., NOAA Tech. Memo. NMFS-AFSC-459, 538 p. https://doi.org/10.25923/y5gc-nk42
- Mecklenburg, C.W., T.A. Mecklenburg, and L.K. Thorsteinson. 2002. Fishes of Alaska. Bethesda, MD: American Fisheries Society.
- Orlov, A. M., and A. M. Tokranov. 2007. Distribution and some biological features of four poorly studied deep benthic flatfishes (Pleuronectiformes: Pleuronectidae) in the Northwestern Pacific Ocean. Raffles Bull. Zoo. Suppl. No. 14:221-235.
- Wilderbuer, T. K., and D. G. Nichol. 2015. Assessment of Alaska Plaice in the Bering Sea and Aleutian Islands. In: Stock Assessment and Fishery Evaluation Report for the Groundfish Resources of the Bering Sea/Aleutian Islands Regions. North Pacific Fishery Management Council, 1007 West Third, Suite 400, Anchorage, AK 99501-2252.

D.10.3 Dover sole (Microstomus pacificus)

D.10.3.1 Life History and General Distribution

Dover sole are distributed in deep waters of the continental shelf and upper slope from northern Baja California to the Bering Sea and the western Aleutian Islands (Hart 1973, Miller and Lea 1972), and exhibit a widespread distribution throughout the Gulf of Alaska. Adults are demersal and are mostly found in water deeper than 300 meters. The spawning period off Oregon is reported to range from January through May (Hunter et al. 1992). Spawning in the Gulf of Alaska has been observed from January through August, with a peak period in May (Hirschberger and Smith 1983). Eggs have been collected in neuston and bongo nets in the summer, east of Kodiak Island (Kendall and Dunn 1985), but the duration of the incubation period is unknown. Larvae were captured in bongo nets only in summer over mid-shelf and slope areas (Kendall and Dunn 1985). The age or size at metamorphosis is unknown but the pelagic larval period is known to be protracted and may last as long as two years (Markle et al. 1992). Pelagic postlarvae as large as 48 mm have been reported and the young may still be pelagic at 100 mm (Hart 1973). Dover sole are batch spawners and Hunter et al. (1992) concluded that the average 1 kg female spawns its 83,000 advanced volked oocytes in about nine batches. Maturity studies from Oregon indicate that females were 50 percent mature at 330 mm total length. Juveniles less than 250 mm are rarely found with the adult population from bottom trawl surveys (Martin and Clausen 1995). The natural mortality rate used in recent stock assessments is 0.2 (Turnock et al. 1996).

D.10.3.2 Relevant Trophic Information

Groundfish predators include Pacific cod and most likely arrowtooth flounder.

D.10.3.3 Habitat and Biological Associations

Larvae: Planktonic larvae for up to 2 years until metamorphosis occurs

Early Juveniles: Early juvenile distribution is unknown.

<u>Subadults</u>: In the EBS, the covariates contributing the most to the final SDM EFH map for this life stage were geographic position, bottom depth, and sediment size (Laman et al. 2022). Subadult Dover sole

abundance was predicted over the middle and outer shelf domains of the southern EBS, extending into the Bering Canyon and on to the continental slope at depths around 400 m with coarser bottom sediments and low bottom currents. In the AI, the covariates contributing the most to the final SDM EFH map for this life stage were geographic position, bottom depth, and current vector (Harris et al. 2022). Predicted abundance was highest around Petrel Bank.

<u>Adults</u>: Winter and spring spawning and summer feeding on soft substrates (combination of sand and mud) of the continental shelf and upper slope. Shallower summer distribution mainly on the middle to outer portion of the shelf and upper slope, feeding mainly on polychaete, annelids, crustaceans, and molluscs (Livingston and Goiney 1983). In the EBS, the covariates contributing the most to the final SDM EFH map for this life stage were bottom depth, geographic position, and bottom currents (Laman et al. 2022). In the AI, the covariates contributing the most to the final SDM EFH map for this life stage were geographic position, bottom depth, and current (Harris et al. 2022). The ensemble predicted higher abundance around Petrel Bank, and higher abundance with increasing depth and in places with variable, southerly bottom currents.

| Stage - EFH Level | Duration or Age | Diet/Prey | Season/ Time | Location | Water Column | Bottom Type | Oceano - graphic Feature s | Other |
|-------------------------|------------------|--|--|--------------------------|-----------------|----------------|--|-------|
| Eggs | | NA | spring summer | ICS? MCS, OCS, UCS | Ρ | | | |
| Larvae | up to 2 years | U phyto/ zooplankton? | all year | ICS? MCS, OCS, UCS | Ρ | | | |
| Early Juveniles | to 3 years | polychaetes amphipods annelids | all year | MCS? ICS? | D | S, M | | |
| Subadults | 3–5 years | polychaetes amphipods annelids | all year | MCS? ICS? | D | S, M | | |
| Adults | 5+ years | polychaetes amphipods annelids molluscs | spawning Jan–August non- spawning July–Jan | MCS, OCS, UCS | D | S, M | | |

Habitat and Biological Associations: Dover sole

D.10.3.4 Literature

- Auster, P.J., Malatesta, R.J., Langton, R.W., L. Watling, P.C. Valentine, C.S. Donaldson, E.W. Langton, A.N. Shepard, and I.G. Babb. 1996. The impacts of mobile fishing gear on seafloor habitats in the Gulf of Maine (Northwest Atlantic): Implications for conservation of fish populations. Rev. in Fish. Sci. 4(2): 185-202.
- Harris, J., E. A. Laman, J. L. Pirtle, M. C. Siple, C. N. Rooper, T. P. Hurst, and C. L. Conrath. 2022. Advancing model-based essential fish habitat descriptions for North Pacific species in the Aleutian Islands. U.S. Dep. Commer., NOAA Tech. Memo. NMFS-AFSC-458, 406 p. https://doi.org/10.25923/ffnc-cg42

Hart, J.L. 1973. Pacific fishes of Canada. Fish. Res. Board Canada, Bull. No. 180. 740 p.

- Hunter, J.R., B.J. Macewicz, N.C. Lo and C.A. Kimbrell. 1992. Fecundity, spawning, and maturity of female Dove sole *Microstomus pacificus*, with an evaluation of assumptions and precision. Fish. Bull. 90:101-128(1992).
- Hirschberger, W.A. and G.B. Smith. 1983. Spawning of twelve groundfish species in the Alaska and Pacific coast regions. 50 p. NOAA Tech. Mem. NMFS F/NWC-44. U.S. Dep. Commer., NOAA, Natl. Mar. Fish. Serv.

- Kendall, A.W. Jr. and J.R. Dunn. 1985. Ichthyoplankton of the continental shelf near Kodiak Island, Alaska. NOAA Tech. Rep. NMFS 20, U.S. Dep. Commer, NOAA, Natl. Mar. Fish. Serv.
- Laman, E. A., J. L. Pirtle, J. Harris, M. C. Siple, C. N. Rooper, T. P. Hurst, and C. L. Conrath. 2022. Advancing model-based essential fish habitat descriptions for North Pacific species in the Bering Sea. U.S. Dep. Commer., NOAA Tech. Memo. NMFS-AFSC-459, 538 p. https://doi.org/10.25923/y5gc-nk42
- Livingston, P.A. and B.J. Goiney, Jr. 1983. Food habits literature of North Pacific marine fishes: a review and selected bibliography. NOAA Tech. Mem. NMFS F/NWC-54, U.S. Dep. Commer., NOAA, Natl. Mar. Fish. Serv.
- Markle, D.F., Harris, P, and Toole, C. 1992. Metamorphosis and an overview of early-life-history stages in Dover sole *Microstomus pacificus*. Fish. Bull. 90:285-301.
- Martin, M.H. and D.M. Clausen. 1995. Data report: 1993 Gulf of Alaska Bottom Trawl Survey. U.S. Dept. Commer., NOAA, Natl. Mar. Fish. Serv., NOAA Tech. Mem. NMFS-AFSC-59, 217 p.
- Miller, D.J. and R.N. Lea. 1972. Guide to the coastal marine fishes of California. Calif. Dept. Fish. Game, Fish. Bull. 157, 235 p.
- Turnock, B.J., T.K. Wilderbuer and E.S. Brown. 1996. Flatfish. In Stock assessment and fishery evaluation Report for the groundfish resources of the Gulf of Alaska. p 279-290. North Pacific Fishery Management Council, 605 West 4th Ave., Suite 306, Anchorage, AK 99501.
- Wilderbuer, T. K., D. G. Nichol and P. D. Spencer. 2010. Other flatfish. In Stock Assessment and Fishery Evaluation Report for the groundfish resources of the Eastern Bering Sea and Aleutian Islands. Compiled by the Plan Team for the fishery resources of the Bering Sea and Aleutian Islands. North Pacific Fisheries Management Council, Anchorage, AK.

D.10.4 English sole (Parophrys vetulus)

D.10.4.1 Life History and General Distribution

English sole (*Parophrys vetulus*) is a moderately-sized flatfish that reaches an adult size of up to 630 mm FL in RACE-GAP bottom trawl surveys. It is found from the central AI to Baja California and in the Bering Sea (Hart 1973). Little is known about English sole life history in Alaska, but along the coasts of Oregon and Washington, the spawning season lasts from September to April (Krygier and Pearcy 1986), and juveniles spend their first year in nursery areas near estuaries before eventually spreading out along the coast (Gunderson et al. 1990). No settled early juveniles (< 140 mm FL; Yeung and Cooper 2020) and very few subadults (< 230 mm FL; L_{50} ; Sampson and Al-Jufaily 1998) were captured in the AI bottom trawl survey, and only adults had sufficient data to construct a species distribution model. In the BSAI region, English sole are managed as part of the Other Flatfish stock complex and do not receive a species-specific fishing target (Monnahan 2020).

D.10.4.2 Relevant Trophic Information

There is insufficient information on English sole predator or prey relationships.

D.10.4.3 Habitat and Biological Associations

<u>Adults</u>: The small number of English sole catches in the AI are almost all near shore around Unalaska Island, making presence easy to predict. It is hard to say if this distribution pattern should be expected to be consistent over time with so few occurrences, however. The covariates contributing the most to the final SDM EFH map for this life stage were weak currents, weak tides, shallow water, and warm temperatures (Harris et al. 2022). Predicted abundance is highest near shore around Unalaska and Umnak Islands, and low below 100 m depth. Predicted encounter probabilities for adult English sole were high in a few places near Unalaska Island and zero over most of the AI region.

D.10.4.4 Literature

- Gunderson, D. R., D. A. Armstrong, Y. B. Shi, and R. A. McConnaughey. 1990. Patterns of estuarine use by juvenile English sole (*Parophrys vetulus*) and Dungeness crab (*Cancer magister*). Estuaries 13(1):59-71.
- Harris, J., E. A. Laman, J. L. Pirtle, M. C. Siple, C. N. Rooper, T. P. Hurst, and C. L. Conrath. 2022. Advancing model-based essential fish habitat descriptions for North Pacific species in the Aleutian Islands. U.S. Dep. Commer., NOAA Tech. Memo. NMFS-AFSC-458, 406 p. https://doi.org/10.25923/ffnc-cg42
- Hart, J. L. 1973. Pacific Fishes of Canada. Canadian Government Publishing Centre, Supply and Services Canada, Ottawa, Canada KIA OS9
- Krygier, E. E. and W. G. Pearcy. 1986. The role of estuarine and offshore nursery areas for young English sole, *Parophrys vetulus* Girard, of Oregon. Fish. Bull., U.S. 84(1):119-132.
- Monnahan, C. C. 2020. Assessment of the other flatfish stock complex in the Bering Sea and Aleutian Islands, 22 p. In Stock Assessment and Fishery Evaluation Report for the Groundfish Resources of the Bering Sea/Aleutian Islands Regions. North Pacific Fishery Management Council 1007 West Third, Suite 400 Anchorage, AK 99501.
- Sampson, D. B., and S. M. Al-Jufaily. 1999. Geographic variation in the maturity and growth schedules of English sole along the U.S. West Coast. J. Fish Biol. 54:1–17. <u>https://doi.org/10.1006/jfbi.1998.0841</u>.
- Yeung, C., and D. W. Cooper, 2020. Contrasting the variability in spatial distribution of two juvenile flatfishes in relation to thermal stanzas in the eastern Bering Sea. ICES J. Mar. Sci. 77(3):953-963.

D.10.5 Longhead dab (Limanda proboscidea)

D.10.5.1 Life History and General Distribution

Longhead dab (*Limanda proboscidea*) range from the Beaufort Sea off Point Barrow to the Sea of Okhotsk and into Bristol Bay north of Unimak Pass over soft bottom habitats in waters shallower than 100 m (Mecklenburg et al. 2002). They reach a reported maximum length of 410 mm and their life history is not well described. Length at maturity has not been reported for longhead dabs so for this species collected from RACE-GAP summer bottom trawl surveys they are modeled as a single, combined life stage. Longhead dabs are managed in aggregate as part of the BSAI "other flatfish" stock complex (Conners et al. 2017).

D.10.5.2 Relevant Trophic Information

There is insufficient information on longhead dab predator or prey relationships.

D.10.5.3 Habitat and Biological Associations

<u>Adults</u>: The covariate contributing the most to the final SDM EFH map for this life stage in the EBS was geographic position alone (Laman et al. 2022). Abundance of longhead dab was predicted to be highest on the inner shelf from Nunivak Island south into Bristol Bay at depths shallower than 300 m in bottom water temperatures around 3°C.

D.10.5.4 Literature

- Conners, M. E., T. K. Wilderbuer, and D. G. Nichol. 2017. Assessment of the Other Flatfish Stock Complex in the Bering Sea and Aleutian Islands. In: Stock Assessment and Fishery Evaluation Report for the Groundfish Resources of the Bering Sea and Aleutian Islands. North Pacific Fishery Management Council, 1007 West Third, Suite 400, Anchorage, AK 99501-2252.
- Laman, E. A., J. L. Pirtle, J. Harris, M. C. Siple, C. N. Rooper, T. P. Hurst, and C. L. Conrath. 2022. Advancing model-based essential fish habitat descriptions for North Pacific species in the Bering Sea. U.S. Dep. Commer., NOAA Tech. Memo. NMFS-AFSC-459, 538 p. https://doi.org/10.25923/y5gc-nk42
- Mecklenburg, C.W., T.A. Mecklenburg, and L.K. Thorsteinson. 2002. Fishes of Alaska. Bethesda, MD: American Fisheries Society.

D.10.6 Rex Sole (Glyptocephalus zachirus)

D.10.6.1 Life History and General Distribution

Rex sole (*Glyptocephalus zachirus*) are distributed from Baja California to the Bering Sea and western Aleutian Islands (Hart 1973, Miller and Lea 1972), and are widely distributed throughout the Gulf of Alaska. Adults exhibit a benthic lifestyle and are generally found in water deeper than 300 meters. From over-winter grounds near the shelf margins, adults begin a migration onto the mid- and outer continental shelf in April or May each year. The spawning period off Oregon is reported to range from January through June with a peak in March and April (Hosie and Horton 1977). Spawning in the Gulf of Alaska was observed from February through July, with a peak period in April and May (Hirschberger and Smith 1983). Eggs have been collected in neuston and bongo nets mainly in the summer, east of Kodiak Island (Kendall and Dunn 1985), but the duration of the incubation period is unknown. Larvae were captured in bongo nets only in summer over midshelf and slope areas (Kendall and Dunn 1985). Fecundity estimates from samples collected off the Oregon coast ranged from 3,900 to 238,100 ova for fish 240 to 590 mm (Hosie and Horton 1977). The age or size at metamorphosis is unknown. Maturity studies from Oregon indicate that males were 50 percent mature at 160 mm and females at 240 mm. Abookire (2006) estimated the female length at 50 percent maturity from Gulf of Alaska samples at 350 mm and 5.6 years. Juveniles less than 150 mm are rarely found with the adult population. The natural mortality rate used in recent stock assessments is 0.17 (Wilderbuer et al. 2010).

The approximate upper size limit of juvenile fish is 150 mm for males and 230 mm for females.

D.10.6.2 Relevant Trophic Information

Groundfish predators include Pacific cod and most likely arrowtooth flounder. Adult rex sole feed mainly on polychaete, amphipods, euphausids and snow crabs.

D.10.6.3 Habitat and Biological Associations

Larvae: Planktonic larvae for an unknown time period (at least 8 months from October through May) until metamorphosis occurs.

<u>Settled Early Juveniles</u>: The covariates contributing the most to the final SDM EFH map for this life stage were geographic position, bottom depth, tidal maximum, and pennatulacean (Laman et al. 2022). Settled early juvenile rex sole were predicted over the outer EBS shelf domain near the shelf break in shallower depths.

<u>Subadults</u>: In the EBS, the covariates contributing the most to the final SDM EFH map for this life stage were geographic position, bottom depth, ROMS bottom current, and bottom temperature (Laman et al. 2022), where ensemble-predicted subadult rex sole abundance was highest along the EBS shelf break in depths around 300 m with northeasterly bottom currents and bottom temperatures around 4°C. In the AI, the covariates contributing the most to the final SDM EFH map for this life stage were geographic position and bottom depth (Harris et al. 2022). Abundance was predicted to be higher at more eastern longitudes, at depths between 150 and 300 m, in weak currents, and at a low tidal maximum.

<u>Adults</u>: Spring spawning and summer feeding on a combination of sand, mud and gravel substrates of the continental shelf. Widespread distribution mainly on the middle and outer portion of the shelf. In the EBS, the covariates contributing the most to the final SDM EFH map for this life stage were Geographic position, bottom depth, and ROMS bottom currents (Laman et al. 2022). Predicted adult rex sole abundance was highest over the outer EBS shelf domain at the head of the Bering Canyon and northward focused on the shelf break in depths around 350 m with northerly bottom currents. In the AI, the covariates contributing the most to the final SDM EFH map for this life stage were geographic position and bottom depth, though current, tidal maximum, and slope aspect were also important (Harris et al.

2023). Like subadults, adult rex sole are predicted to be abundant in the eastern AI and are associated with areas with weak bottom currents and deeper habitats, with high abundances south of Unalaska Island.

| Stage - EFH Level | Duration or Age | Diet/Prey | Season/ Time | Location | Water Column | Bottom Type | Oceano- graphic Features | Other |
|---|-----------------|---|--|-------------------------------------|-----------------|----------------|--------------------------------|-------|
| Eggs | | NA | Feb–May | ICS? MCS, OCS | Р | | | |
| Larvae | U | U phyto/zoo plankton? | spring summer | ICS? MCS, OCS | Ρ | | | |
| Settled Early Juveniles /Subadult s | 2 years | polychaete amphipods euphausiids Tanner crab | all year | MCS, ICS, OCS | D | G, S, M | | |
| Adults | 2+ years | polychaete amphipods euphausiids Tanner crab | spawning Feb–May non-spawning May–January | MCS, OCS USP MCS, OCS, USP | D | G, S, M | | |

D.10.6.4 Literature

- Abookire, A.A. 2006. Reproductive biology, spawning season, and growth of female rex sole (*Glyptocephalus zachirus*) in the Gulf of Alaska. Fish. Bull. 104: 350-359.
- Auster, P.J., Malatesta, R.J., Langton, R.W., L. Watling, P.C. Valentine, C.S. Donaldson, E.W. Langton, A.N. Shepard, and I.G. Babb. 1996. The impacts of mobile fishing gear on seafloor habitats in the Gulf of Maine (Northwest Atlantic): Implications for conservation of fish populations. Rev. in Fish. Sci. 4(2): 185-202.
- Harris, J., E. A. Laman, J. L. Pirtle, M. C. Siple, C. N. Rooper, T. P. Hurst, and C. L. Conrath. 2022. Advancing model-based essential fish habitat descriptions for North Pacific species in the Aleutian Islands. U.S. Dep. Commer., NOAA Tech. Memo. NMFS-AFSC-458, 406 p. https://doi.org/10.25923/ffnc-cg42
- Hart, J.L. 1973. Pacific fishes of Canada. Fish. Res. Board Canada, Bull. No. 180. 740 p.
- Hosie, M.J. and H.F. Horton. 1977. Biology of the rex sole, *Glyptocephalus zachirus*, in waters off Oregon. Fish. Bull. Vol. 75, No. 1, 1977, p. 51-60.
- Hirschberger, W.A. and G.B. Smith. 1983. Spawning of twelve groundfish species in the Alaska and Pacific coast regions. 50 p. NOAA Tech. Mem. NMFS F/NWC-44. U.S. Dep. Commer., NOAA, Natl. Mar. Fish. Serv.
- Kendall, A.W. Jr. and J.R. Dunn. 1985. Ichthyoplankton of the continental shelf near Kodiak Island, Alaska. NOAA Tech. Rep. NMFS 20, U.S. Dep. Commer, NOAA, Natl. Mar. Fish. Serv.
- Laman, E. A., J. L. Pirtle, J. Harris, M. C. Siple, C. N. Rooper, T. P. Hurst, and C. L. Conrath. 2022. Advancing model-based essential fish habitat descriptions for North Pacific species in the Bering Sea. U.S. Dep. Commer., NOAA Tech. Memo. NMFS-AFSC-459, 538 p. https://doi.org/10.25923/y5gc-nk42
- Livingston, P.A. and B.J. Goiney, Jr. 1983. Food habits literature of North Pacific marine fishes: a review and selected bibliography. NOAA Tech. Mem. NMFS F/NWC-54, U.S. Dep. Commer., NOAA, Natl. Mar. Fish. Serv.

- Miller, D.J. and R.N. Lea. 1972. Guide to the coastal marine fishes of California. Calif. Dep. Fish. Game, Fish. Bull. 157, 235 p.
- Wilderbuer, T. K., D. G. Nichol and P. D. Spencer. 2010. Other flatfish. *In* Stock Assessment and Fishery Evaluation Report for the groundfish resources of the Eastern Bering Sea and Aleutian Islands. Compiled by the Plan Team for the fishery resources of the Bering Sea and Aleutian Islands. North Pacific Fisheries Management Council, Anchorage, AK.

D.10.7 Sakhalin sole (Limanda sakhalinensis)

D.10.7.1 Life History and General Distribution

Sakhalin sole (*Limanda sakhalinensis*) range from the Chukchi Sea to the southeastern Bering Sea and to Russia over soft bottom habitats in relatively shallow (<100 m) water (Mecklenburg et al. 2002) and their biology is not well known (Yusupov et al. 2020). In EBS RACE-GAP summer bottom trawl surveys, Sakhalin sole are primarily collected in the northern half of the survey area north of the Pribilof Islands in less than 200 m water. For this species we separated the subadult and adult life stages by the L₅₀ for females (196 mm) reported by Yusupov et al. (2020) in the northern Sea of Okhotsk. Sakhalin sole are managed in aggregate with the "other flatfish" stock complex in the BSAI (Conners et al. 2017) and are typically caught as bycatch in directed flatfish and Pacific cod fisheries.

D.10.7.2 Relevant Trophic Information

There is insufficient information on Sakhalin sole predator or prey relationships.

D.10.7.3 Habitat and Biological Associations

<u>Subadults</u>: Subadult Sakhalin sole are distributed from the central middle EBS shelf domain into the NBS and were most abundant in EBS RACE-GAP summer bottom trawl survey catches (1982–2019) to the southwest of St. Lawrence Island. The covariates contributing the most to the final SDM EFH map for this life stage were geographic position, bottom temperature, and tidal maximum (Laman et al. 2022). Abundance for this species life stage is predicted to be highest in the NBS south and west of St. Lawrence Island with decreasing bottom temperatures and tidal maxima. Encounter probabilities for subadult Sakhalin sole are highest around St. Lawrence Island in the NBS but are near zero in the remainder of the EBS study area.

<u>Adults</u>: Adult Sakhalin sole are primarily distributed in the NBS and are most abundant in EBS RACE-GAP summer bottom trawl survey catches (1982–2019) to the southwest of St. Lawrence Island. The covariates contributing the most to the final SDM EFH map for this life stage were geographic position, tidal maximum, current, and bottom depth (Laman et al. 2022). Abundance for this species life stage is predicted to be highest in the NBS southwest of St. Lawrence Island over a range of tidal maxima at depths around 150 m with bottom temperatures approaching 0°C. Encounter probabilities for adult Sakhalin sole are highest around St. Lawrence Island in the NBS but are near zero in the remainder of the EBS study area.

D.10.7.4 Literature

- Conners, M. E., T. K. Wilderbuer, and D. G. Nichol. 2017. Assessment of the Other Flatfish Stock Complex in the Bering Sea and Aleutian Islands. In: Stock Assessment and Fishery Evaluation Report for the Groundfish Resources of the Bering Sea and Aleutian Islands. North Pacific Fishery Management Council, 1007 West Third, Suite 400, Anchorage, AK 99501-2252.
- Laman, E. A., J. L. Pirtle, J. Harris, M. C. Siple, C. N. Rooper, T. P. Hurst, and C. L. Conrath. 2022. Advancing model-based essential fish habitat descriptions for North Pacific species in the Bering Sea. U.S. Dep. Commer., NOAA Tech. Memo. NMFS-AFSC-459, 538 p. https://doi.org/10.25923/y5gc-nk42
- Mecklenburg, C.W., T.A. Mecklenburg, and L.K. Thorsteinson. 2002. Fishes of Alaska. Bethesda, MD: American Fisheries Society.

Yusupov, R. R., E. A. Metelev, A. S. Sergeev, and V. S. Danilov. 2020. Age, growth, and maturation of Sakalin flounder *Limanda sakhalinensis* of the northern Sea of Okhotsk. IOP Conf. Ser.: Earth Environ. Sci. 548 082088.

D.10.8 Southern rock sole (Lepidopsetta bilineata)

D.10.8.1 Life History and General Distribution

Southern rock sole (*Lepidopsetta bilineata*) is found in coastal waters from the eastern Aleutian Islands to Baja California (Orr and Matarese 2000). The species is morphologically similar to northern rock sole (*L. polyxstra*) and the two were not routinely distinguished in groundfish surveys until 1996. There is broad overlap between the two species in the Gulf of Alaska and the eastern Aleutian Islands. Adults may grow to as much as 580 mm total length (Orr and Matarese 2000), and females become mature at approximately 300 mm T.L. Compared to northern rock sole, there has been comparatively little research specific to southern rock sole, and the species are often confounded in older literature. In the BSAI region, almost all catch of southern rock sole is from the eastern Aleutian Islands, and it is managed as a minor part of the much more numerous and commercially valuable northern rock sole stock (Wilderbuer & Nichol 2018).

D.10.8.2 Relevant Trophic Information

There is insufficient information on southern rock sole predator or prey relationships.

D.10.8.3 Habitat and Biological Associations

<u>Subadults</u>: The covariates contributing the most to the final SDM EFH map for this life stage were bottom depth and geographic position (Harris et al. 2022). In general, high abundance of subadults is predicted by shallow water, being further east, a rocky substrate, and relatively weak currents southwesterly currents. Predicted abundance is highest in the eastern Aleutian Islands, particularly around Unalaska Island.

<u>Adults</u>: The covariates contributing the most to the final SDM EFH map for this life stage were bottom depth and geographic position (Harris et al. 2022). Southern rock sole adults are predicted to be abundant in shallow water and in eastern areas. Similar to subadults, predicted abundance is highest in the eastern Aleutians Islands, particularly around Unalaska Island.

D.10.8.4 Literature

- Harris, J., E. A. Laman, J. L. Pirtle, M. C. Siple, C. N. Rooper, T. P. Hurst, and C. L. Conrath. 2022. Advancing model-based essential fish habitat descriptions for North Pacific species in the Aleutian Islands. U.S. Dep. Commer., NOAA Tech. Memo. NMFS-AFSC-458, 406 p. https://doi.org/10.25923/ffnc-cg42
- Orr, J. W., and A. C. Matarese. 2000. Revision of the genus Lepidopsetta Gill, 1862 (Teleostei: Pleuronectidae) based on larval and adult morphology, with a description of a new species from the North Pacific Ocean and Bering Sea. Fish. Bull., U.S. 98: 539-582.
- Wilderbuer, T. K., D. G. Nichol, and J. Ianelli. 2018. Assessment of the Yellowfin Sole Stock in the Bering Sea and Aleutian Islands. In: NPFMC 2018: Stock Assessment and Fishery Evaluation Report for the Groundfish Resources of the Bering Sea/Aleutian Islands Regions, North Pacific Fishery Management Council, 1007 West Third, Suite 400, Anchorage, AK 99501-2252.

D.10.9 Starry flounder (Platichthys stellatus)

D.10.9.1 Life History and General Distribution

Starry flounder (*Platichthys stellatus*) range from the Beaufort Sea to Southern California, typically over soft bottom habitats in relatively shallow (<100 m) water (Mecklenburg et al. 2002). In catches from EBS RACE-GAP summer bottom trawl surveys, starry flounder are typically caught over the inner domain of the EBS shelf from Bristol Bay to Norton Sound. This euryhaline species is capable of tolerating a wide

range of salinities and has been collected from marine to essentially freshwater environments (Orcutt 1950, Ralston 2005). Orcutt (1950) reported a settled early juvenile length range of 20–150 mm along with a reproductive maturity for female starry flounder in California at 3 years and 350 mm T.L. We used this length to separate subadult and adult starry flounder in our analyses. There were insufficient settled early juvenile starry flounder in EBS bottom trawl catches to parameterize an SDM for this life stage. This species is managed in aggregate with the "other flatfish" stock complex in the BSAI (Conners et al. 2017).

D.10.9.2 Relevant Trophic Information

There is insufficient information on southern starry flounder predator or prey relationships.

D.10.9.3 Habitat and Biological Associations

<u>Subadults</u>: Subadult starry flounder are distributed close to shore throughout the EBS inner shelf domain. The covariates contributing the most to the final SDM EFH map for this life stage were geographic position, bottom temperature, ROMS bottom current, sediment grain size, and curature (Laman et al. 2023). Abundance of subadult starry flounder is predicted to be highest in Norton Sound with warming bottom temperatures, northerly currents, finer sediment grain sizes, and little terrain curvature.

<u>Adults</u>: Adult starry flounder are primarily distributed along shore in the EBS over the inner shelf. The covariates contributing the most to the final SDM EFH map for this life stage were geographic position, bottom temperature, bottom depth, and sediment grain size (Laman et al. 2023). Adult starry flounder abundance is predicted to be highest in Norton Sound with increasing bottom temperatures and decreasing bottom depths over finer sediment grain sizes.

D.10.9.4 Literature

- Conners, M. E., T. K. Wilderbuer, and D. G. Nichol. 2017. Assessment of the Other Flatfish Stock Complex in the Bering Sea and Aleutian Islands. In: Stock Assessment and Fishery Evaluation Report for the Groundfish Resources of the Bering Sea and Aleutian Islands. North Pacific Fishery Management Council, 1007 West Third, Suite 400, Anchorage, AK 99501-2252.
- Laman, E. A., J. L. Pirtle, J. Harris, M. C. Siple, C. N. Rooper, T. P. Hurst, and C. L. Conrath. 2022. Advancing model-based essential fish habitat descriptions for North Pacific species in the Bering Sea. U.S. Dep. Commer., NOAA Tech. Memo. NMFS-AFSC-459, 538 p. https://doi.org/10.25923/y5gc-nk42
- Mecklenburg, C.W., T.A. Mecklenburg, and L.K. Thorsteinson. 2002. Fishes of Alaska. Bethesda, MD: American Fisheries Society.
- Orcutt, H. G. 1950. The Life History of the Starry Flounder *Platichthys stellatus* (Pallas). Calif. Dept. Fish Game Fish. Bull. No. 78: 64.

D.11 Other Rockfish complex

The Other Rockfish Complex includes:

Dusky rockfish, Harlequin rockfish, and Shortspine thornyhead.

Species Complex Summary

The "other rockfish stock complex" in the Bering Sea (Sullivan et al. 2020) is comprised of shortspine and longspine thornyheads (*Sebastolobus alascanus* and *S. altivelis*) and essentially all other rockfish species (Genus *Sebastes*) occuring in the region that are not Pacific ocean perch (*S. alutus*), northern rockfish (*S. polyspinis*), rougheye rockfish (*S. aleutianus*), the rougheye/blackspotted rockfish complex

(Conners et al. 2016), or shortraker rockfish (*S. borealis*). The other rockfishes in this stock complex are uncommon in the EBS but represent a broad geographic distribution (north of Zhemchug Canyon to the eastern and western Aleutian Islands) and range of depths (1–1,500 m; Love et al. 2002, Mecklenburg et al. 2002).

Literature

- Conners, M. E., T. K. Wilderbuer, and D. G. Nichol. 2016. Assessment of the Other Flatfish Stock Complex in the Bering Sea and Aleutian Islands. In: Stock Assessment and Fishery Evaluation Report for the Groundfish Resources of the Bering Sea and Aleutian Islands. North Pacific Fishery Management Council, 1007 West Third, Suite 400, Anchorage, AK 99501-2252.
- Love, M. S., M. Yoklavich, and L. Thorsteinson. 2002. The Rockfishes of the Northeast Pacific. University of California Press, Berkeley and Los Angeles.
- Mecklenburg, C.W., T.A. Mecklenburg, and L.K. Thorsteinson. 2002. Fishes of Alaska. Bethesda, MD: American Fisheries Society.
- Sullivan, J., I. Spies, P. Spencer, A. Kingham, T. Tenbrink, and W. Palsson. 2020. Assessment of the Other Rockfish Stock Complex in the Bering Sea/Aleutian Islands. In Stock Assessment and Fishery Evaluation Report for the Groundfish Resources of the Bering Sea and Aleutian Islands. North Pacific Fishery Management Council, 1007 West Third, Suite 400, Anchorage, AK 99501-2252.

D.11.1 Dusky rockfish (Sebastes variabilis)

D.1.1.1 Life History and General Distribution

In 2004, Orr and Blackburn described two distinct species that were being labeled as a single species (*Sebastes ciliatus*) with two color varieties: dark and light dusky rockfish. What was labeled as the light dusky rockfish is now considered to be a distinct species *Sebastes variabilis* and is commonly referred to as dusky rockfish. Dusky rockfish range from central Oregon through the North Pacific Ocean and Bering Sea in Alaska and Russia to Japan. The center of abundance for dusky rockfish appears to be the Gulf of Alaska (Reuter 1999). The species is much less abundant in the Aleutian Islands and Bering Sea (Reuter and Spencer 2002). Adult dusky rockfish have a very patchy distribution, and are usually found in large aggregations at specific localities of the outer continental shelf. These localities are often relatively shallow offshore banks. Because the fish are taken with bottom trawls, they are presumed to be mostly demersal. Whether they also have a pelagic distribution is unknown, but there is no evidence of a pelagic tendency based on the information available at present. Most of what is known about dusky rockfish is based on data collected during the summer months from the commercial fishery or in research surveys. Consequently, there is little information on seasonal movements or changes in distribution for this species.

Life history information on dusky rockfish is extremely sparse. The fish are assumed to be viviparous, as are other *Sebastes*, with internal fertilization and incubation of eggs. Observations during research surveys in the Gulf of Alaska suggest that parturition (larval release) occurs in the spring, and is probably completed by summer. Another, older source, however, lists parturition as occurring "after May." Pre-extrusion larvae have been described, but field-collected larvae cannot be identified to species at present. Length of the larval stage, and whether a pelagic juvenile stage occurs, are unknown. There is no information on habitat and abundance of young juveniles (less than 250 mm fork length), as catches of these have been virtually nil in research surveys. Even the occurrence of older juveniles has been very uncommon in surveys, except for one year. In this latter instance, older juveniles were found on the continental shelf, generally at locations inshore of the adult habitat.

Dusky rockfish is a slow growing species, with a low rate of natural mortality estimated at 0.09. However, it appears to be faster growing than many other rockfish species. Maximum age is 49 to 59 years. Dusky rockfish become mature (L_{50}) around 365 mm (Chilton et al. 2010). The approximate upper

size limit for juvenile fish is 470 mm for females; unknown for males, but presumed to be slightly smaller than for females based on what is commonly the case in other species of *Sebastes*.

D.11.1.1 Relevant Trophic Information

Although no comprehensive food study of dusky rockfish has been done, one smaller study in the Gulf of Alaska showed euphausiids to be the predominate food item of adults. Larvaceans, cephalopods, pandalid shrimp, and hermit crabs were also consumed.

Predators of dusky rockfish have not been documented, but likely include species that are known to consume rockfish in Alaska, such as Pacific halibut, sablefish, Pacific cod, and arrowtooth founder.

D.11.1.2 Habitat and Biological Associations

Eggs: Internal fertilization and live birth are common to Sebaastes sp. (Chilton 2010).

Settled Early Juveniles: No information known for small juveniles less than 250 mm fork length.

<u>Subadults</u>: Larger juveniles have been taken infrequently in bottom trawls at various localities of the continental shelf, usually inshore of the adult fishing grounds. The covariates contributing the most to the final SDM EFH map for this life stage were geographic position, bottom depth, and bottom currents (Harris et al. 2022). The associate with shallower depths and places with south to southeasterly currents in the eastern AI. Predicted abundance was highest around Unalaksa Island, though localized areas of high abundance are also predicted near Umnak and Amchitka Islands.

<u>Adults</u>: Commercial fishery and research survey data suggest that adult dusky rockfish are primarily found over reasonably flat, trawlable bottom of offshore banks of the outer continental shelf at depths of 75 to 200 m. Type of substrate in this habitat has not been documented. During submersible dives on the outer shelf (40 to 50 m) in the eastern Gulf, dusky rockfish were observed in association with rocky habitats and in areas with extensive sponge beds where adult dusky rockfishes were observed resting in large vase sponges (V. O'Connell, ADFG, personal communication). Generally, the fish appear to be demersal, and most of the population occurs in large aggregations. Dusky rockfish are the most highly aggregated of the rockfish species caught in Gulf of Alaska trawl surveys. Outside of these aggregations, the fish are sparsely distributed. Because the fish are taken with bottom trawls, they are presumed to be mostly demersal. Whether they also have a pelagic distribution is unknown, but there is no evidence of a pelagic tendency based on the information available at present. There is no information on seasonal migrations. Dusky rockfish often co-occur with northern rockfish.

The covariates contributing the most to the final SDM EFH map for this life stage were geographic position, bottom depth, bottom currents, and slope (Harris et al. 2022). Adults associated with bottom depths between 100-200 m, a slope of at least 5°, and strong southerly currents. Similar to subadults, areas of high abundance for adult dusky rockfish are south of Unalaska Island and Umnak Island.

| Stage - EFH Level | Duration or Age | Diet/Prey | Season/ Time | Location | Water Column | Bottom Type | Oceano- graphic Features | Other |
|-------------------------------|--------------------------|-----------------|--|----------------------|--|---|--------------------------------|--|
| Eggs | U | NA | U | NA | NA | NA | NA | NA |
| Larvae | U | U | spring– summer? | U | P (assumed) | NA | U | U |
| Settled Early Juveniles | U | U | all year | ICS, MCS, OCS, | U (small juvenile< 250 mm): D? (larger juvenile) | U (juvenile<2 50 mm); Trawlable substrate? (juvenile>2 50 mm) | U | U |
| Subadults | U | U | U | U | U | CB, R, G | U | observed associate d with <i>primnoa</i> coral |
| Adults | Up to 49–50 years. | euphausii ds | U, except that larval release may be in the spring in the Gulf of Alaska | OCS, USP | SD, SP | CB, R, G | U | observed associate d with large vase type sponges |

Habitat and Biological Associations: Dusky Rockfish

D.11.1.3 Literature

- Allen, M.J., and G.B. Smith. 1988. Atlas and zoogeography of common fishes in the Bering Sea and northeastern Pacific. U. S. Dep. Commerce, NOAA Tech. Rept. NMFS 66, 151 p.
- Chilton, E. A. 2010. Maturity and growth of female dusky rockfish (*Sebastes variabilis*) in the central Gulf of Alaska. Fish. Bull., U.S. 108(1):70-78.
- Clausen, D.M., and J. Heifetz. 1996. Pelagic shelf rockfish. *In* Stock assessment and fishery evaluation report for the groundfish resources of the Gulf of Alaska, p.271-288. North Pacific Fishery Management Council, 605 W. 4th. Ave., Suite 306, Anchorage, AK 99501-2252.
- Harris, J., E. A. Laman, J. L. Pirtle, M. C. Siple, C. N. Rooper, T. P. Hurst, and C. L. Conrath. 2022. Advancing model-based essential fish habitat descriptions for North Pacific species in the Aleutian Islands. U.S. Dep. Commer., NOAA Tech. Memo. NMFS-AFSC-458, 406 p. https://doi.org/10.25923/ffnc-cg42
- Harrison, R.C. 1993. Data report: 1991 bottom trawl survey of the Aleutian Islands area. U.S. Dep. Commerce, NOAA Tech. Memo. NMFS-AFSC-12. 144 p.
- Heifetz, J., and D. Ackley. 1997. Bycatch in rockfish fisheries in the Gulf of Alaska. Unpubl. Manuscr. 20 p. (Available from NMFS Auke Bay Laboratory, 11305 Glacier Hwy., Juneau, AK 99801.
- Kendall, A.W. 1989. Additions to knowledge of *Sebastes* larvae through recent rearing. NWAFC Proc.Rept. 89-21. 46 p.
- Martin, M.H. and D.M. Clausen. 1995. Data report: 1993 Gulf of Alaska bottom trawl survey. U.S. Dep. Commerce, NOAA Tech. Memo. NMFS-AFSC-59. 217 p.
- Matarese, A.C., A.W. Kendall, Jr., D.M. Blood, and B.M. Vinter. 1989. Laboratory guide to early life history stages of northeast Pacific fishes. U.S. Dep. Commerce NOAA Tech. Rept. NMFS 80, 652 p.
- Orr, J.W., and J.E. Blackburn. 2004. The dusky rockfishes (Teleostei: Scorpaeniformes) of the North Pacific Ocean: resurrection of *Sebastes variabilis* (Pallas, 1814) and a redescription of *Sebastes ciliatus* (Tilesius, 1813). Fish Bull., U.S. 1002:328-348. Online.

- Reuter, R.F. 1999. Describing Dusky rockfish (*Sebastes ciliatus*) habitat in the Gulf of Alaska using Historical data. M.S. thesis. California State University, Hayward 83 p.
- Reuter, R.F. and P.D. Spencer. 2002. Other rockfish. In Stock assessment and fishery evaluation report for the groundfish resources of the Bering Sea and Aleutian Islands, p. 579-608.
- Stark, J.W., and D.M. Clausen. 1995. Data report: 1990 Gulf of Alaska bottom trawl survey. U.S. Dep. Commerce, NOAA Tech. Memo. NMFS-AFSC-49. 221 p.
- Westrheim, S.J. 1973. Preliminary information on the systematics, distribution, and abundance of the dusky rockfish, *Sebastes ciliatus*. J. Fish. Res. Bd. Can. 30: 1230-1234.
- Westrheim, S.J. 1975. Reproduction, maturation, and identification of larvae of some *Sebastes* (Scorpaenidae) species in the northeast Pacific Ocean. J. Fish. Res. Board Can. 32: 2399-2411.

D.11.2 Harlequin rockfish (Sebastes variegatus)

D.11.2.1 Life History and General Distribution

Harlequin rockfish (*Sebastes variegatus*) is found from the Oregon coast to the western Aleutian Islands (Love et al. 2002). Harlequin rockfish is one of the smaller species and becomes mature at a length of 230 mm and achieves a maximum size of 420 mm (Rooper 2008). This species becomes mature at a relatively young age for sebastid rockfishes (4.5 years), but can still live as long as 72 years (Tribuzio and Echave 2019). One complication for the assessment of this species is that it often has preference for habitat that is untrawlable using standard RACE-GAP survey gear, including areas that are rocky or have a high density of structure forming invertebrates such as corals (Conrath et al. 2019). Harlequin rockfish may be particularly susceptible to this problem, as in multiple studies they were found to be closely associated with the bottom or amidst rocks (Johnson et al. 2003, Jones et al. 2012).

D.11.2.2 Relevant Trophic Information

There is insufficient information on southern harlequin rockfish predator or prey relationships.

D.11.2.3 Habitat and Biological Associations

<u>Adults</u>: The covariates contributing the most to the final SDM EFH map for this life stage were geographic position, bottom depth, bottom currents, BPI, slope angle, and slope aspect (Harris et al. 2022). Predicted abundance was highest along the edge of the continental slope, particularly south of Unalaska and Umnak islands.

D.11.2.4 Literature

- Conrath, C. L. 2019. Reproductive potential of light dusky rockfish (*Sebastes variabilis*) and northern rockfish (*S. polyspinis*) in the Gulf of Alaska. Fish. Bull., U.S. 117:140-150.
- Harris, J., E. A. Laman, J. L. Pirtle, M. C. Siple, C. N. Rooper, T. P. Hurst, and C. L. Conrath. 2022. Advancing model-based essential fish habitat descriptions for North Pacific species in the Aleutian Islands. U.S. Dep. Commer., NOAA Tech. Memo. NMFS-AFSC-458, 406 p. <u>https://doi.org/10.25923/ffnc-cg42</u>
- Johnson, S. W., M. L. Murphy, and D. J. Csepp. 2003. Distribution, habitat, and behavior of rockfishes, *Sebastes spp.*, in nearshore waters of southeastern Alaska: Observations from a remotely operated vehicle. Env. Biol. Fish. 66(3):259-270.
- Jones, D., C. D., Wilson, A. de Robertis, C. N. Rooper, T. C. Weber, and J. L. Butler. 2012. Evaluation of rockfish abundance in untrawlable habitat: combining acoustic and complementary sampling tools. Fish. Bull., U.S. 110:332-343.
- Love, M. S., M. Yoklavich, and L. Thorsteinson. 2002. The rockfishes of the Northeast Pacific. University of California Press, Berkeley and Los Angeles, CA. 404 p.
- Rooper, C. N. 2008. An ecological analysis of rockfish (*Sebastes* spp.) assemblages in the North Pacific Ocean along broad-scale environmental gradients. Fish. Bull., U.S. 106:1-11.

Tribuzio, C. A., and K. B. Echave. 2019. Assessment of the other rockfish stock complex in the Gulf of Alaska. *In* Stock Assessment and Fishery Evaluation Report for the Groundfish Resources of the Gulf of Alaska. North Pacific Fishery Management Council 1007 West Third, Suite 400 Anchorage, AK 99501.

D.11.3 Shortspine thornyhead (Sebastolobus alascanus)

D.11.3.1 Life History and General Distribution

Thornyhead rockfish of the northeastern Pacific Ocean are comprised of two species, the shortspine thornyhead (*Sebastolobus alascanus*) and the longspine thornyhead (*S. altivelis*). The longspine thornyhead is not common in the Bering Sea and Aleutian Islands. The shortspine thornyhead is a demersal species which inhabits deep waters from 93 to 1,460 m from the Bering Sea to Baja California. This species is common throughout the Gulf of Alaska, eastern Bering Sea, and Aleutian Islands. The population structure of shortspine thornyheads, however, is not well defined. Thornyhead rockfish are slow-growing and long-lived with maximum age in excess of 50 years and maximum size greater than 750 mm and 2 kg. Thornyheads spawn buoyant masses of eggs during the late winter and early spring that resemble bilobate "balloons" which float to the surface (Pearcy 1962). Juvenile shortspine thornyhead rockfish have a pelagic period of about 14 to 15 months and settle out on the shelf (100 m) at about 22 to 27 mm (Moser 1974). The approximate upper size limit of juvenile fish is 27 mm at the pelagic stage, and 60 mm at the benthic stage (Moser 1974). Fifty percent of female shortspine thornyheads are sexually mature at about 215 mm (Pearson and Gunderson 2003).

D.11.3.2 Relevant Trophic Information

Shortspine thornyhead rockfish prey mainly on epibenthic shrimp and fish. Yang (1996, 2003) showed that shrimp were the top prey item for shortspine thornyhead rockfish in the Gulf of Alaska; whereas, cottids were the most important prey item in the Aleutian Islands region. Differences in abundance of the main prey between the two areas might be the main reason for the observed diet differences. Predator size might by another reason for the difference since the average shortspine thornyhead in the Aleutian Islands area was larger than that in the Gulf of Alaska (334 mm vs 297 mm).

D.11.3.3 Habitat and Biological Associations

<u>Eggs</u>: Eggs float in masses of various sizes and shapes. Frequently the masses are bilobed with the lobes 150 to 610 mm in length, consisting of hollow conical sheaths containing a single layer of eggs in a gelatinous matrix. The masses are transparent and not readily observed in the daylight. Eggs are 1.2 to 1.4 mm in diameter with a 0.2 mm oil globule. They move freely in the matrix. Complete hatching time is unknown but is probably more than 10 days.

Larvae: Three day-old larvae are about 3 mm long and apparently float to the surface. It is believed that the larvae remain in the water column for about 14 to 15 months before settling to the bottom.

<u>Settled Early Juveniles</u>: Very little information is available regarding the habitats and biological associations of younger juvenile shortspine thornyheads.

<u>Subadults</u>: In the EBS, the covariate contributing the most to the final SDM EFH map for this life stage was bottom depth alone, which predicted high subadult SST abundance along the continental slope in depths around 450 m (Laman et al. 2022). In the AI, the covariates contributing the most to the final SDM EFH map for this life stage was also bottom depth alone (Harris et al. 2022). High abundances were predicted along the slope south of Unalaska Island.

<u>Adults</u>: Adults are demersal and can be found at depths ranging from about 90 to 1,500 m. Groundfish species commonly associated with thornyheads include: arrowtooth flounder (*Atheresthes stomias*), Pacific ocean perch (*Sebastes alutus*), sablefish (*Anoplopoma fimbria*), rex sole (*Glyptocephalus zachirus*), Dover sole (*Microstomus pacificus*), shortraker rockfish (*Sebastes borealis*), rougheye rockfish

(*Sebastes aleutianus*), and grenadiers (family Macrouridae). Two congeneric thornyhead species, the longspine thornyhead (*Sebastolobus altivelis*) and a species common off of Japan, broadbanded thornyhead, *S. macrochir*, are infrequently encountered in the Gulf of Alaska.

In the EBS, the covariates contributing the most to the final SDM EFH map for this life stage were bottom depth and geographic position (Laman et al. 2023). Adult SST abundance was high on the continental slope at depths around 600 m. In the AI, the covariates contributing the most to the final SDM EFH map for this life stage were geographic position and bottom depth (Harris et al. 2022). Highest abundances were predicted along the continental slope houth of Unalaska Island.

| Stage - EFH Level | Duration or Age | Diet/Prey | Season/ Time | Location | Water Column | Bottom Type | Oceano- graphic Features | Other |
|---|---|---|---|-----------------------------|-----------------|------------------------------|--------------------------------|-------|
| Eggs | U | U | spawning: late winter and early spring | U | Ρ | U | U | |
| Larvae | <15 months | U | early spring through summer | U | Ρ | U | U | |
| Settled Early Juveniles/ Subadults | > 15 months when settling to bottom occurs (?) | U shrimp, amphipods, mysids, euphausiids? | U | MCS, OCS, USP | D | M, S, R, SM, CB, MS, G | U | |
| Adults | U | shrimp fish (cottids), small crabs | year- round? | MCS, OCS, USP, LSP | D | M, S, R, SM, CB, MS, G | U | |

Habitat and Biological Associations: Thornyhead Rockfish

D.1.1.2 Literature

- Allen, M.J., and G.B. Smith. 1988. Atlas and zoogeography of common fishes in the Bering Sea and Northeastern Pacific. U.S. Dep. Commerce, NOAA Tech. Rept. NMFS 66, 151 p.
- Aton, M. 1981. Gulf of Alaska bottomfish and shellfish resources. U.S. Dep. Commerce Tech. Memo. NMFS F/NWC-10, 51 p.
- Archibald, C.P., W. Shaw, and B.M. Leaman. 1981. Growth and mortality estimates of rockfishes (Scorpaenidae) from B.C. coastal waters, 1977-79. Can. Tech. Rep. Fish. Aquat. Sci. 1048, 57 p.
- Chilton, D.E., and R.J. Beamish. 1982. Age determination methods for fishes studied by the Groundfish Program at the Pacific Biological Station. Can. Spec. Publ. Fish. Aquat. Sci. 60, 102 p.
- Harris, J., E. A. Laman, J. L. Pirtle, M. C. Siple, C. N. Rooper, T. P. Hurst, and C. L. Conrath. 2022. Advancing model-based essential fish habitat descriptions for North Pacific species in the Aleutian Islands. U.S. Dep. Commer., NOAA Tech. Memo. NMFS-AFSC-458, 406 p. https://doi.org/10.25923/ffnc-cg42
- Heifetz, J., J.N. Ianelli, and D.M. Clausen. 1996. Slope rockfish. *In* Stock assessment and fishery evaluation report for the groundfish resources of the Gulf of Alaska, p. 230-270. North Pacific Fishery Management Council, 605 West 4th Avenue, Suite 306, Anchorage, AK 99501.
- Ianelli, J.N., D.H. Ito, and M. Martin. 1996. Thornyheads (*Sebastolobus sp.*). *In* Stock Assessment and fishery evaluation report for the groundfish resources of the Gulf of Alaska, p. 303-330. North Pacific Fishery Management Council, 605 West 4th Avenue, Suite 306, Anchorage, AK 99501.
- Jacobson, L.D. 1993. Thornyheads. *In* Status of living marine resources off the Pacific coast of the United States for 1993. U.S. Dep. Commerce, NOAA Tech. Memo. NMFS-AFSC-26, 35-37 p.

- Kramer, D.E., and V.M. O'Connell. 1986. Guide to northeast Pacific rockfishes, Genera *Sebastes* and *Sebastolobus*. Marine Advisory Bulletin No. 25: 1-78. Alaska Sea Grant College Program, University of Alaska.
- Laman, E. A., J. L. Pirtle, J. Harris, M. C. Siple, C. N. Rooper, T. P. Hurst, and C. L. Conrath. 2022. Advancing model-based essential fish habitat descriptions for North Pacific species in the Bering Sea. U.S. Dep. Commer., NOAA Tech. Memo. NMFS-AFSC-459, 538 p. https://doi.org/10.25923/y5gc-nk42
- Low, L.L. 1994. Thornyheads. *In* Status of living marine resources off Alaska, 1993. U.S. Dep. Commerce, NOAA Tech. Memo. NMFS-AFSC-27, 56-57 p.
- Miller, P.P. 1985. Life history study of the shortspine thornyhead, *Sebastolobus alascanus*, at Cape Ommaney, south-eastern Alaska. M.S. Thesis, Univ. Alaska, Fairbanks, AK, 61p.
- Moser, H.G. 1974. Development and distribution of larvae and juveniles of *Sebastolobus* (Pisces: family Scorpaenidae). Fish. Bull. 72: 865-884.
- Pearcy, W.G. 1962. Egg masses and early developmental stages of the scorpaenid fish, *Sebastolobus*. J. Fish. Res. Board Can.19: 1169-1173.
- Pearson, K. E., and D. R. Gunderson. 2003. Reproductive biology and ecology of shortspine thornyhead rockfish, Sebastolobus alascanus, and longspine thornyhead rockfish, S. altivelis, from the northeastern Pacific Ocean. Env. Biol. Fish. 67 (2): 117–36.
- Sigler, M.F., and H.H. Zenger, Jr. 1994. Relative abundance of Gulf of Alaska sablefish and other groundfish based on the domestic longline survey, 1989. NOAA Tech. Memo. NMFS-AFSC-40.
- Wolotira, R.J., Jr., T.M. Sample, S.F. Noel, and C.R. Iten. 1993. Geographic and bathymetric distributions for many commercially important fishes and shellfishes off the west coast of North America, based on research survey and commercial catch data, 1912-84. U.S. Dep. Commerce, NOAA Tech. Memo. NMFS-AFSC-6, 184 p.
- Yang, M-S. 1996. Diets of the important groundfishes in the Aleutian Islands in summer 1991. U.S. Dep. Commerce, NOAA Tech. Memo. NMFS-AFSC-60, 105 p.
- Yang, M-S. 2003. Food Habits of the Important Groundfishes in the Aleutian Islands in 1994 and 1997. AFSC processed report 2003-07.

D.12 Pacific cod (Gadus microcephalus)

D.12.1 Life History and General Distribution

Pacific cod (*Gadus macrocephalus*) is a transoceanic species, occurring at depths from shoreline to 500 m. The southern limit of the species' distribution is about 34° N. latitude, with a northern limit of about 65° N. latitude. Adults are largely demersal and form aggregations during the peak spawning season, which extends approximately from February through April. Pacific cod eggs are demersal and adhesive. Eggs hatch in about 16 to 28 days. Pacific cod larvae undergo metamorphosis at about 25 to 35 mm. Juvenile Pacific cod start appearing in trawl surveys at a fairly small size, as small as 100 mm in the eastern Bering Sea. Pacific cod can grow to be more than a meter in length, with weights in excess of 10 kg. The instantaneous rate of natural mortality is currently estimated to be 0.35 in the Bering Sea and Aleutian Islands (BSAI). Approximately 50 percent of Pacific cod are mature by age 5 in the BSAI. The maximum recorded age of a Pacific cod is 17 years in the BSAI.

Some studies of Pacific cod in the Gulf of Alaska and also some studies of Atlantic cod suggest that young-of-the-year individuals are dependent on eelgrass, but this does not appear to be the case in the EBS. In contrast to other parts of the species' range, where sheltered embayments are key nursery grounds, habitat use of age 0 Pacific cod in the EBS seems to occur along a gradient from coastal-demersal (bottom depths < 50 m) to shelf-pelagic (bottom depths 60-80 m), although densities near the coastal waters of the Alaska peninsula are much higher than elsewhere. Evidence of density-dependent habitat selection at the local scale has been found, but there is no consistent shift in distribution of juvenile Pacific cod in response to interannual climate variability.

Adult Pacific cod are widely distributed across the EBS, to depths of 500 m, and are routinely captured in every stratum of the annual EBS shelf bottom trawl survey. However, adult Pacific cod do display temperature preferences, and EBS shelf bottom trawl survey catch rates in excess of 50 kg/ha are seldom observed inside the 0 degree bottom temperature isotherm. On average, adult Pacific cod are strongly associated with the seafloor. However, diel vertical migration has also been observed, with patterns varying significantly by location, bottom depth, and time of year (daily depth changes averaging 8 m).

Pacific cod in the EBS form large spawning aggregations. Spawning concentrations have been observered north of Unimak Island, in the vicinity of the Pribilof Islands, at the shelf break near Zhemchug Canyon, and adjacent to islands in the central and western Aleutian Islands along the continental shelf. It has been speculated that variations in spawning time may be temperature-related, and temperature impacts on survival and hatching of eggs and development of embryos and larvae have been demonstrated.

D.12.2 Relevant Trophic Information

Age 0 (juvenile) Pacific cod in the EBS have been shown to consume primarily age 0 walleye pollock, euphausiids, large copepods, snow and Tanner crab larvae, sea snails, and arrow worms. This diet may vary with temperature, with high proportions of age 0 walleye pollock during warm years and a shift to euphausiids and large copepods during cool years. For comparison to other parts of the species' range, age 0 Pacific cod in the Gulf of Alaska have been found to prey mainly on small calanoid copepods, mysids, and gammarid amphipods; and near the Kuril Islands and Kamchatka, age 0 walleye pollock have been found to play a major role in the diet of juvenile Pacific cod.

Adult Pacific cod in the EBS have been shown to be significant predators of snow and Tanner crab in the eastern Bering Sea. Based on stomach contents of adult Pacific cod sampled in annual EBS shelf bottom trawl surveys from 1997-2001, hermit crab, snow crab, Tanner crab, walleye pollock, eelpout, and fishery offal all contributed at least 5% of the diet by weight in at least one survey year, with walleye pollock being by far the most important prey item by weight (average across years = 45%). For comparison to other parts of the species' range, adult Pacific cod in the western Gulf of Alaska have been shown to consume primarily eelpouts, Tanner crab, crangonid shrimp, hermit crab, and polychaetes.

Predators of Pacific cod include halibut, salmon shark, northern fur seals, sea lions, harbor porpoises, various whale species, and tufted puffin.

D.12.3 Habitat and Biological Associations

<u>Egg/Spawning</u>: Spawning takes place in the sublittoral-bathyal zone (40 to 290 m) near the ocean floor. Eggs sink to the bottom after fertilization, and are somewhat adhesive. Optimal temperature for incubation is 3 to 6 C, optimal salinity is 13 to 23 ppt, and optimal oxygen concentration is from 2 to 3 ppm to saturation. Little is known about the optimal substrate type for egg incubation.

Larvae: Larvae are epipelagic, occurring primarily in the upper 45 m of the water column shortly after hatching, moving downward in the water column as they grow.

<u>Settled Early Juveniles</u>: Juveniles occur mostly over the inner continental shelf at depths of 60 to 150 m. In the EBS, the covariates contributing the most to the final SDM EFH map for this life stage were geographic position, bottom temperature, and bottom depth (Laman et al. 2022). Predicted abundance was highest over the inner shelf and around St. Matthew Island at shallower depths cooler bottom water temperatures. Comparing the maps of early juvenile Pacific cod population growth potential and condition to the EFH map suggests that the highest growth potential and best condition for this life stage in the EBS corresponded to the EFH hot spots within the larger EFH area.

<u>Subadults</u>: In the EBS, the covariates contributing the most to the final SDM EFH map for this life stage were Bottom depth, geographic position, bottom temperature, and sediment grain size (Laman et al.

2022). The highest abundance was predicted on the middle shelf around 150 m and at bottom temperatures near 2°C. In the AI, the covariate contributing the most to the final SDM EFH map for this life stage was bottom depth (Harris et al. 2022). In general, predicted abundance was high in locations less than 250 m depth, with westerly currents and a sloping bottom.

<u>Adults</u>: Adults occur in depths from the shoreline to 500 m. Average depth of occurrence tends to vary directly with age for at least the first few years of life, with mature fish concentrated on the outer continental shelf. Preferred substrate is soft sediment, from mud and clay to sand. In the EBS, the covariates contributing the most to the final SDM EFH map for this life stage were bottom depth, bottom temperature, and geographic position with the highest abundance predicted over the outer shelf domain from Pribilof Canyon north in waters shallower than 200 m at bottom temperatures around 3°C (Laman et al. 2022). In the AI, the covariates contributing the most to the final SDM EFH map for this life stage were bottom depth and geographic position (Harris et al. 2022). They occurred in places shallower than 300 m with somewhat rocky substrates.

| Stage - EFH Level | Duration or Size | Diet/Prey | Season/ Time | Location | Water Column | Bottom Type | Oceano- graphic Features | Other |
|---|------------------------------|---|-------------------------------|---------------------|-----------------|-----------------------------------|--------------------------------|---|
| Eggs | 16-28 days | NA | winter– spring | U | D | M, SM, MS ,S | U | optimum 3– 6°C optimum salinity 13–23 ppt |
| Larvae | U77-132 days, to 35 mm | NA | winter– spring | MCS, OCS | Р | M, SM, MS, S | U | |
| Palagic/S ettled Early Juveniles | to 90 mm | small calanoid copepods, mysids, gammarid amphipods | winter- spring | ICS, MCS, OCS | D | M, SM, MS, S | U | |
| Subadult s | to 580mm | invertebrates, pollock, flatfish, fishery discards, | all year | ICS, MCS, OCS | D | M, SM, MS, S, CB, G, SAV | U | |
| Adults | >800 mm | pollock, flatfish, fishery discards, crab | spawning (Feb-Apr) | ICS, MCS, OCS | D | M, SM, MS, S, CB, G | U | |
| | | | non- spawning (May-Jan) | ICS, MCS, OCS | | | | |

Habitat and Biological Associations: Pacific cod

D.12.4 Literature

- Abookire, A.A., J.F. Piatt, and B.L. Norcross. 2001. Juvenile groundfish habitat in Kachemak Bay, Alaska, during late summer. Alaska Fishery Research Bulletin 8(1):45-56.
- Abookire, A.A., J.T. Duffy-Anderson, and C.M. Jump. 2007. Habitat associations and diet of young-of-the-year Pacific cod (*Gadus macrocephalus*) near Kodiak, Alaska. Marine Biology 150:713-726.
- Albers, W.D., and P.J. Anderson. 1985. Diet of Pacific cod, *Gadus macrocephalus*, and predation on the northern pink shrimp, *Pandalus borealis*, in Pavlof Bay, Alaska. Fish. Bull., U.S. 83:601-610.
- Alderdice, D.F., and C.R. Forrester. 1971. Effects of salinity, temperature, and dissolved oxygen on early development of the Pacific cod (*Gadus macrocephalus*). J. Fish. Res. Board Can. 28:883-902.

Bakkala, R.G. 1984. Pacific cod of the eastern Bering Sea. Int. N. Pac. Fish. Comm. Bull. 42:157-179.

- Bakkala, R.G., Westrheim, S. Mishima, C. Zhang, and E. Brown. 1984. Distribution of Pacific cod (*Gadus macrocephalus*) in the North Pacific Ocean. Int. N. PacComm42:111-115.
- Barbeaux, S., B. Ferriss, W. Palsson, K. Shotwell, I. Spies, M. Wang, and S. Zador. 2020. Assessment of the Pacific cod stock in the Eastern Bering Sea. *In* Plan Team for Groundfish Fisheries of the Gulf of Alaska (compiler), Stock assessment and fishery evaluation report for the groundfish resources of the Gulf of Alaska. North Pacific Fishery Management Council, 605 W. 4th Avenue Suite 306, Anchorage, AK 99501. 181 p.
- Barbeaux S. J, Holsman, K., and Zador, S. 2020. Marine Heatwave Stress Test of Ecosystem-Based Fisheries Management in the Gulf of Alaska Pacific Cod Fishery. Front. Mar. Sci. 7:703. doi: 10.3389/fmars.2020.00703
- Bian, X., X. Zhang, Y. Sakurai, X. Jin, T. Gao, R. Wan, and J. Yamamoto. 2014. Temperature-mediated survival, development and hatching variation of Pacific cod *Gadus macrocephalus* eggs. J.Biol. 84:85-105.
- Bian, X., X. Zhang, Y. Sakurai, X. Jin, R. Wan, T. Gao, and J. Yamamoto. 2016. Interactive effects of incubation temperature and salinity on the early life stages of pacific cod Gadus macrocephalus. Deep-Sea Research II 124:117-128.
- Brodeur, R.D., and W. C. Rugen. 1994. Diel vertical distribution of ichthyoplankton in the northern Gulf of Alaska. Fish. Bull., U.S. 92:223-235.
- Cheung, W. W., and T.L. Frölicher (2020). Marine heatwaves exacerbate climate change impacts for fisheries in the northeast Pacific. Scientific reports, 10(1), 1-10.
- Conners, M.E., and P. Munro. 2008. Effects of commercial fishing on local abundance of Pacific cod (Gadus macrocephalus) in the Bering SeaBull. 106:281-292.
- Doyle, M.J., S.J. Picquelle, K.L. Mier, M.C. Spillane, and N.A. Bond. 2009. Larval fish abundance and physical forcing in the Gulf of Alaska, 1981-2003. Prog. Oceanogr. 2009:163-187.
- Dunn, J.R., and A.C. Matarese. 1987. A review of the early life history of northeast Pacific gadoid fishes. Fish. Res. 5:163-184.
- Farley, E.V. Jr., R.A. Heintz, A.G. Andrews, and T.P. Hurst. 2016. Size, diet, and condition of age-0 Pacific cod (*Gadus macrocephalus*) during warm and cool climate states in the eastern Bering Sea. Deep-Sea Research. Part II: Topical Studies in Oceanography 134:247-254.
- Forrester, C.R., and D.F. Alderdice. 1966. Effects of salinity and temperature on embryonic development of Pacific cod (*Gadus macrocephalus*). J. Fish. Res. Board Can. 23:319-340.
- Hanna, S., A. Haukenes, R. Foy, and C. Buck (2008). Temperature effects on metabolic rate, swimming performance and condition of Pacific cod Gadus macrocephalus Tilesius. Journal of Fish Biology, 72(4), 1068-1078.
- Hirschberger, W.A., and G.B. Smith. 1983. Spawning of twelve groundfish species in Alaska and Pacific Coast regions, 1975-81. U.S. Dept. Commerce, NOAA Tech. Memo. NMFS F/NWC-44. 50 p.
- Hurst, T.P., D.W. Cooper, J.T. Duffy-Anderson, and E.V. Farley. 2015. Contrasting coastal and shelf nursery habitats of Pacific cod in the southeastern Bering Sea. ICES J. Scie. 75:515-527.
- Hurst, T.P., D.W. Cooper, J.S. Scheingross, E.M. Seale, B.J. Laurel, and M.L. Spencer. 2009. Effects of ontogeny, temperature, and light on vertical movements of larval Pacific cod (*Gadus macrocephalus*). Fisheries Oceanography 18:301-311.
- Hurst, T.P., B.J. Laurel, and L. Ciannelli 2010. Ontogenetic patterns and temperature-dependent growth rates in the early life stages of Pacific cod (*Gadus macrocephalus*).108:382-392.
- Hurst, T.P., Miller, J.A., Ferm, N., Heintz, R.A., Farley, E.V., 2018. Spatial variation in potential and realized growth of juvenile Pacific cod in the southeastern Bering Sea. Mar. Ecol. Prog. Ser. 590, 171-185.
- Hurst, T.P., J.H. Moss, and J.A. Miller. 2012. Distributional patterns of 0-group Pacific cod (*Gadus macrocephalus*) in the eastern Bering Sea under variable recruitment and thermal conditions. ICES J. Mar69:163-174.
- Hurst, T.P., S.B. Munch, K.A. Lavelle. 2012. Thermal reaction norms for growth vary among cohorts of Pacific cod (*Gadus macrocephalus*). Mar. Biol. 159:2173-2183.

- Ketchen, K.S. 1961. Observations on the ecology of the Pacific cod (*Gadus macrocephalus*) in Canadian waters. J. Fish. Res. Board Can. 18:513-558.
- Laman, E.A., C.N. Rooper, S. Rooney, K. Turner, D. Cooper, and M. Zimmermann. 2017. Model-based essential fish habitat definitions for Bering Sea groundfish species. U.S. Dep. Commer., NOAA Tech. Memo. NMFS-AFSC-357, 274 p. doi:10.7289/V5/TM-AFSC-357
- Lang, G.M., P.A. Livingston, and K.A. Dodd. 2005. Groundfish food habits and predation on commercially important prey species in the eastern Bering Sea from 1997 through 2001. NOAA .
- Laurel, B.J., L.A. Copeman, and C.C. Parrish. 2012. Role of temperature on lipid/fatty acid composition in Pacific cod (*Gadus macrocephalus*) eggs and unfed larvae. Mar. Biol. 159:2025-2034.
- Laurel, B.J., T.P. Hurst, and L. Ciannelli. 2011. An experimental examination of temperature interactions in the match-mismatch hypothesis for Pacific cod larvae. Can. J. Fish. Aquat. Sci. 68:51-61.
- Laurel, B.J., T.P. Hurst, L.A. Copeman, and M. W. Davis. 2008. The role of temperature on the growth and survival of early and late hatching Pacific cod larvae (*Gadus macrocephalus*). Journal of Plankton Research 30:1051-1060.
- Laurel, B.J., C.H. Ryer, B. Knoth, and A.W. Stoner. 2009. Temporal and ontogenetic shifts in habitat use of juvenile Pacific cod (*Gadus macrocephalus*). Journal of Experimental Marine Biology and Ecology 377:28-35.
- Laurel, B.J., A.W. Stoner, C.H. Ryer, T.P. Hurst, and A.A. Abookire. 2007. Comparative habitat associations in juvenile Pacific cod and other gadids using seines, baited cameras and laboratory techniques. 2007. Journal of Experimental Marine Biology and Ecology 351:42-55.
- Livingston, P.A. 1989. Interannual trends in Pacific cod, *Gadus macrocephalus*, predation on three commercially important crab species in the eastern Bering Sea. Fish. Bull., U.S. 87:807-827.
- Livingston, P.A. 1991. Pacific cod. In P.A. Livingston (editor), Groundfish food habits and predation on commercially important prey species in the eastern Bering Sea from 1984 to 1986, p. 31-88. U.S. Dept. Commerce., NOAA Tech. Memo. NMFS F/NWC-207.
- Matarese, A.C., A.W. Kendall Jr., D.M. Blood, and B.M. Vinter. 1989. Laboratory guide to early life history stages of northeast Pacific fishes. U.S. Dept. Commerce, NOAA Tech. Rep. NMFS 80. 652 p.
- Miller, J.A., DiMaria, R.A., Hurst, T.P., 2016. Patterns of larval source distribution and mixing in early life stages of Pacific cod (Gadus macrocephalus) in the southeastern Bering Sea. Deep-Sea Res. II 134, 270-282.
- Moiseev, P.A. 1953. Cod and flounders of far eastern waters. Izv. Tikhookean. Nauchno-issled. Inst. Rybn. Khoz. Okeanogr. 40. 287 p. (Transl. from Russian: Fish. Res. Board Can. Transl. Ser. 119.)
- Moss, J.H., M.F. Zaleski, and R.A. Heintz. 2016. Distribution, diet, and energetic condition of age-0 walleye pollock (*Gadus chalcogrammus*) and Pacific cod (*Gadus macrocephalus*) inhabiting the Gulf of Alaska. Deep-Sea Research Part. II: Topical Studies in Oceanography 132:146-153.
- National Oceanic and Atmospheric Administration (NOAA). 1987. Bering, Chukchi, and Beaufort Seas--Coastal and ocean zones strategic assessment: Data Atlas. U.S. Dept. Commerce, NOAA, National Ocean Service.
- National Oceanic and Atmospheric Administration (NOAA). 1990. West coast of North America--Coastal and ocean zones strategic assessment: Data Atlas. U.S. Dept. Commerce, NOAA, National Ocean Service and National Marine Fisheries Service.
- Neidetcher, S.K., T.P. Hurst, L. Ciannelli, and E.A. Logerwell. 2014. Spawning phenology and geography of Aleutian Islands and eastern Bering Sea Pacific cod (*Gadus macrocephalus*). Deep-Sea Res. II 109:204-214.
- Nichol, D.G., T. Honkalehto, and G.G. Thompson. Proximity of Pacific cod to the sea floor: Using archival tags to estimate fish availability to research bottom trawls. Fish. Res. 86:129-135.
- Nichol, D.G., S. Kotwicki, and M. Zimmerman. 2013. Diel vertical migration of adult Pacific cod *Gadus macrocephalus* in Alaska. J. Fish Biol. 83:170-189.
- Parker-Stetter, S.L., J.K. Horne, E.V. Farley, D.H. Barbee, A.G. Andrews III, L.B. Eisner, and J.M. Nomura. Summer distributions of forage fish in the eastern Bering Sea. Deep-Sea Res. II 94:211-230.
- Phillips, A.C., and J.C. Mason. 1986. A towed, self-adjusting sled sampler for demersal fish eggs and larvae. Fish. Res. 4:235-242.

- Poltev, Yu.N. 2007. Specific features of spatial distribution of Pacific cod Gadus macrocephalus in waters off the eastern coast of the northern Kuril Islands and the southern extremity of Kamchatka. Journal of Ichthyology 47:726-738.
- Poltev, Yu.N., and D.Yu. Stominok. 2008. Feeding habits of the Pacific cod Gadus macrocephalus in oceanic waters of the northern Kuril Islands and southeast Kamchatka. Russ. J. Mar. Biol. 34:316-324.
- Rugen, W.C., and A.C. Matarese. 1988. Spatial and temporal distribution and relative abundance of Pacific cod (*Gadus macrocephalus*) larvae in the western Gulf of Alaska. NWAFC Proc. Rep. 88-18. Available from Alaska Fish. Sci. Center, 7600 Sand Point Way NE., Seattle, WA 98115-0070.
- Sakurai, Y., and T. Hattori. 1996. Reproductive behavior of Pacific cod in captivity. Fish.Sci. 62:222-228.
- Savin, A.B. 2008. Seasonal distribution and migrations of Pacific cod *Gadus macrocephalus* (Gadidae) in Anadyr Bay and adjacent waters. Journal of Ichthyology 48:610-621.
- Shi, Y., D. R. Gunderson, P. Munro, and J. D. Urban. 2007. Estimating movement rates of Pacific cod (*Gadus macrocephalus*) in the Bering Sea and the Gulf of Alaska using mark-recapture methods. NPRB Project 620 Final Report. North Pacific Research Board, 1007 West 3rd Avenue, Suite 100, Anchorage, AK 99501.
- Shimada, A.M., and D.K. Kimura. 1994. Seasonal movements of Pacific cod, *Gadus macrocephalus*, in the eastern Bering Sea and adjacent waters based on tag-recapture data. Fish. Bull. 92:800-816.
- Spies, I. 2012. Landscape genetics reveals population subdivision in Bering Sea and Aleutian Islands Pacific cod. TSoci. 141:1557-1573.
- Stark, J.W.Geographic and seasonal variations in maturation and growth of female Pacific cod (*Gadus macrocephalus*) in the Gulf of Alaska and Bering Sea. Fish. Bull. 105:396-407.
- Stone, R.P. 2006. Coral habitat in the Aleutian Islands of Alaska: depth distribution, fine-scale species associations, and fisheries interactions. Coral Reefs 25:229-238.
- Strasburger, W.W., N. Hillgruber, A.I. Pinchuk, and F.J. MueterFeeding ecology of age-0 walleye pollock (*Gadus chalcogrammus*) and Pacific cod (*Gadus macrocephalus*) in the southeastern Bering Sea. Deep-Sea Res. II 109:172-180.
- Thompson, G.G., J. Conner, S. K. Shotwell, B. Fissel, T. Hurst, B. Laurel, L. Rogers, and E. Siddon. 2020. Assessment of the Pacific cod stock in the Eastern Bering Sea. *In* Plan Team for Groundfish Fisheries of the Bering Sea/Aleutian Islands (compiler), Stock assessment and fishery evaluation report for the groundfish resources of the Bering Sea/Aleutian Islands regions. North Pacific Fishery Management Council, 605 W. 4th Avenue Suite 306, Anchorage, AK 99501. 344 p.
- Thomson, J.A. On the demersal quality of the fertilized eggs of Pacific cod, *Gadus macrocephalus* Tilesius. 1963. J. Fish. Res. Board Can. 20:1087-1088.
- Thorson, J.T., S.J. Barbeaux, D.R. Goethel, K.A. Kearney, N. Laman, J. Nielsen, M. Siskey, K. Siwicke, and G.G. Thompson. 2021. Estimating fine-scale movement rates and habitat preferences using multiple data sources. Fish and Fisheries. <u>https://doi.org/10.1111/faf.12592</u>
- Westrheim, S.J. 1996. On the Pacific cod (*Gadus macrocephalus*) in British Columbia waters, and a comparison with Pacific cod elsewhere, and Atlantic cod (*G. morhua*). Can. Tech. Rep. Fish. Aquat. Sci. 2092. 390 p.
- Yang, M.-S. 2004. Diet changes of Pacific cod (*Gadus macrocephalus*) in Pavlof Bay associated with climate changes in the Gulf of Alaska between 1980 and 1995. Fish. Bull. 102:400-405.
- Yeung, C., and R.A. McConnaughey. 2008. Using acoustic backscatter from a sidescan sonar to explain fish and invertebrate distributions: a case study in Bristol Bay, Alaska. ICES Journal of Marine Science 65:242-254.

D.13 Pacific ocean perch (Sebastes alutus)

D.13.1 Life History and General Distribution

Pacific ocean perch (*Sebastes alutus*) has a wide distribution in the North Pacific from southern California around the Pacific rim to northern Honshu Island, Japan, including the Bering Sea. The species appears to be most abundant in northern British Columbia, the Gulf of Alaska, and the Aleutian Islands. Pacific ocean perch display diel movements, coming off bottom during the day. Adults are found primarily offshore along the continental slope in depths of 180 to 420 m. Seasonal differences in depth distribution

have been noted by many investigators. In the summer, adults inhabit shallower depths, especially those between 180 m and 300 m. In the fall, the fish apparently migrate farther offshore to depths of approximately 300 to 420 m. They reside in these deeper depths until about May, when they return to their shallower summer distribution. This seasonal pattern is probably related to summer feeding and winter spawning. Although small numbers of Pacific ocean perch are dispersed throughout their preferred depth range on the continental slope, most of the population occurs in patchy, localized aggregations. Pacific ocean perch is a semipelagic species, and along the EBS slope they have been observed to move into the water column during the day and onto the bottom at night.

Species distribution modeling indicates that high abundances of early juveniles and subadults in the AI are associated with complex habitats and seamounts, whereas adults are associated with high slopes. Pacific ocean perch are less commonly observed in summer surveys along the EBS slope than along the AI slope, Predicted abundance from EBS species distribution models for early juveniles was higher north of Pribilof Canyon in areas with sponges; predicted abundance of EBS subadults and adults was predicted o be high at depths near 300 m.

There is much uncertainty about the life history of Pacific ocean perch, although generally more is known than for other rockfish species. The species appears to be viviparous, with internal fertilization and the release of live young. Insemination occurs in the fall, and sperm are retained within the female until fertilization takes place approximately 2 months later. The eggs develop and hatch internally, and parturition (release of larvae) occurs in April and May. Information on early life history is very sparse, especially for the first year of life. Positive identification of Pacific ocean perch larvae is not possible at present, but the larvae are thought to be pelagic and to drift with the current. Transformation to an adult form and the assumption of a demersal existence may take place within the first year. Small juveniles probably reside in relatively shallow areas of mixed sand and boulder substrates, and by age 3 begin to migrate to deeper offshore waters of the continental shelf. As they grow, they continue to migrate deeper, eventually reaching the continental slope, where they attain adulthood.

Pacific ocean perch has a low population growth rate, with a low rate of natural mortality (estimated at 0.06), a relatively old age at 50 percent maturity (9 years for females in the Aleutian Islands), and a very old maximum age of 104 years in Aleutian Islands. Despite their viviparous nature, the fish is relatively fecund with number of eggs per female in Alaska ranging from 10,000 to 300,000, depending upon size of the fish.

D.13.2 Relevant Trophic Information

All food studies of Pacific ocean perch have shown them to be overwhelmingly planktivorous. Small juveniles eat mostly calanoid copepods, whereas larger juveniles and adults consume euphausiids as their major prey items. Adults, to a much lesser extent, may also eat small shrimp and squids. It has been suggested that Pacific ocean perch and walleye pollock compete for the same euphausiid prey. Consequently, the large removals of Pacific ocean perch by foreign fishermen in the Gulf of Alaska in the 1960s may have allowed walleye pollock stocks to greatly expand in abundance.

Documented predators of adult Pacific ocean perch include Pacific halibut and sablefish, and it is likely that Pacific cod and arrowtooth flounder also prey on Pacific ocean perch. Pelagic juveniles are consumed by salmon, and benthic juveniles are eaten by lingcod and other large demersal fish.

D.13.3 Habitat and Biological Associations

<u>*Eggs*</u>: Little information is known. Insemination is thought to occur after adults move to deeper offshore waters in the fall. Parturition is reported to occur from 20 to 30 m off the bottom at depths of 360 to 400 m.

Larvae: Little information is known. Earlier information suggested that after parturition, larvae rise quickly to near surface, where they become part of the plankton. Data from British Columbia indicates

that larvae may remain at depths greater than 175 m for some period of time (perhaps two months), after which they slowly migrate upward in the water column.

<u>Pelagic Early Juveniles</u>: After metamorphosis from the larval stage, juveniles may reside in a pelagic stage for an unknown length of time. They eventually become demersal.

<u>Settled Early Juveniles</u>: At age 1 through 5 probably live in very rocky shallower areas. Afterward, they move to progressively deeper waters of the continental shelf. Juvenile Pacific ocean perch are associated with boulders, sponges, and upright coral, and these habitat structures may play an important role for this life stage.

In the EBS, the covariates contributing the most to the final SDM EFH map for this life stage were bottom depth, geographic position, sponge presence, and BPI (Laman et al. 2022). Predicted abundance was highest along the shelf break and upper continental slope from Pribilof Canyon northward where sponges were present and bathymetric features were relatively flat. In the AI, the covariates contributing the most to the final SDM EFH map for this life stage were geographic position, bottom depth, and bottom currents (Harris et al. 2022). Abundance was predicted in locations farther west in 100 - 3—m depths with corals and sponges.

<u>Subadults</u>: Move to progressively deeper waters of the continental shelf. Older juveniles (subadults) are often found together with adults at shallower locations of the continental slope in the summer months. Juvenile Pacific ocean perch are associated with boulders, sponges, and upright coral, and these habitat structures may play an important role for this life stage. In the EBS, the covariates contributing the most to the final SDM EFH map for this life stage were bottom depth and geographic position (Laman et al. 2022). Ensemble-predicted subadult Pacific ocean perch abundance was highest along the shelf break and upper continental slope at around 300 m. In the AI, the covariates contributing the most to the final SDM EFH map for this life stage were geographic position and bottom depth (Harris et al. 2022).

<u>Adults</u>: Commercial fishery data have consistently indicated that adult Pacific ocean perch are found in aggregations over reasonably smooth, trawlable bottom of the continental slope. Generally, they are found in shallower depths (180 to 250 m) in the summer, and deeper (300 to 420 m) in the fall, winter, and early spring. In addition, POP on the EBS slope have been observed to move into the water column during the day, and onto the bottom at night. The best information available at present suggests that adult Pacific ocean perch are a semipelagic species that prefer a flat, pebbled substrate along the continental slope.

In the EBS, the covariates contributing the most to the final SDM EFH map for this life stage were bottom depth and geographic position (Laman et al. 2022). The highest adult Pacific ocean perch abundance was predicted along the shelf break and on to the upper continental slope at depths around 300 m. In the AI, the covariate contributing the most to the final SDM EFH map for this life stage was bottom depth alone with high abundances predicted at moderate epths of 200 – 300 m (Harris et al. 2022).

| Stage - EFH Level | Duration or Age | Diet/Prey | Season/ Time | Location | Water Column | Bottom Type | Oceano- graphic Features | Other |
|---|--|--|---|-------------------------------------|----------------------------------|------------------------------|--------------------------------|-------|
| Eggs | Internal incubation ; ~90 d | NA | Winter | NA | NA | NA | NA | NA |
| Larvae | U; assumed between 60 and 180 days | U; assumed to be micro- zooplankton | spring-summer | MCS, OCS, USP, LSP, BSN | Ρ | NA | U | U |
| Settled Early Juveniles /Subadult s | 3–6 months to 10 years | early juvenile: calanoid copepods; late juvenile: euphausiids | All year | MCS, OCS, USP | P? (early juv. only), D | R (<age 3)</age | U | U |
| Adults | 10–98 years of age | euphausiids | insemination (fall); fertilization, incubation (winter); larval release (spring); feeding in shallower depths (summer) | OCS, USP | SD/SP | CB, G, M?, SM?, MS? | U | U |

| Habitat and Biological Associations: | Pacific ocean perch |
|--------------------------------------|---------------------|
|--------------------------------------|---------------------|

D.13.4 Literature

- Allen, M.J., and G.B. Smith. 1988. Atlas and zoogeography of common fishes in the Bering Sea and northeastern Pacific. U.S. Dep. Commer., NOAA Tech. Rept. NMFS 66, 151 p.
- Boldt, J.L. and C.N. Rooper. 2009. Abundance, condition, and diet of juvenile Pacific ocean perch (*Sebastes alutus*) in the Aleutian Islands. Fish Bull. 107:278-285.
- Brodeur, R.D., 2001. Habitat-specific distribution of Pacific ocean perch (Sebastes alutus) in Pribilof Canyon, Bering Sea. Cont. Shelf Res. 21, 207–224.
- Carlson, H.R., and R.E. Haight. 1976. Juvenile life of Pacific ocean perch, Sebastes alutus, in coastal fiords of southeastern Alaska: their environment, growth, food habits, and schooling behavior. Trans. Am. Fish. Soc. 105:191-201.
- Carlson, H.R., and R.R. Straty. 1981. Habitat and nursery grounds of Pacific rockfish, *Sebastes* spp., in rocky coastal areas of Southeastern Alaska. Mar. Fish. Rev. 43: 13-19.
- Conrath, C.L., C.N. Rooper, RE. Wilborn, B.A. Knoth, and D.T. Jones. 2019. Seasonal habitat use and community structure of rockfishes in the Gule of Alaska. Fish. Res. 219: 105331
- Doyle, M.J. 1992. Patterns in distribution and abundance of ichthyoplankton off Washington, Oregon, and Northern California (1980-1987). U.S. Dep. Commer. NOAA NMFS AFSC Processed Rept. 92-14, 344 p.
- Freese, J.L., Wing, B.L., 2003. Juvenile red rockfish, Sebastes sp., associations with sponges in the Gulf of Alaska. Mar. Fish. Rev. 65, 38–42.
- Gillespie, G.E., R.D. Stanley, and B.M. Leaman. 1992. Early life history of rockfishes in British Columbia; preliminary results of the first year of investigation. Proc. 1992 W. Groundfish Conf. Alderbrook Inn Resort, Union, WA, Jan 27-30, 1992.

- Gunderson, D.R. 1971. Reproductive patterns of Pacific ocean perch (*Sebatodes alutus*) off Washington and British Columbia and their relation to bathymetric distribution and seasonal abundance. J. Fish. Res. Bd. Can. 28: 417-425.
- Gunderson, D.R., and M.O. Nelson. 1977. Preliminary report on an experimental rockfish survey conducted off Monterey, California and in Queen Charlotte Sound, British Columbia during August-September, 1976.
 Prepared for Feb. 15-16, 1977, Interagency Rockfish Survey Coordinating Committee Meeting, NWAFC, Seattle, WA. Unpubl. manuscr. 82 p.
- Harris, J., E. A. Laman, J. L. Pirtle, M. C. Siple, C. N. Rooper, T. P. Hurst, and C. L. Conrath. 2022. Advancing model-based essential fish habitat descriptions for North Pacific species in the Aleutian Islands. U.S. Dep. Commer., NOAA Tech. Memo. NMFS-AFSC-458, 406 p. https://doi.org/10.25923/ffnc-cg42
- Harrison, R.C. 1993. Data report: 1991 bottom trawl survey of the Aleutian Islands area. U.S. Dep. Commer., NOAA Tech. Memo. NMFS-AFSC-12. 144 p.
- Heifetz, J., and D. Ackley. 1997. Bycatch in rockfish fisheries in the Gulf of Alaska. Unpubl. Manuscr. 20 p. (Available from NMFS Auke Bay Laboratory, 11305 Glacier Hwy., Juneau, AK 99801.
- Heifetz, J., J.N. Ianelli, and D.M. Clausen. 1996. Slope rockfish. *In* Stock assessment and fishery evaluation report for the groundfish resources of the Gulf of Alaska, p.229-269. North Pacific Fishery Management Council, 605 W. 4th. Ave., Suite 306, Anchorage, AK 99501-2252.
- Ito, D.H. 1982. A cohort analysis of Pacific ocean perch stocks from the Gulf of Alaska and Bering Sea regions. U.S. Dep. Commer., NWAFC Processed Rept. 82-15, 157 p.
- Ito, D.H., and J.N. Ianelli. 1996. Pacific ocean perch. *In* Stock assessment and fishery evaluation report for the groundfish resources of the Bering Sea/Aleutian Islands regions, p.331-359. North Pacific Fishery Management Council, 605 W. 4th. Ave., Suite 306, Anchorage, AK 99501-2252.
- Kendall, A.W., and W.H. Lenarz. 1986. Status of early life history studies of northeast Pacific rockfishes. Proc. Int. Rockfish Symp. Oct. 1986, Anchorage Alaska; p. 99-117.
- Krieger, K.J. 1993. Distribution and abundance of rockfish determined from a submersible and by bottom trawling. Fish. Bull., U.S. 91:87-96.
- Laman, E.A., Kotwicki, S., Rooper, C.N., 2015. Correlating environmental and biogenic factors with abundance and distribution of Pacific ocean perch (*Sebastes alutus*) in the Aleutian Islands, Alaska. Fish, Bull. U.S. 113, 270–289.
- Laman, E. A., J. L. Pirtle, J. Harris, M. C. Siple, C. N. Rooper, T. P. Hurst, and C. L. Conrath. 2022. Advancing model-based essential fish habitat descriptions for North Pacific species in the Bering Sea. U.S. Dep. Commer., NOAA Tech. Memo. NMFS-AFSC-459, 538 p. https://doi.org/10.25923/y5gc-nk42
- Love, M.S., Carr, M.H., Haldorson, L.J., 1991. The ecology of substrate associated juveniles of the genus Sebastes. Environ. Biol. Fish. 30, 225–243.
- Martin, M.H. and D.M. Clausen. 1995. Data report: 1993 Gulf of Alaska bottom trawl survey. U.S. Dep. Commer., NOAA Tech. Memo. NMFS-AFSC-59. 217 p.
- Matarese, A.C., A.W. Kendall, Jr., D.M. Blood, and B.M. Vinter. 1989. Laboratory guide to early life history stages of northeast Pacific fishes. U.S. Dep. Commer. NOAA Tech. Rept. NMFS 80, 652 p.
- Matthews, K.R., J.R. Candy, L.J. Richards, and C.M. Hand. 1989. Experimental gill net fishing on trawlable and untrawlable areas off northwestern Vancouver Island, from the MV Caledonian, August 15-28, 1989. Can. Manuscr. Rep. Fish. Aquat. Sci. 2046, 78 p.
- Mattson, C.R., and B.L. Wing. 1978. Ichthyoplankton composition and plankton volumes from inland coastal waters of southeastern Alaska, April-November 1972. U.S. Dep. Commer., NOAA Tech. Rept. NMFS SSRF-723, 11 p.
- Moser, H.G., 1996. SCORPAENIDAE: scorpionfishes and rockfishes. *In*: Moser, H.G., editor. The early stages of fishes in the California Current region, p. 733-795. CalCOFI Atlas No.33. 1505 p.
- NOAA (National Oceanic and Atmospheric Administration). 1990. Pacific ocean perch, *Sebastes alutus. In*: West coast of North America coastal and ocean zones strategic assessment: data atlas. Invertebrate and fish volume, Plate 3.2.20. U.S. Dep. Commer. NOAA. OMA/NOS, Ocean Assessments Division, Strategic Assessment Branch.

- Ronholt, L.L., K. Teshima, and D.W. Kessler. 1994. The groundfish resources of the Aleutian Islands region and southern Bering Sea 1980, 1983, and 1986. U.S. Dep. Commer., NOAA Tech. Memo. NMFS-AFSC-31. 351 p.
- Rooper, C.N. 2008. An ecological analysis of rockfish (*Sebates* spp.) assesmblages in the North Pacific Ocean along broad-scale gradients. Fish Bull. 106:1-11.
- Rooper, C.N. and J. L. Boldt. 2005. Distribution of juvenile Pacific ocean perch *Sebastes alutus* in the Aleutian Islands in relation to benthic habitat. Alaska Fisheries Research Bulletin 11(2):102-112.
- Rooper, C.N., J.L. Boldt, S Batten, and C. Gburski. 2012. Growth and production of Pacific ocean perch (*Sebastes alutus*) in nursery habitats in the Gulf of Alaska. Fish. Oceanog. 21:415-429.
- Rooper, C.N., J. L. Boldt, and M. Zimmermann. 2007. An assessment of juvenile Pacific Ocean perch (Sebastes alutus) habitat use in a deepwater nursery. Estuarine, Coastal and Shelf Science 75:371-380
- Rooper, C.N., G.R. Hoff, and A. DeRobertis. 2010. Assessing habitat utilization and rockfish (*Sebastes* spp.) biomass on an isolated rocky ridge using acoustics and stereo image analysis. Can J. Fish. Aquat. Sci. 67:1658-1670.
- Seeb, L.W. 1993. Biochemical identification of larval rockfishes of the genus *Sebastes*. Final Report Contract #43ABNF001082. U.S. Dept. Commer. NOAA/NMFS NWAFC/RACE Division, Seattle, WA. 28 p.
- Seeb, L.W., and A.W. Kendall, Jr. 1991. Allozyme polymorphisms permit the identification of larval and juvenile rockfishes of the genus *Sebastes*. Environmental Biology of Fishes 30:191-201.
- Spencer, P.D., and J.N. Ianelli. 2014. Assessment of the Pacific ocean perch stock in the eastern Bering Sea and Aleutian Islands. *In* Stock assessment and fishery evaluation report for the groundfish resources of the Bering Sea/Aleutian Islands regions, pp. 1329-1394. North Pacific Fishery Management Council, 605 W. 4th Ave, suite 306. Anchorage, AK 99501.
- Stark, J.W., and D.M. Clausen. 1995. Data report: 1990 Gulf of Alaska bottom trawl survey. U.S. Dep. Commer., NOAA Tech. Memo. NMFS-AFSC-49. 221 p.
- Stein, D.L., Tissot, B.N., Hixon, M.A., Barss, W., 1992. Fish-habitat associations on a deep reef at the edge of the Oregon continental shelf. Fish. Bull. U.S. 90, 540–551.
- Westrheim, S.J. 1970. Survey of rockfishes, especially Pacific ocean perch, in the northeast Pacific Ocean, 1963-66. J. Fish. Res. Bd. Canada 27: 1781-1809.
- Westrheim, S.J. 1975. Reproduction, maturation, and identification of larvae of some *Sebastes* (Scorpaenidae) species in the northeast Pacific Ocean. J. Fish. Res. Board Can. 32: 2399-2411.
- Williams, K., Rooper, C.N., Towler, R., 2010. Use of stereo camera systems for assessment of rockfish abundance in untrawlable areas and for recording pollock behavior during midwater trawls. Fish. Bull. 108, 352–362.
- Wing, B.L. 1985. Salmon stomach contents from the Alaska troll logbook program, 1977-84. U.S. Dep. Commer., NOAA Tech. Memo. NMFS F/NWC-91. 41 p.
- Wing, B.L., C. Derrah, and V. O'Connell. 1997. Ichthyoplankton in the eastern Gulf of Alaska, May 1990. U.S. Dept. Commer., NOAA Tech. Memo. NMFS-AFSC-376, 42 p.
- Wolotira, R.J., Jr., T.M. Sample, S.F. Noel, and C.R. Iten. 1993. Geographic and bathymetric distributions for many commercially important fishes and shellfishes off the west coast of North America, based on research survey and commercial catch data, 1912-1984. U. S. Dep. Commer., NOAA Tech. Memo. NMFS - AFSC-6, 184 p.
- Yang, M-S. 1993. Food habits of the commercially important groundfishes in the Gulf of Alaska in 1990. U.S. Dep. Commer., NOAA Tech. Memo. NMFS-AFSC-22, 150 p.
- Yang, M-S. 1996. Diets of the important groundfishes in the Aleutian Islands in summer 1991. U.S. Dep. Commer., NOAA Tech. Memo. NMFS-AFSC-60, 105 p.
- Yang, M-S, K. Dodd, R. Hibpshman, and A. Whitehouse. 1996. Food Habits of Groundfishes in the Gulf of Alaska in 1999 and 2001. U.S. Dep. Commer., NOAA Tech. Memo. NMFS-AFSC-164, 199 p.

D.14 Rougheye rockfish (Sebastes aleutianus) and Blackspotted rockfish (Sebastes melanostictus)

D.14.1 Life History and General Distribution

Fish in Alaska previously referred to as rougheye rockfish have recently been recognized as consisting of two species, rougheye rockfish (*Sebastes aleutianus*) and blackspotted rockfish (*Sebastes melanostictus*) (Orr and Hawkins 2008). Most of the information on rougheye/blackspotted rockfish was obtained prior to recognition of blackspotted rockfish as a separate species, and thus refers to the two species complex. Love et al. (2002) reports that rougheye rockfish are found along the northwest slope of the eastern Bering Sea, throughout the Aleutian Islands, west to the Kamchatka Peninsula and Japan, and south to Point Conception, California, although this distribution likely reflects the combined blackspotted/rougheye group. Recent trawl surveys indicate that rougheye rockfish are uncommon in the Aleutian Islands, where the two species complex is predominately composed of blackspotted rockfish. Methods for distinguishing the two species from each other are still being refined, and are evaluated by verifying field IDs with genetic IDs.

Information for the larval and juvenile stages of rougheye/blackspotted rockfish is very limited. Rougheye/blackspotted rockfish are viviparous, as females release larvae rather than eggs. Parturition (the release of larvae) can occur from December through April (McDermott 1994). Identification of larvae can be made with genetic techniques (Gray et al. 2006), although this technique has not been used to produce a broad scale distribution of the larval stage. Species identification based on morphological characteristics is difficult because of overlapping characteristics among species, as few rockfishes species in the north Pacific have published descriptions of the complete larval developmental series. Subadult blackspotted and rougheye rockfish are found in Alaska Fisheries Science Center summer trawl surveys throughout the AI, but are less commonly observed in the EBS. Length frequency distributions from Aleutian Islands summer trawl survey indicate that small blackspotted/rougheye rockfish (less than 350 mm) are found throughout a range of depths but primarily in shallower water (200 to 300 m) than larger fish. As adults, rougheye/blackspotted rockfish occur primarily at depths from 300 to 500 m. These observations are consistent with species distribution models, which indicate subadults have a larger EFH area than adults because they extend to shallower depths. In the EBS, habitat models predicted higher densities in areas near the head of submarine canyons. In the AI, habitat models predict high densities in areas near ocean passes, with weak but variable currents.

Though relatively little is known about their biology and life history, rougheye/blackspotted rockfish appear to be *K*-selected with late maturation, slow growth, extreme longevity, and low natural mortality. Age at 50 percent maturity has been estimated at 20.3 years for female blackspotted/rougheye rockfish in the Gulf of Alaska (McDermott 1994), as this study occurred prior to recognition of blackspotted rougheye as a separate species. Conrath (2017) estimated maturity separately for the two species, and obtained lengths at 50% maturity of 450 mm for each species, and age of 50% maturity of 19.6 years for rougheye rockfish and 27.4 for blackspotted rockfish. Maturity information is not available for the Bering Sea and Aleutian Islands (BSAI) management area. A maximum age of 121 has been reported from sampling in the Aleutian Islands trawl survey.

D.14.2 Relevant Trophic Information

Pandalid and hippolytid shrimp are the largest components of the rougheye/blackspotted rockfish diet (Yang 1993, 1996, Yang and Nelson 2000). In a study of diet data collected from specimens from the Aleutian Islands trawl survey, Yang (2003) found that the diet of large rougheye/blackspotted rockfish had proportionally more fish (e.g., myctophids) than small rougheye/blackspotted, whereas smaller blackspotted/rougheye consumed proportionally more shrimp. It is uncertain the main predators of rougheye/blackspotted rockfish.

D.14.3 Habitat and Biological Associations

Eggs: The timing of reproductive events is apparently protracted. Parturition (the release of larvae) in the GOA may occur from March to May (Conrath 2017).

Larvae: Limited information is available regarding the habitats and biological associations of blackspotted/rougheye rockfish larvae, in part because of the difficulty of using morphological characteristics to identify blackspotted/rougheye rockfish larvae.

<u>Settled Early Juveniles</u>: Very little information is available regarding the habitats and biological associations of younger juvenile rougheye/blackspotted rockfish.

<u>Subadults</u>: Species distribution models indicate that subadult rougheye/blackspotted rockfish occur at shallower depths than adults (i.e., as shallow as 200 - 250 m). In the EBS, the covariates contributing the most to the final SDM EFH map for this life stage were bottom depth, geographic position, bottom current, and slope (Laman et al. 2022). Abundance was highest at around 300 m over the southern outer shelf domain and upper continental slope with southeasterly bottom current over increasing slope. In the AI, the covariates contributing the most to the final SDM EFH map for this life stage were bottom depth, geographic position, current, and current variability (Harris et al. 2022). Predicted abundances were high around 300 m depth and at areas along the edge of the continental slope between 300 – 500 m depth contours.

<u>Adults</u>: Adults are demersal and generally occur at depths between 300 m and 500 m. Submersible work in southeast Alaska indicates that rougheye/blackspotted rockfish were associated with habitats containing frequent boulders, steep slopes (more than 20°) and sand-mud substrates (Krieger and Ito 1999). Krieger and Wing (2002) found that large rockfish had a strong association with *Primnoa* spp. coral growing on boulders, and it is likely than many of these large rockfish were rougheye/blackspotted rockfish. Species distribution modeling indicates that high density areas in the AI are predicted to occur near ocean passes, with weak but variable currents.

In the EBS, the covariates contributing the most to the final SDM EFH map for this life stage were bottom depth, geographic position, and bottom current (Laman et al. 2022) and abundance was highest at depths around 400 m along the southern part of the upper continental slope with southwesterly bottom currents. In the AI, the covariates contributing the most to the final SDM EFH map for this life stage were bottom depth, geographic position, current variability, and bottom temperature (Harris et al. 2022). Their distribution was similar to subadults with an ideal bottom depth around 300 m.

| Stage - EFH Level | Duration or Age | Diet/Prey | Season/ Time | Location | Water Column | Bottom Type | Oceano- graphic Features | Other |
|-----------------------------------|---------------------|-------------------------------|--------------------------|-----------------|-----------------|------------------------------|--------------------------------|-------|
| Eggs | NA | NA | NA | NA | NA | NA | NA | |
| Larvae | U | U | parturition: Mar- May | U | probabl y P | NA | U | |
| Settled Early Juvenile s | U | U | U | U, OCS, USP? | probabl y N | U | U | |
| Subadul ts | up to ~ 20 years | U | U | U, OCS, USP? | probabl y D | U | U | |
| Adults | > 20 years | shrimp squid myctophids | year-round? | OCS, USP | D | M, S, R, SM, CB, MS, G | U | |

Habitat and Biological Associations: Rougheye and Blackspotted Rockfish

D.14.4 Literature

- Allen, M.J., and G.B. Smith. 1988. Atlas and zoogeography of common fishes in the Bering Sea and Northeastern Pacific. U.S. Dep. Commerce, NOAA Tech. Rept. NMFS 66, 151 p.
- Archibald, C. P., W. Shaw, and B. M. Leaman. 1981. Growth and mortality estimates of rockfishes (Scorpaenidae) from B.C. coastal waters, 1977-79. Can. Tech. Rep. Fish. Aquat. Sci. 1048, 57 p.
- Chilton, D. E., and R. J. Beamish. 1982. Age determination methods for fishes studied by the Groundfish Program at the Pacific Biological Station. Can. Spec. Publ. Fish. Aquat. Sci. 60, 102 p.
- Conrath, C.L. 2017. Maturity, Spawning Omission, and Reproductive Complexity of Deepwater Rockfish. Trans. A. Fish. Soc. 146:495-507.
- Gray, A.K., A.W. Kendall, B.L. Wing, M.G. Carls, J. Heifetz, Z. Li, and A.J. Gharrett. 2006. Identification and first documentation of larval rockfishes in Southeast Alaskan waters was possible using mitochondrial markers but not pigmentation patterns. Trans. Am. Fish. Soc. 135: 1-11.
- Harris, J., E. A. Laman, J. L. Pirtle, M. C. Siple, C. N. Rooper, T. P. Hurst, and C. L. Conrath. 2022. Advancing model-based essential fish habitat descriptions for North Pacific species in the Aleutian Islands. U.S. Dep. Commer., NOAA Tech. Memo. NMFS-AFSC-458, 406 p. https://doi.org/10.25923/ffnc-cg42
- Heifetz, J., J.N. Ianelli, and D.M. Clausen. 1996. Slope rockfish. In Stock assessment and fishery evaluation report for the 1997 Gulf of Alaska groundfish fishery, p. 230-270. North Pacific Fishery Management Council, 605 W. 4th Avenue, Suite 306, Anchorage, AK 99501.
- Kramer, D.E., and V.M. O'Connell. 1986. Guide to northeast Pacific rockfishes, Genera *Sebastes* and *Sebastolobus*. Marine Advisory Bulletin No. 25: 1-78. Alaska Sea Grant College Program, University of Alaska.
- Krieger, K. 1992. Shortraker rockfish, *Sebastes borealis*, observed from a manned submersible. Mar. Fish. Rev., 54(4): 34-37.
- Krieger, K.J. 1993. Distribution and abundance of rockfish determined from a submersible and by bottom trawling. Fish. Bull. 91:87-96.
- Krieger, K.J., and D.H. Ito. 1999. Distribution and abundance of shortraker rockfish, *Sebastes borealis*, and rougheye rockfish, *S. aleutianus*, determined from a manned submersible. Fish. Bull. 97: 264-272.
- Krieger, K.J., and B.L. Wing. 2002. Megafauna associations with deepwater corals (*Primnoa* spp.) in the GOA. Hydrobiologia 471: 83-90.
- Laman, E. A., J. L. Pirtle, J. Harris, M. C. Siple, C. N. Rooper, T. P. Hurst, and C. L. Conrath. 2022. Advancing model-based essential fish habitat descriptions for North Pacific species in the Bering Sea. U.S. Dep. Commer., NOAA Tech. Memo. NMFS-AFSC-459, 538 p. https://doi.org/10.25923/y5gc-nk42
- Love, M.S., M. Yoklovich, and L. Thorsteinson. 2002. The rockfishes of the northeast Pacific. University of California Press, Berkeley. 405 p.

- McDermott, S.F. 1994. Reproductive biology of rougheye and shortraker rockfish, *Sebastes aleutianus* and *Sebastes borealis*. Masters Thesis. Univ. Washington, Seattle.76 p.
- Orr, J.W. and S. Hawkins. 2008. Species of the rougheye rockfish complex: resurrection of *Sebastes melanostictus* (Matsubara 1934) and a redescription of *Sebastes aleutianus* (Jordan and Evermann, 1898) (Teleostei: Scorpaeniformes). Fish. Bull. 106(2):111-134
- Sigler, M.F., and H.H. Zenger, Jr. 1994. Relative abundance of Gulf of Alaska sablefish and other groundfish based on the domestic longline survey, 1989. NOAA Tech. Memo. NMFS-AFSC-40.
- Wolotira, R.J., Jr., T.M. Sample, S.F. Noel, and C.R. Iten. 1993. Geographic and bathymetric distributions for many commercially important fishes and shellfishes off the west coast of North America, based on research survey and commercial catch data, 1912-84. U.S. Dep. Commerce, NOAA Tech. Memo. NMFS-AFSC-6, 184 p.
- Yang, M-S. 1993. Food habits of the commercially important groundfishes in the Gulf of Alaska in 1990. U.S. Dep. Commerce, NOAA Tech. Memo. NMFS-AFSC-22, 150 p.
- Yang, M-S. 1996. Diets of the important groundfishes in the Aleutian Islands in summer 1991. U.S. Dep. Commerce, NOAA Tech. Memo. NMFS-AFSC-60, 105 p.
- Yang, M-S. 2003. Food habits of the important groundfishes in the AI in 1994 and 1999. AFSC Proc. Rep 2003-07. 233 p. (Available from NMFS, Alaska Fisheries Science Center, 7600 Sand Point Way NE, Seattle, WA 98115).
- Yang, M.S. and M.W. Nelson. 2000. Food habits of the commercially important groundfishes in the Gulf of Alaska in 1990, 1993, and 1996. NOAA Tech. Memo. NMFS-AFSC-112. 174 p.

D.15 Sablefish (Anoplopoma fimbria)

D.15.1 Life History and General Distribution

Sablefish are distributed from Mexico through the GOA to the Aleutian Chain, Bering Sea, along the Asian coast from Sagami Bay, and along the Pacific sides of Honshu and Hokkaido Islands and the Kamchatka Peninsula. Adult sablefish occur along the continental slope, shelf gullies, and in deep fjords such as Prince William Sound and southeast Alaska, at depths generally greater than 200 m. Adults are assumed to be demersal because they are caught in bottom trawls and with bottom longline gear. Spawning or very ripe sablefish are observed in late winter or early spring along the continental slope. Eggs are apparently released near the bottom where they incubate. After hatching and yolk adsorption, the larvae rise to the surface, where they have been collected with neuston nets. Larvae are oceanic through the spring and by late summer, small pelagic juveniles (100 to 150 mm) have been observed along the outer coasts of Southeast Alaska, where they move into shallow waters to spend their first winter. During most years, there are only a few places where juveniles have been found during their first winter and second summer. It is not clear if the juvenile distribution is highly specific or appears so because sampling is sparse. During the occasional times of large year-classes, the juveniles are easily found in many inshore areas during their second summer. They are typically 300 to 400 mm long during their second summer, after which they leave the nearshore bays. One or two years later, they begin appearing on the continental shelf and move to their adult distribution as late juveniles or mature adults (Hanselman et al. 2015).

While pelagic oceanic conditions determine the egg, larval, and juvenile survival through their first summer, juvenile sablefish spend 3 to 4 years in demersal habitat along the shorelines and continental shelf before they recruit to their adult habitat, primarily along the upper continental slope, outer continental shelf, and deep gullies. As juveniles in the inshore waters and on the continental shelf, they are subject to a myriad of factors that determine their ability to grow, compete for food, avoid predation, and otherwise survive to adulthood. A potential driver of recruitment is sea surface temperature (SST) using short-term projections (1-5 years) (Shotwell et al. 2014). Recruitment success did not appear to be directly related to the presence of El Niño or eddies, but these phenomena could potentially influence recruitment indirectly in years following their occurrence (Sigler et al. 2001). Evaluating the overlap of

fisheries can provide predictors of sablefish recruitment as well. When evaluating predictors of sablefish recruitment for the Ecosystem and Socioeconomic Profile of the Sablefish stock in Alaska, the highest ranked variables were the summer juvenile sablefish CPUE from the ADF&G large mesh survey and the catch from the arrowtooth flounder fishery in the GOA (Shotwell et al. 2021). Sablefish recruitment has a weak relationship with spawning stock biomass, some of these factors may help explain and predict recruitment by determining the quality instead of the quantity of the annual spawning stock (Shotwell et al. 2021).

The estimated productivity and sustainable yield of the combined EBS, AI, and GOA sablefish stock have declined steadily since the late 1970s, but has rebuilt rapidly since the mid-2010s. There were episodic years of strong recruitment in the current physical regime starting in 1977. Over the last decade, there have been at least three extremely large and well above average year classes (i.e., in 2014, 2016, and 2017). The recent period of high recruitment could be related to environmental conditions, particularly marine heatwaves, which may provide an advantage to fast growing sablefish larvae that exhibit opportunistic feeding strategies during early life history stages (Shotwell et al. 2021).

Size ranges for EBS and AI sablefish life history stages are 150 - 399 mm fork length for settled early juveniles, 400 - 585 mm for subadults, and > 585 mm for adults (size at 50% maturity being 585 mm) (Sasaki 1985, Rodgveller et al. 2016, Pirtle et al. 2019).

D.15.2 Relevant Trophic Information

Larval sablefish feed on a variety of small zooplankton ranging from copepod nauplii to small amphipods. The epipelagic juveniles feed primarily on macrozooplankton and micronekton (i.e., euphausiids).

Gao et al. (2004) studied stable isotopes in otoliths of juvenile sablefish from Oregon and Washington and found that as the fish increased in size they shifted from midwater prey to more benthic prey. In nearshore southeast Alaska, juvenile sablefish (200-450 mm) diets included fish such as Pacific herring and smelts and invertebrates such as krill, amphipods and polychaete worms (Coutré et al. 2015). In late summer, juvenile sablefish also consumed post-spawning pacific salmon carcass remnants in high volume revealing opportunistic scavenging (Coutré et al. 2015). Young-of-the-year sablefish are commonly found in the stomachs of salmon taken in the Southeast Alaska troll fishery during the late summer. Nearshore residence during their second year provide the opportunity to feed on salmon fry and smolts during the summer months.

In their demersal stage, juvenile sablefish less than 600 mm feed primarily on euphausiids, shrimp, and cephalopods (Yang and Nelson 2000, Yang et al. 2006), while sablefish greater than 600 mm feed more on fish. Both juvenile and adult sablefish are considered opportunistic feeders. Fish most important to the sablefish diet include pollock, eulachon, capelin, Pacific herring, Pacific cod, Pacific sand lance, and some flatfish, with pollock being the most predominant (10 to 26 percent of prey weight, depending on year). Squid, euphausiids, pandalid shrimp, Tanner crabs, and jellyfish were also found; squid being the most important of the invertebrates (Yang and Nelson 2000, Yang et al. 2006). Feeding studies conducted in Oregon and California found that fish made up 76 percent of the adult sablefish diet (Laidig et al. 1997). Off the southwest coast of Vancouver Island, euphausiids were the dominant prey (Tanasichuk 1997). Among other groundfish in the GOA, the diet of sablefish overlaps mostly with that of large flatfish, arrowtooth flounder, and Pacific halibut (Yang and Nelson 2000). Nearshore residence during their second year provides the opportunity to feed on salmon fry and smolts during the summer months.

D.15.3 Habitat and Biological Associations

<u>Settled Early Juveniles</u>: In the EBS, the covariates contributing the most to the final SDM EFH map for this life stage were geographic position, bottom temperature, ROMS bottom current, and presence of sea whips/sea pens (Laman et al. 2022). Predicted abundance was highest in the southern EBS along the Alaska Peninsula with increasing bottom temperatures, southerly flowing bottom currents, and where sea whips and sea pens were present.

<u>Subadults</u>: In the EBS, the covariates contributing the most to the final SDM EFH map for this life stage were geographic position, bottom depth, bottom temperature, and bottom currents (Laman et al. 2022). Ensemble-predicted subadult sablefish abundance was highest over the outer shelf and upper continental slope near the head of the Bering Canyon at depths around 600 m with increasing bottom temperatures and with bottom currents generally flowing to the north east. In the AI, the covariates contributing the most to the final SDM EFH map for this life stage were bottom depth, geographic position, and bottom temperature (Harris et al. 2022). The ensemble predicted that abundance would be highest in areas east of 180°, with deeper depths and warmer bottom temperatures, and higher on the south side of the AI chain like south of Unalaska Island.

<u>Adults</u>: In the EBS, the covariates contributing the most to the final SDM EFH map for this life stage were bottom depth, geographic position, and ROMS bottom current, with the highest abundance predicted at around 700 m along the upper continental slope with current flow generally to the north and northeast (Laman et al. 2022). In the AI, the covariates contributing the most to the final SDM EFH map for this life stage were bottom depth and geographic position (Harris et al. 2022). Similar to subadults, adult sablefish were predicted to be abundant in the eastern AI and in deep water and along the continental slope east of 180°.

| Stage - EFH Level | Duration or Age | Diet/Prey | Season/ Time | Location | Water Column | Bottom Type | Oceano- graphic Features | Other |
|-------------------------------|-------------------|--|---|---|---|--|--------------------------------|-------|
| Eggs | 14–20 days | NA | late winter– early spring: Dec–Apr | USP, LSP, BSN | P, 200– 3,000 m | NA | U | |
| Larvae | up to 3 months | copepod nauplii, small copepodites | spring– summer: Apr–July | MCS, OCS, USP, LSP, BSN | N, neustonic near surface | NA | U | |
| Settled Early Juveniles | to 3 yrs | small prey fish, sandlance, salmon, herring, polychaete worms, krill, and salmon caracasess near stream mouths | | OCS, MCS, ICS, during first summer, then observed in BAY, IP, till end of 2 nd summer; not observed till found on shelf | P when offshore during first summer, then D, SD/SP when inshore | NA when pelagic. The bays where observed were soft bottomed, but not enough observed to assume typical. | U | |
| Subadults | 3–5 yrs | opportunisti c: other fish, shellfish, worms, jellyfish, fishery discards | all year | continenta I slope, and deep shelf gulleys and fjords. | caught with bottom tending gear. presuma bly D | varies | U | |
| Adults | 5 yrs to 35+ | opportunisti c: other fish, shellfish, worms, squid, jellyfish, fishery discards | apparentl y year round, spawning movemen ts (if any) are undescrib ed | continenta I slope, and deep shelf gulleys and fjords. | caught with bottom tending gear. presuma bly D | varies | U | |

Habitat and Biological Associations: Sablefish

D.15.4 Literature

- Allen, M.J., and G.B. Smith. 1988. Atlas and Zoogeography of common fishes in the Bering Sea and northeastern Pacific. U.S. Dep. Commer., NOAAS Tech. Rept. NMFS 66, 151 p.
- Boehlert, G.W., and M.M. Yoklavich. 1985. Larval and juvenile growth of sablefish, Anoplopoma fimbria, as determined from otolith increments. Fish. Bull. 83:475-481.
- Coutré, K. M., A.H. Beaudreau, and P.W. Malecha. 2015. Temporal Variation in Diet Composition and Use of Pulsed Resource Subsidies by Juvenile Sablefish. Transactions of the American Fisheries Society, 144(4), 807-819.

Fredin, R. A. 1987. History of regulation of Alaska groundfish fisheries. NWAFC Processed Report 87_07.

Gao, Y., S.H. Joner, R.A. Svec, and K.L. Weinberg. 2004. Stable isotopic comparison in otoliths of juvenile sablefish (Anoplopoma fimbria) from waters off the Washington and Oregon coast. Fisheries Research, 68(1), 351-360.

- Grover, J.J., and B.L. Olla. 1986. Morphological evidence for starvation and prey size selection of sea-caught larval sablefish, Anoplopoma fimbria. Fish. Bull. 84:484-489.
- Grover, J.J., and B.L. Olla. 1987. Effects of and El Niño event on the food habits of larval sablefish, Anoplopoma fimbria, off Oregon and Washington. Fish. Bull. 85: 71-79.
- Grover, J.J., and B.L. Olla. 1990. Food habits of larval sablefish, Anoplopoma fimbria from the Bering Sea. Fish Bull. 88:811-814.
- Hanselman, D.H., J. Heifetz, K.B. Echave, and S.C. Dressel. 2015. Move it or lose it: Movement and mortality of sablefish tagged in Alaska. Canadian Journal of Fish and Aquatic Sciences. http://www.nrcresearchpress.com/doi/abs/10.1139/cjfas-2014-0251
- Hanselman, D.H., C. Lunsford, and C. Rodgveller. 2015. Assessment of the sablefish stock in Alaska. In Stock assessment and fishery evaluation report for the groundfish resources of the GOA and BS/AI. North Pacific Fishery Management Council, 605 W 4th Ave, Suite 306 Anchorage, AK 99501.
- Harris, J., E. A. Laman, J. L. Pirtle, M. C. Siple, C. N. Rooper, T. P. Hurst, and C. L. Conrath. 2022. Advancing model-based essential fish habitat descriptions for North Pacific species in the Aleutian Islands. U.S. Dep. Commer., NOAA Tech. Memo. NMFS-AFSC-458, 406 p. https://doi.org/10.25923/ffnc-cg42
- Hunter, J.R., B.J. Macewiccz, and C.A. Kimbrell. 1989. Fecundity and other aspects of the reproduction of Sablefish, Anoplopoma fimbria, in Central California Waters. Calif. Coop. Fish. Invst. Rep. 30: 61-72.
- Kendall, A.W., Jr., and A.C. Matarese. 1984. Biology of eggs, larvae, and epipelagic juveniles of sablefish, Anoplopoma fimbria, in relation to their potential use in management. Mar. Fish. Rev. 49(1):1-13.
- Laidig, T. E., P. B. Adams, and W. M. Samiere. 1997. Feeding habits of sablefish, *Anoplopoma fimbria*, off the coast of Oregon and California. *In* M. Saunders and M. Wilkins (eds.). Proceedings of the International Symposium on the Biology and Management of Sablefish. pp 65-80. NOAA Tech. Rep. 130. Mason, J.C., R.J. Beamish, and G.A. McFralen. 1983. Sexual maturity, fecundity, spawning, and early life history of sablefish (Anoplopoma fimbria) off the Pacific coast of Canada. Can. J. Fish. Aquat. Sci. 40:2121-2134.
- Laman, E. A., J. L. Pirtle, J. Harris, M. C. Siple, C. N. Rooper, T. P. Hurst, and C. L. Conrath. 2022. Advancing model-based essential fish habitat descriptions for North Pacific species in the Bering Sea. U.S. Dep. Commer., NOAA Tech. Memo. NMFS-AFSC-459, 538 p. https://doi.org/10.25923/y5gc-nk42
- McFarlane, G.A., and R.J. Beamish. 1992. Climatic influence linking copepod production with strong year-classes in sablefish, Anoplopoma fimbria. Can J. Fish. Aquat. Sci. 49:743-753.
- Moser, H.G., R.L. Charter, P.E. Smith, N.C.H. Lo., D.A. Ambrose, C.A. Meyer, E.M. Sanknop, and W. Watson. 1994. Early life history of sablefish, Anoplopoma fimbria, off Washington, Oregon, and California with application to biomass estimation. Calif. Coop. Oceanic Fish. Invest. Rep. 35:144-159.
- NOAA (National Oceanic and Atmospheric Administration). 1990. Sablefish, Anoplopoma fimbria. Pl 3.2.22. In: West Coast of North America Coastal and Ocean Zones Strategic Assessment Data Atlas. Invertebrate and Fish Volume. U.S. Dep. Commer. NOAA. OMA/NOS, Ocean Assessment Division, Strategic Assessment Branch.
- Pirtle, J. L., S. K. Shotwell, M. Zimmermann, J. A. Reid, and N. Golden. 2019. Habitat suitability models for groundfish in the Gulf of Alaska. Deep-Sea Res. Pt. II. <u>https://doi:10.1016/j.dsr2.2017.12.005</u>.
- Rodgveller, C.J., Stark, J.W., Echave, K.B. and Hulson, P.J.F., 2016. Age at maturity, skipped spawning, and fecundity of female sablefish (Anoplopoma fimbria) during the spawning season. Fishery Bulletin, 114(1).
- Rutecki, T.L. and E.R. Varosi. 1993. Distribution, age, and growth of juvenile sablefish in Southeast Alaska. Paper presented at International Symposium on the Biology and Management of Sablefish. Seattle, Wash. April 1993.
- Rutecki, T.L. and E.R. Varosi. 1993. Migrations of Juvenile Sablefish in Southeast Alaska. Paper presented at International Symposium on the Biology and Management of Sablefish. Seattle, Wash. April 1993.
- Sasaki, T. 1985. Studies on the sablefish resources in the North Pacific Ocean. Bulletin 22, (1-108), Far Seas Fishery Laboratory. Shimizu, 424, Japan.
- Shotwell, S.K., D.H. Hanselman, and I.M. Belkin. 2014. Toward biophysical synergy: Investigating advection along the Polar Front to identify factors influencing Alaska sablefish recruitment. Deep-Sea Res. II, http://dx.doi.org/10.1016/j.dsr2.2012.08.024.

- Shotwell, S. K., D. Goethel, A. Deary, K. Echave, B. Fissel, D. Hanselman, C. Lunsford, K. Siwicke, J. Sullivan, M. Szymkowiak, A. Tyrell, B. Williams, and S. Zador. 2021. Ecosystem and Socioeconomic Profile of the Sablefish stock in Alaska - Report Card. *In*: Stock assessment and fishery evaluation report for the groundfish resources of the GOA and BS/AI. North Pacific Fishery Management Council, 605 W 4th Ave, Suite 306 Anchorage, AK 99501.
- Sigler, M.F., E.R. Varosi, and T.R. Rutecki. 1993. Recruitment curve for sablefish in Alaska based on recoveries of fish tagged as juveniles. Paper presented at International Symposium on the Biology and Management of Sablefish. Seattle, Wash. April 1993.
- Sigler, M. F., T. L. Rutecki, D. L. Courtney, J. F. Karinen, and M.-S.Yang. 2001. Young-of-the-year sablefish abundance, growth, and diet. Alaska Fisheries Research Bulletin 8(1): 57-70.
- Smith, G.B., G.E. Walters, P.A. Raymore, Jr., and W.A, Hischberger. 1984. Studies of the distribution and abundance of juvenile groundfish in the northwestern Gulf of Alaska, 1980-82: Part I, Three-year comparisons. NOAA Tech. Memo. NMFS F/NWC-59. 100p.Tanasichuk, R. W. 1997. Diet of sablefish, *Anoplopoma fimbria*, from the southwest coast of Vancouver Island. *In* M. Saunders and M. Wilkins (eds.). Proceedings of the International Symposium on the Biology and Management of Sablefish. pp 93-98. NOAA Tech. Rep. 130.
- Tanasichuk, R. W. 1997. Diet of sablefish, Anoplopoma fimbria, from the southwest coast of Vancouver Island. In M. Saunders and M. Wilkins (eds.). Proceedings of the International Symposium on the Biology and Management of Sablefish. pp 93-98. NOAA Tech. Rep. 130.
- Umeda, Y., T. Sample, and R. G. Bakkala. 1983. Recruitment processes of sablefish in the EBS. In Proceedings of the International Sablefish Symposium March 1983, Anchorage, Alaska. Alaska Sea Grant Report 83-8.
- Walters, G.E., G.B. Smith, P.A. Raymore, and W.A. Hirschberger. 1985. Studies of the distribution and abundance of juvenile groundfish in the northwestern Gulf of Alaska, 1980-82: Part II, Biological characteristics in the extended region. NOAA Tech. Memo. NMFS F/NWC-77. 95 p.
- Wing, B.L. 1985. Salmon Stomach contents from the Alaska Troll Logbook Program, 1977-84. U.S. Dep. Commer., NOAA Tech. Memo. NMFS F/NWC-91, 41 p.
- Wing, B.L. 1997. Distribution of sablefish, Anoplopoma fimbria, larvae in the eastern Gulf of Alaska: Neuston-net tows versus oblique tows. In: M. Wilkins and M. Saunders (editors), Proc. Int. Sablefish Symp., April 3-4, 1993, p. 13-25.. U.S. Dep. Commer., NOAA Tech. Rep. 130.
- Wing, B.L. and D.J. Kamikawa. 1995. Distribution of neustonic sablefish larvae and associated ichthyoplankton in the eastern Gulf of Alaska, May 1990. U.S. Dept. Commer., NOAA Tech. Memo. NMFS-AFSC-53, 48 p.
- Wing, B.L., C. Derrah, and V. O'Connell. 1997. Ichthyoplankton in the eastern Gulf of Alaska, May 1990. U.S. Dept. Commer., NOAA Tech. Memo. NMFS-AFSC-376, 42 p.
- Witherell, D. 1997. A brief history of bycatch management measures for EBS groundfish fisheries. Marine Fisheries ReviewWolotera, R.J., Jr., T.M. Sample, S.F. Noel, and C.R. Iten. 1993. Geographic and bathymetric distributions for many commercially important fishes and shellfishes off the west coast of North America, based on research survey and commercial catch data, 1912-1984. U.S. Dep. Commer., NOAA Tech. Memo. NMFS-AFSC-6, 184 p.
- Yang, M-S. 1993. Food habits of the commercially important groundfishes in the Gulf of Alaska in 1990. NOAA Tech. Memo. NMFS-AFSC-22. 150 p.
- Yang, M-S. and M.W. Nelson. 2000. Food habits of the commercially important groundfishes in the GOA in 1990, 1993, and 1996. NOAA Technical Memorandum NMFS-AFSC-112.
- Yang, M-S., K. Dodd, R. Hibpshman, and A. Whitehouse. 2006. Food habits of groundfishes in the Gulf of Alaska in 1999 and 2001. NOAA Technical Memorandum NMFS-AFSC-164.
- Yasumiishi, E., Shotwell, S.K., Hanselman, D.H., Orsi, J., and Ferguson, E. 2015. Using Salmon Survey and Commercial Fishery Data to Index Nearshore Rearing Conditions and Recruitment of Alaskan Sablefish. Marine and Coastal Fisheries: Dynamics, Management, and Ecosystem Science 7: 312-324.

D.16 Shark complex

The species representatives for sharks are:

| Lamnidae: | Salmon shark (Lamna ditropis), |
|------------|--|
| Squalidae: | Sleeper shark (Somniosus pacificus), and |
| | Spiny dogfish (Squalus suckleyi). |

D.16.1 Life History and General Distribution

Sharks of the order Squaliformes (which includes the two families Lamnidae and Squalidae) are the higher sharks with five gill slits and two dorsal fins. Spiny dogfish are widely distributed throughout the North Pacific Ocean and are the representative species for the GOA shark complex. In the North Pacific, spiny dogfish may be most abundant in the GOA, with southeast Alaska the center of their abunance; they also occur in the Bering Sea. Spiny dogfish are pelagic species found at the surface and to depths of 700 m but mostly at 200 m or less on the shelf and the neritic zone; they are often found in aggregations. Spiny dogfish are aplacental viviparous. Litter size is proportional to the size of the female and range from 2 to 23 pups, with 10 average. Gestation may be 22 to 24 months. Young are 240 to 300 mm at birth, with growth initially rapid, then slows dramatically. Maximum adult size is about 1.6 m and 10 kg; maximum age is 80+ years. Fifty percent of females are mature at 970 mm and 36 years old; 50 percent of males are mature at 740 mm and 21 years old. Females give birth in shallow coastal waters, usually in September through January. Tagging experiments indicate local indigenous populations in some areas and widely migrating groups in others. They may move inshore in summer and offshore in winter.

Salmon sharks are large (up to 3 m in length), aplacental, viviparous (with small litters of one to four pups and embryos nourished by yolk sac and 5 oophagy), widely migrating sharks, with homeothermic capabilities and highly active predators (salmon and white sharks). Salmon sharks are distributed epipelagically along the shelf (can be found in shallow waters) from California through the Gulf of Alaska (GOA) to the northern Bering Sea and off Japan. In groundfish fishery and survey data, salmon sharks occur across much of the shelf in the Bering Sea, but near the coast to the outer shelf in the GOA, particularly near Kodiak Island. Salmon sharks are not commonly seen in Aleutian Islands.

The Pacific sleeper shark is distributed from California around the Pacific Rim to Japan and in the Bering Sea principally on the outer shelf and upper slope. However, they do often occur in near shore, and shallow waters in the GOA. Tagging data suggests that they spend a significant amount of time moving vertically through the water column. Adult Pacific sleeper shark have been reported as long as 7 m, however, size at maturity is unknown, as well as reproductive mode. Other members of the Squalidae are aplacental viviparous, and it is likely a safe assumption that Pacific sleeper shark are as well. In groundfish fishery and survey data, Pacific sleeper sharks are spread across a large portion of the shelf in the Bering Sea, but from the coast to the outer shelf in the GOA, particularly near Kodiak Island in Shelikof Strait, inside waters of Southeast Alaska and Prince William Sound.

D.16.2 Relevant Trophic Information

Sharks are top level predators in the GOA. The only likely predator would be larger fish, including larger sharks, or mammals preying on young/small sharks. Spiny dogfish are opportunistic generalist feeders, eating a wide variety of foods, including fish (smelts, herring, sand lance, and other small schooling fish), crustaceans (crabs, euphausiids, shrimp), and cephalopods (octopus). Salmon shark are believed to eat primarily fish, including salmon, herring, sculpins, and gadids. Pacific sleeper shark are predators of flatfish, cephalopods, rockfish, crabs, seals, and salmon and may also prey on pinnipeds.

D.16.3 Habitat and Biological Associations

<u>Pelagic early juveniles</u>: Salmon sharks and spiny dogfish are aplacental viviparous; reproductive strategy of Pacific sleeper sharks is not known. Spiny dogfish give birth in shallow coastal waters, while salmon sharks pupping grounds are located in the offshore transitional domain south of the GOA.

<u>Subadults and /or Adults</u>: Spiny dogfish are widely dispersed throughout the water column on shelf in the GOA, and along outer shelf in the eastern Bering Sea; apparently not as commonly found in the Aleutian Islands and not commonly at depths greater than 200 m.

Salmon sharks are found throughout the GOA, as well as the eastern Bering Sea and Aleutian Islands; epipelagic, primarily over shelf/slope waters in GOA, and outer shelf in the eastern Bering Sea. Salmon shark do exhibit seasonal abundances in areas with high density of salmon returns, such as Prince William Sound.

Pacific sleeper sharks are widely dispersed on shelf/upper slope in the GOA, and across the shelf in the eastern Bering Sea; generally demersal, but may utilize the full water column.

| Stage - EFH Level | Duration or Age | Diet/Prey | Season / Time | Location | Water Column | Bottom Type | Oceano- graphic Features | Other |
|-----------------------------|-----------------------|---|----------------------------------|--|-----------------|----------------|--------------------------------|------------|
| Eggs | | | | | | | | |
| Salmon shark | 9 mo gestation | | Late spring pupping | Pelagic transition zone | Р | NA | U | |
| Pacific sleeper shark | U | | U | U | U | U | U | |
| Spiny dogfish | 18-24 mo gestation | | Fall/earl y winter pupping | Near shore bays | P/D | U | U | |
| Larvae | NA | | | | | | | |
| Juveniles and Adults | | | | | | | | |
| Salmon shark | 30+ years | fish (salmon, sculpins, and gadids) | all year | ICS, MCS, OCS, USP in GOA; OCS, USP in BSAI | Ρ | NA | U | 4-24°C |
| Pacific sleeper shark | U | flatfish, cephalopods, rockfish, crabs, seals, salmon, pinnipeds | all year | ICS, MCS, OCS, USP in GOA; OCS, USP in BSAI | D | U | U | |
| Spiny dogfish | 80+ years | fish (smelts, herring, sand lance, and other small schooling fish), crustaceans (crabs, euphausiids, shrimp), and cephalopods (octopus) | all year | ICS, MCS, OCS in GOA; OCS in BSAI give birth ICS in fall/winter? | P/D | U | U | 4– 16°C |

Habitat and Biological Associations: Sharks

D.16.4 Literature

Alverson, Dand M. E. Stansby. 1963. The spiny dogfish (*Squalus acanthias*) in the northeastern Pacific. USFWS Spec Sci Rep-Fisheries. 447:25p.

Beamish, R. J., G. A. McFarlane, K. R. Weir, M. S. Smith, J.Scarsbrook, A. J. Cass and C. C. Wood. 1982. Observations on the biology of Pacific hake, walleye pollock and spiny dogfish in the Strait of Georgia, Juan de Fuca Strait and off the west coast of Vancouver Island and United States, July 13-24, 1976. Can MS Rep Fish Aquat Sci. 1651:150p.

- Beamish, R.J., and G.A. McFarlane. 1985. Annulus development on the second dorsal spine of the spiny dogfish (*Squalus acanthias*) and its validity for age determination. JAquat. Sci. 42:1799-1805.
- Benz, G. W., R. Hocking, A. Kowunna Sr., S. A. Bullard, J.C. George. 2004. A second species of Arctic shark: Pacific sleeper shark *Somniosus pacificus* from Point Hope, Alaska. Polar Biol. 27:250-252.
- Bonham, K. 1954. Food of the dogfish Squalus acanthias. Fish Res Paper. 1:25-36.
- Bright, D.B. 1959. The occurance and food of the sleeper shark, *Sominus pacificus*, in a central Alaskan Bay. Copeia 1959. 76-77.
- Campana, S. E., C. Jones, G. A. McFarlane, and S. Myklevoll. 2006. Bomb dating and age validation using the spines of spiny dogfish (*Squalus acanthias*). Environ Biol Fish. 77:327-336.
- Conrath, C.L., C.A. Tribuzio, and K.J. Goldman. 2014. Notes on the reproductive biology of female salmon sharks in the eastern North Pacific Ocean. Transactions of the American Fisheries Society. 143:363-368.
- Cortes, E. 1999. Standardized diet compositions and trophic levels of sharks. J Mar Sci. 56:707-717.
- Cortes, E. 2007. Chondrichthyan demographic modelling: an essay on its use, abuse and future. *Marine and Freshwater Research* **58**, 4-6.
- Courtney, D. L. and R. FoyPacific sleeper shark *Somniosus pacificus* trophic ecology in the eastern North Pacific Ocean inferred from nitrogen and carbon stable-isotope ratios and diet. Journal of Fish Biology. 80:1508-1545.
- Ebert, D.A., L.J.V. Compagno, and L.J. Natanson. 1987. Biological notes on the Pacific sleeper shark, *Somniosus pacificus* (Chondrichthyes: Squalidae). Calif. Fish and Game 73(2); 117-123.
- Ebert, D.A., T.W. White, K.J. Goldman, L.J.V. Compagno, T.S. Daly-Engel and R.D. WardResurrection and redescriptions of *Squalus suckleyi* (Girard, 1854) from the North Pacfici, with comments on the *Squalus acanthias* subgroup (Squaliformes: Squalidae). Zootaxa. 2612:22-40.
- Gilmore, R.G. 1993. Reproductive biology of lamnoid sharks. Env. Fish. 38:95-114.
- Girard, C.F. 1854. Characteristics of some cartilaginous fishes of the Pacific coast of North America. Proceedings of the Natural Sciences of Philadephia. 7:196-197.
- Goldman, K.J., S.D. Anderson, R.J. Latour and J.A. MusickHomeothermy in adult salmon sharks, *Lamna ditropis*. Env. Biol. Fish. December 2004.
- Goldman, K.J. and J.A. Musick. 2006. Growth and maturity of salmon sharks in the eastern and western North Pacific, with comments on back-calculation methods. Fish. Bull 104:278-292.
- Gotshall, D. W., and T. Jow. 1965. Sleeper sharks (*Somniosus pacificus*) off Trinidad, California, with life history notes. California Fish and Game 51:294 –298.
- Hart, JL. 1973. Pacific fishes of Canada. Fisheries Research Board of Canada (Bull. 180), Ottawa, Canada. 749 pp.
- Hulbert, L., A. M. Aires-Da-Silva, V. F. Gallucci, and J. S. Rice. 2005. Seasonal foraging behavior and migratory patterns of female *lamna ditropis* tagged in Prince William Sound, Alaska. J. Fish Biol. 67:490-509.
- Hulbert, L., M. Sigler, and C. R. Lunsford. 2006. Depth and movement behavior of the Pacific sleeper shark in the north-east Pacific Ocean. J. of Fish Biol. 69:406-425.
- Hulson, P-J.F., C.A. Tribuzio, K. Coutre. In review. The use of satellite tags to inform the stock assessment of a data poor species: Spiny Dogfish in the Gulf of Alaska. Proceedings of the 2015 Lowell Wakefield Symposium.
- Ketchen, K. S. 1972. Size at maturity, fecundity, and embryonic growth of the spiny dogfish (*Squalus acanthias*) in British Columbia waters. J Fish Res Bd Canada. 29:1717-1723.
- McFarlane. G.A., and J.R. King.Migration patterns of spiny dogfish (*Squalus acanthias*) in the North Pacific Ocean. Fishery Bulletin. 101:358-367.
- Nagasawa, K. 1998. Predation by salmon sharks (*Lamna ditropis*) on Pacific salmon (*Oncorhynchus spp.*) in the North Pacific Ocean. Bulletin of the North Pacific Anadromous Fish Commission, No. 1:419-433.
- Orlov, A.M. 1999. Capture of especially large sleeper shark *Somniosus pacificus* (Squalidae) with some notes on its ecology in Northwestern Pacific. Jornal of Ichthyology. 39: 548-553.

- Orlov, A.M., and S.I. Moiseev. Some biological features of Pacific sleeper shark, *Somniosus pacificus* (Bigelow et Schroeder 1944) (Squalidae) in the Northwestern Pacific Ocean. Oceanological Studies. 28: 3-16.
- Sano, O.The investigation of salmon sharks as a predator on salmon in the North Pacific, 1960. Bulletin of the Hokkaido Regional Fisheries Research Laboratory, Fisheries Agency 24:148–162 (in Japanese).
- Saunders, M.W. and G.A. McFarlane. 1993. Age and length at maturity of the female spiny dogfish (*Squalus acanthias*) in the Strait of Georgia, British Columbia, Canada. Environ Biol Fish 38:49-57.
- Schauffler, L. R. Heintz, M. Sigler and L. Hulbert. 2005. Fatty acid composition of sleeper shark (*Somniosus pacificus*) liver and muscle reveals nutritional dependence on planktivores. ICES CM 2005/N:05.
- Sigler M.F., L. Hulbert, C. R. Lunsford, N. Thompson, K. Burek, G. Corry-Crowe, and A. Hirons. 2006. Diet of Pacific sleeper shark, a potential Steller sea lion predator, in the north-east Pacific Ocean. J. Fish Biol. 69:392-405.
- Tanaka, S. 1980. Biological investigation of *Lamna ditropis* in the north-western waters of the North Pacific. *In* Report of investigation on sharks as a new marine resource (1979). Published by: Japan Marine Fishery Resource Research Center, Tokyo [English abstract, translation by Nakaya].
- Taylor, I.G., G.R. Lippert, V.F. Gallucci and G.G. BargmannMovement patterns of spiny dogfish from historical tagging experiments in Washington State. In 'Biology and Management of Dogfish Sharks'. (Eds. V. F. Gallucci, G. A. McFarlane, and G. Bargmann) pp. 67 – 76. (American Fisheries Society: Bethesda, MD)
- Tribuzio C. A., and G. H. Kruse. 2011. Demographic and risk analyses of spiny dogfish (Squalus suckleyi) in the Gulf of Alaska using age- and stage-based population models. Marine and Freshwater Research 62, 1395-1406. <u>https://doi.org/10.1071/MF11062</u>
- Tribuzio, C.A. and G. H. Kruse. 2012. Life history characteristics of a lightly exploited stock of *Squalus suckleyi*. Journal of Fish Biology. 80:1159-1180.
- Tribuzio, C. A., Gallucci, V. F., and Bargmann, G. G. 2009. A survey of demographics and reproductive biology of spiny dogfish (*Squalus acanthias*) in Puget Sound, WA. In ' Biology and Management of Dogfish Sharks'. (Eds. V. F. Gallucci, G. A. McFarlane, and G. Bargmann) pp. 181-194. (American Fisheries Society: Bethesda, MD)
- Tribuzio, C.A., G.H. Kruse and J.T. Fujioka. 2010. Age and growth of spiny dogfish (*Squalus acanthias*) in the Gulf of Alaska: Analysis of alternative growth models. Fishery Bulletin. 102:119-135.
- Tribuzio C. A., M. E. Matta, C. Gburski, C. Blood, W. Bubley, and G. H. Kruse. 2018. Are Pacific spiny dogfish lying about their age? A comparison of ageing structures for Squalus suckleyi. Marine and Freshwater Research 69, 37-47. <u>https://doi.org/10.1071/MF16329</u>
- Tribuzio, C.A., M. E. Matta, K. Echave, C. Rodgveller, G. Dunne, and K. Fuller. 2022. Assessment of the shark stock complex in the Bering Sea/Aleutian Islands and Gulf of Alaska. North Pacific Fishery Management Council, 605 W. 4th Ave., Suite 306, Anchorage, AK 99501. 153 p.
- Weng, K.C., A. Landiera, P.C. Castilho, D.B. Holts, R.J. Schallert, J.M. Morrissette, K.J. Goldman, and B.A. Block. 2005. Warm sharks in polar seas: satellite tracking from the dorsal fins of salmon sharks. Science 310:104-106.
- White W.T., P.R. Last, J.D. Stevens, G.K. Yearsley, Fahmi and Dharmadi. 2006 Economically important sharks and rays of Indonesia Australian Centre for International Agricultural Research, Canberra, Australia.
- Wood, C. C., Ketchen, K. S., and Beamish, R. J. (1979). Population dynamics of spiny dogfish (*Squalus acanthias*) in British Columbia waters. *Journal of the Fisheries Research Board of Canada* 36, 647-656.
- Yang, M., and B.N. Page.Diet of Pacific sleeper shark, *Somniosus pacificus*, in the Gulf of Alaska. Fish. Bull. 97: 406-4-9.
- Yano, K., J.D. Stevens, and L.J.V. Compagno.Distribution, reproduction and feeding of the Greenland shark Somniosus (Somniosus) microcephalus, with notes on two other sleeper sharks, Somniosus (Somniosus) pacificus and Somniosus (Somniosus) antarticus. J. Fish. Biol. 70: 374-390.

D.17 Shortraker rockfish (Sebastes borealis)

D.17.1 Life History and General Distribution

Shortraker rockfish are found along the northwest slope of the eastern Bering Sea, throughout the Aleutian Islands and south to Point Conception, California. Information for the larval and juvenile stages of shortraker rockfish is very limited. Shortraker rougheye are viviparous, as females release larvae rather than eggs. Parturition (the release of larvae) can occur from February through August (McDermott 1994). Identification of larvae can be made with genetic techniques (Gray et al. 2006), although this technique has not been used to produce a broad scale distribution of the larval stage. Species identification based on morphological characteristics is difficult because of overlapping characteristics among species, as few rockfish species in the north Pacific have published descriptions of the complete larval developmental series. However, Kendall (2003) was able to identify archived *Sebastes* ichthyoplankton from the Gulf of Alaska to four distinct morphs. One of the morphs consists solely of shortraker rockfish, although the occurrence of this morph was relatively rare (18 of 3,642 larvae examined). Post-larval and juvenile shortraker rockfish do occur in the Aleutian Islands trawl survey, but these data have not been spatially analyzed with respect to their habitat characteristics. As adults, shortraker rockfish occur primarily at depths from 300 to 500 m.

Though relatively little is known about their biology and life history, shortraker rockfish appear to be *K*-selected with late maturation, slow growth, extreme longevity, and low natural mortality. Age at 50 percent maturity has been estimated at 21.4 years for female shortraker rockfish in the Gulf of Alaska (Hutchinson 2004); maturity information is not available for the Bering Sea and Aleutian Islands (BSAI) management area. Hutchinson (2004) estimated a maximum age of 116 years. Shortraker rockfish are among the largest *Sebastes* species in Alaskan waters; samples as large as 1,090 mm have been obtained in Aleutian Islands trawl surveys.

D.17.2 Relevant Trophic Information

The limited information available suggests that the diet of shortraker rockfish consists largely of squid, shrimp, and myctophids. From data collected in the 1994 and 1997 Aleutian Islands trawl surveys, Yang (2003) also found that the diet of large shortraker rockfish had proportionally more fish (e.g. myctophids) than small shortrakers, whereas smaller shortrakers consumed proportionally more shrimp. It is uncertain the main predators of shortraker rockfish.

D.17.3 Habitat and Biological Associations

<u>Egg/Spawning</u>: The timing of reproductive events is apparently protracted. Parturition (the release of larvae) may occur from February through August (McDermott 1994), although Westrheim (1975) found that April was the peak month for parturition.

Larvae: Limited information is available regarding the habitats and biological associations of shortraker rockfish larvae, in part because of the difficulty of using morphological characteristics to identify shortraker rockfish larvae

<u>Settled Early Juveniles</u>: Very little information is available regarding the habitats and biological associations of younger juvenile shortraker rockfish.

<u>Subadults</u>: In the EBS, the covariates contributing the most to the final SDM EFH map for this life stage were bottom depth, local slope, and geographic position, which was highest along the upper continental slope and EBS shelf break (Laman et al. 2022). In the AI, the covariate contributing the most to the final SDM EFH map for this life stage was bottom depth (Harris et al. 2022). Most shortraker rockfish were predicted deeper than 300 m, with the highest abundance occurring in scattered patches along the 500 m depth contour.

<u>Adults</u>: Adults are demersal and generally occur at depths between 300 m and 500 m. Krieger (1992) used a submersible to find that shortraker rockfish occurred over a wide range of habitats, with the highest density of fish on sand or sand or mud substrates. Additional submersible work in southeast Alaska indicates that rougheye/shortraker rockfish were associated with habitats containing frequent boulders, steep slopes (more than 20°) and sand-mud substrates (Krieger and Ito 1999). Krieger and Wing (2002) found that large rockfish had a strong association with *Primnoa* spp. coral growing on boulders, and it is likely that many of these large rockfish were shortraker rougheye.

In the EBS, the covariates contributing the most to the final SDM EFH map for this life stage were bottom depth, current, slope, and geographic position (Laman et al. 2022). Adult shortraker abundance was predicted to be highest along the upper continental slope and at the EBS shelf break in depths around 400 m with southerly flowing currents, steeper local slope, and bottom temperatures around 4°C. In the AI, the covariates contributing the most to the final SDM EFH map for this life stage were bottom depth, geographic position, bottom currents, and slope (Harris et al. 2022). High abundances were predicted in locations with deeper water, below the 300 m depth contour, with southwesterly currents and a sloped bottom.

| Stage - EFH Level | Duratio n or Age | Diet/Prey | Season/ Time | Location | Water Colum n | Bottom Type | Oceano- graphic Features | Other |
|-----------------------------------|------------------------|-------------------------------|--------------------------|-----------------|---------------------|------------------------------|--------------------------------|-------|
| Eggs | NA | NA | NA | NA | NA | NA | NA | |
| Larvae | U | U | parturition: Feb– Aug | U | probab ly P | NA | U | |
| Settled Early Juvenile s | U | U | U | U, MCS, OCS? | probab ly N | U | U | |
| Subadul ts | Up to ~ 20 years | U | U | U, MCS, OCS? | probab ly D | U | U | |
| Adults | > 20 years | shrimp squid myctophids | year-round? | OCS, USP | D | M, S, R, SM, CB, MS, G | U | |

Habitat and Biological Associations: Shortraker and Rougheye Rockfish

D.17.4 Literature

- Allen, M.J., and G.B. Smith. 1988. Atlas and zoogeography of common fishes in the Bering Sea and Northeastern Pacific. U.S. Dep. Commerce, NOAA Tech. Rept. NMFS 66, 151 p.
- Archibald, C. P., W. Shaw, and B. M. Leaman. 1981. Growth and mortality estimates of rockfishes (Scorpaenidae) from B.C. coastal waters, 1977-79. Can. Tech. Rep. Fish. Aquat. Sci. 1048, 57 p.
- Chilton, D. E., and R. J. Beamish. 1982. Age determination methods for fishes studied by the Groundfish Program at the Pacific Biological Station. Can. Spec. Publ. Fish. Aquat. Sci. 60, 102 p.
- Gray, A.K., A.W. Kendall, B.L. Wing, M.G. Carls, J. Heifetz, Z. Li, and A.J. Gharrett. 2006. Identification and first documentation of larval rockfishes in Southeast Alaskan waters was possible using mitochondrial markers but not pigmentation patterns. Trans. Am. Fish. Soc. 135: 1-11.
- Harris, J., E. A. Laman, J. L. Pirtle, M. C. Siple, C. N. Rooper, T. P. Hurst, and C. L. Conrath. 2022. Advancing model-based essential fish habitat descriptions for North Pacific species in the Aleutian Islands. U.S. Dep. Commer., NOAA Tech. Memo. NMFS-AFSC-458, 406 p. https://doi.org/10.25923/ffnc-cg42
- Heifetz, J., J.N. Ianelli, and D.M. Clausen. 1996. Slope rockfish. In Stock assessment and fishery evaluation report for the 1997 Gulf of Alaska groundfish fishery, p. 230-270. North Pacific Fishery Management Council, 605 W. 4th Avenue, Suite 306, Anchorage, AK 99501.

- Hutchinson, C.E. 2004. Using radioisotopes in the age determination of shortraker (*Sebastes borealis*) and canary (*Sebastes pinniger*) rockfish. Master's Thesis. Univ. Washington, Seattle. 84 p.
- Kendall, A.W. 2003. Analysis of *Sebastes* larvae in the Gulf of Alaska based upon the AFSC ichthyoplankton database, and other sources of information. Unpublished manuscript, Alaska Fisheries Science Center, Seattle, WA.
- Kramer, D.E., and V.M. O'Connell. 1986. Guide to northeast Pacific rockfishes, Genera *Sebastes* and *Sebastolobus*. Marine Advisory Bulletin No. 25: 1-78. Alaska Sea Grant College Program, University of Alaska.
- Krieger, K. 1992. Shortraker rockfish, *Sebastes borealis*, observed from a manned submersible. Mar. Fish. Rev., 54(4): 34-37.
- Krieger, K.J. 1993. Distribution and abundance of rockfish determined from a submersible and by bottom trawling. Fish. Bull. 91:87-96.
- Krieger, K.J., and D.H. Ito. 1999. Distribution and abundance of shortraker rockfish, *Sebastes borealis*, and rougheye rockfish, *S. aleutianus*, determined from a manned submersible. Fish. Bull. 97: 264-272.
- Krieger, K.J., and B.L. Wing. 2002. Megafauna associations with deepwater corals (*Primnoa* spp.) in the GOA. Hydrobiologia 471: 83-90.
- Laman, E. A., J. L. Pirtle, J. Harris, M. C. Siple, C. N. Rooper, T. P. Hurst, and C. L. Conrath. 2022. Advancing model-based essential fish habitat descriptions for North Pacific species in the Bering Sea. U.S. Dep. Commer., NOAA Tech. Memo. NMFS-AFSC-459, 538 p. https://doi.org/10.25923/y5gc-nk42
- McDermott, S.F. 1994. Reproductive biology of rougheye and shortraker rockfish, *Sebastes aleutianus* and *Sebastes borealis*. Masters Thesis. Univ. Washington, Seattle.76 p.
- Sigler, M.F., and H.H. Zenger, Jr. 1994. Relative abundance of Gulf of Alaska sablefish and other groundfish based on the domestic longline survey, 1989. NOAA Tech. Memo. NMFS-AFSC-40.
- Westrheim, S.J. 1975. Reproduction, maturation, and identification of larvae of some *Sebastes* (Scorpaenidae) species in the northeast Pacific Ocean. J. Fish. Res. Board Can. 32:2399-2411.
- Wolotira, R.J., Jr., T.M. Sample, S.F. Noel, and C.R. Iten. 1993. Geographic and bathymetric distributions for many commercially important fishes and shellfishes off the west coast of North America, based on research survey and commercial catch data, 1912-84. U.S. Dep. Commerce, NOAA Tech. Memo. NMFS-AFSC-6, 184 p.
- Yang, M-S. 1993. Food habits of the commercially important groundfishes in the Gulf of Alaska in 1990. U.S. Dep. Commerce, NOAA Tech. Memo. NMFS-AFSC-22, 150 p.
- Yang, M-S. 1996. Diets of the important groundfishes in the Aleutian Islands in summer 1991. U.S. Dep. Commerce, NOAA Tech. Memo. NMFS-AFSC-60, 105 p.
- Yang, M-S. 2003. Food habits of the important groundfishes in the AI in 1994 and 1999. AFSC Proc. Rep 2003-07. 233 p. (Available from NMFS, Alaska Fisheries Science Center, 7600 Sand Point Way NE, Seattle, WA 98115).

D.18 Skate complex (Rajidae)

The skate complex is described below and the species in the complex are:

Alaska skate, Aleutian skate, Bering skate, Big skate, Mud skate, and Whiteblotched skate.

Species Complex Summary

Skates (Rajidae) in the Bering Sea and Aleutian Islands (BSAI) occur in two main taxonomic groups: skates of the genus *Bathyraja* (soft nosed) and those of the genera *Raja* and *Beringraja* (hard nosed).

Bathyraja skates make up the vast majority of the skate biomass in the BSAI. Skates are oviparous: fertilization is internal and eggs are encased in leathery, horned pouches. Eggcases are then deposited at highly localized nursery sites along the upper contintal slope, where the embryos develop for up to 3.5 years. Nursery sites are small, have a high density of eggcases, and appear to be used over many years. Six sites have been designated as Habitat Areas of Particular Concern (HAPC) by the North Pacific Fishery Management Council, although no protections (i.e. fishing gear restrictions) were mandated for the sites. Adults and juveniles are demersal, and feed on bottom invertebrates and fish. The habitat utilized by skates depends on the species. The biomass of BSAI skates estimated from the survey more than doubled between 1982 and 1996 and has been stable since. The approximate upper size limit of juvenile fish is unknown.

Skates are managed in aggregate as members of the BSAI Skate Stock Complex. Alaska skate is the dominant species and is assessed separately, but harvest specifications are made for the complex as a whole (Ormseth 2020). Six skate species are included in this complex EBS (Alaska skate, Aleutian skate, Bering skate, big skate, mud skate, and whiteblotched skate) (Ormseth 2020).

Literature

- Allen, M.J., and G.B. Smith. 1988. Atlas and zoogeography of common fishes in the Bering Sea and Northeastern Pacific. U.S. Dep. Commerce, NOAA Tech. Rept. NMFS 66, 151 p.
- Eschmyer, W.N., and E.S. Herald. 1983. A field guide to Pacific coast fishes, North America. Houghton Mifflin Co., Boston. 336 p.
- Hart, J.L. 1973. Pacific fishes of Canada. Fisheries Res. Bd. Canada Bull. 180. Ottawa. 740 p.
- Hoff, G.R. 2006. Investigations of a skate nursery area in the eastern Bering Sea. Final report to the NPRB, project 415. March 7, 2006.
- Hoff, G.R. 2007. Reproduction of the Alaska skate (*Bathyraja parmifera*) with regard to nursery sites, embryo development and predation. Ph.D. dissertation, University of Washington, Seattle.
- Hoff, G. R. 2008. A nursery site of the Alaska skate (*Bathyraja parmifera*) in the eastern Bering Sea. Fish. Bull., U.S. 106:233-244.
- Ormseth, O.A. 2014. Assessment of the skate stock complex in the Bering Sea and Aleutian Islands. *In* Stock Assessment and Fishery Evaluation Report for the Groundfish Resources of the Bering Sea/Aleutian Islands Regions. North Pacific Fishery Management Council, 605 West 4th Avenue, Suite 306, Anchorage, AK 99501.
- Ormseth, O. A. 2020. Assessment of the skate stock complex in the Bering Sea and Aleutians Islands, 126 p. *In* Stock Assessment and Fishery Evaluation Report for the Groundfish Resources of the Bering Sea/Aleutian Islands Regions. North Pacific Fishery Management Council 1007 West Third, Suite 400 Anchorage, AK 99501.
- Stevenson, D. E., J. W. Orr, G. R. Hoff, and J. D. McEachran. 2008. Emerging patterns of species richness, diversity, population density, and distribution in the skates (Rajidae) of Alaska. Fish. Bull., U.S. 106:24-39.
- Teshima, K., and T.K. Wilderbuer. 1990. Distribution and abundance of skates in the eastern Bering Sea, Aleutian Islands region, and the Gulf of Alaska. Pp. 257-267 *in* H.L. Pratt, Jr., S.H. Gruber, and T. Taniuchi (eds.), Elasmobranchs as living resources: advances in the biology, ecology, systematics and the status of the fisheries. U.S. Dep. Commerce, NOAA Technical Report 90.

D.18.1 Alaska skate (Bathyraja parmifera)

D.18.1.1 Life History and General Distribution

Adult Alaska skates are mostly distributed at a depth of 50 to 200 m on the shelf in eastern Bering Sea (EBS), where it is the dominant skate species, and is less abundant in the Aleutian Islands (AI). In the EBS, Alaska skates appear to make ontogenetic migrations from the nursery sites on the upper slope to the inner EBS shelf, reaching the inner shelf at approximately the age of maturity (9 years). Adults then likely make long-distance seasonal movements for reproduction and feeding.

D.18.1.2 Relevant Trophic Information

Skates feed on bottom invertebrates (crustaceans, molluscs, and polychaetes) and fish. Adult skates have few or no predators, but juvenile skates (particularly those in the 20-30 cm size range) are preyed on by Pacific cod and Pacific halibut.

D.18.1.3 Habitat and Biological Associations

<u>Subadults</u>: In the EBS, the covariates contributing the most to the final SDM EFH map for this life stage were geographic position, bottom temperature, and bottom depth (Laman et al. 2022). The highest abundances were predicted in the central EBS and northward over the inner and middle shelf in warmer, shallow water. In the AI, the covariates contributing the most to the final SDM EFH map for this life stage were geographic position, bottom depth, bottom current, and slope aspect (Harris et al. 2022). In general, high abundance of subadults is predicted by being located in the central part of the AI, in shallow depths, with weak bottom currents and steep terrain oriented towards the northeast.

<u>Adults</u>: In the EBS, the covariates contributing the most to the final SDM EFH map for this life stage were bottom temperature, bottom depth, and geographic position (Laman et al. 2022). Adult abundance was highest at water temperatures around 5° C in shallower depths over the outer shelf. In the AI, a variety of covariates were important to the model, including geographic position, bottom depth, current, current variability, slope, and BPI (Harris et al. 2022). Predicted abundance of adults is highest in the central AI and above the 100 m depth contour. Adult Alaska skates encounter probability is usually highest close to shore and close to zero in most places greater than 300 m depth.

D.18.1.4 Literature

- Harris, J., E. A. Laman, J. L. Pirtle, M. C. Siple, C. N. Rooper, T. P. Hurst, and C. L. Conrath. 2022. Advancing model-based essential fish habitat descriptions for North Pacific species in the Aleutian Islands. U.S. Dep. Commer., NOAA Tech. Memo. NMFS-AFSC-458, 406 p. <u>https://doi.org/10.25923/ffnc-cg42</u>
- Laman, E. A., J. L. Pirtle, J. Harris, M. C. Siple, C. N. Rooper, T. P. Hurst, and C. L. Conrath. 2022. Advancing model-based essential fish habitat descriptions for North Pacific species in the Bering Sea. U.S. Dep. Commer., NOAA Tech. Memo. NMFS-AFSC-459, 538 p. <u>https://doi.org/10.25923/y5gc-nk42</u>
- Ormseth, O. A. 2020. Assessment of the skate stock complex in the Bering Sea and Aleutians Islands, 126 p. *In* Stock Assessment and Fishery Evaluation Report for the Groundfish Resources of the Bering Sea/Aleutian Islands Regions. North Pacific Fishery Management Council 1007 West Third, Suite 400 Anchorage, AK 99501.

D.18.2 Aleutian skate (Bathyraja aleutica)

D.18.2.1 Life History and General Distribution

The Aleutian skate is found mainly in the outer shelf and upper slope of the eastern Bering Sea and the Aleutian Islands at depths of 100 to 350 m. Aleutian skates mature slowly and do not reproduce until attaining a large size (> 1,320 mm), depositing their egg sacs in distinct nursery grounds (Ebert et al. 2007, Haas et al. 2016).

D.18.2.2 Relevant Trophic Information

Skates feed on bottom invertebrates (crustaceans, molluscs, and polychaetes) and fish. Adult skates have few or no predators, but juvenile skates (particularly those in the 20-30 cm size range) are preyed on by Pacific cod and Pacific halibut.

D.18.2.3 Habitat and Biological Associations

<u>Subadults</u>: In the EBS, the covariates contributing the most to the final SDM EFH map for this life stage were geographic position, ROMS bottom current, and bottom depth, which had high abundance all along the upper continental slope with cross shelf currents toward the southwest (Laman et al. 2022). In the AI, the covariates contributing the most to the final SDM EFH map for this life stage were geographic position and bottom depth, with higher abundance predicted in deeper and warmer water (Harris et al. 2022).

<u>Adults</u>: In the EBS, the covariates contributing the most to the final SDM EFH map for this life stage were bottom depth, geographic position, and sediment grain size, which predicted adult Aleutian skate numerical abundance to be highest along the shelf break with current flowing across shelf to the southwest (Laman et al. 2022). In the AI, the covariates contributing the most to the final SDM EFH map for this life stage were bottom depth, current, geographic position, and tidal maximum (Harris et al. 2022). They were abundant in moderate and deeper water, and highest around Attu Island.

D.18.2.4 Literature

- Ebert, D. A., W. D. Smith, D. L. Haas, S. M. Ainsley, and G. M. Cailliet. 2007. Life history and population dynamics of Alaskan skates: providing essential biological information for effective management of bycatch and target species. Final Report to the North Pacific Research Board, Project 510.
- Haas, D. L., D. A. Ebert, and G. M. Cailliet. 2016. Comparative age and growth of the Aleutian skate, *Bathyraja aleutica*, from the eastern Bering Sea and Gulf of Alaska. Env. Biol. Fish. 99:813-828.
- Harris, J., E. A. Laman, J. L. Pirtle, M. C. Siple, C. N. Rooper, T. P. Hurst, and C. L. Conrath. 2022. Advancing model-based essential fish habitat descriptions for North Pacific species in the Aleutian Islands. U.S. Dep. Commer., NOAA Tech. Memo. NMFS-AFSC-458, 406 p. https://doi.org/10.25923/ffnc-cg42
- Laman, E. A., J. L. Pirtle, J. Harris, M. C. Siple, C. N. Rooper, T. P. Hurst, and C. L. Conrath. 2022. Advancing model-based essential fish habitat descriptions for North Pacific species in the Bering Sea. U.S. Dep. Commer., NOAA Tech. Memo. NMFS-AFSC-459, 538 p. https://doi.org/10.25923/y5gc-nk42

D.18.3 Bering skate (Bathyraja interrupta)

D.18.3.1 Life History and General Distribution

The Bering skate (*Bathyraja interrupta*) is distributed from California to the Bering Sea over a wide range of depths (37–1372 m; Mecklenburg et al. 2002) and reaches a maximum length of 800 mm TL (Stevenson et al. 2007). Bering skates are only modeled and mapped for the EBS region.

D.18.3.2 Relevant Trophic Information

Skates feed on bottom invertebrates (crustaceans, molluscs, and polychaetes) and fish. Adult skates have few or no predators, but juvenile skates (particularly those in the 20-30 cm size range) are preyed on by Pacific cod and Pacific halibut.

D.18.3.3 Habitat and Biological Associations

<u>Subadults</u>: The covariates contributing the most to the final SDM EFH map for this life stage were bottom depth, geographic position, and ROMS bottom current (Laman et al. 2022). Highest abundances were predicted along the shelf break in depths around 300 m with a northeast-flowing bottom current.

<u>Adults</u>: The covariates contributing the most to the final SDM EFH map for this life stage were geographic position, bottom depth, bottom current and sediment grain size (Laman et al. 2022). Adult Bering skate abundance was predicted to be highest along the shelf break in depths around 300°m over moderate sediment grain sizes (phi) with relatively little current flow.

D.18.3.4 Literature

- Laman, E. A., J. L. Pirtle, J. Harris, M. C. Siple, C. N. Rooper, T. P. Hurst, and C. L. Conrath. 2022. Advancing model-based essential fish habitat descriptions for North Pacific species in the Bering Sea. U.S. Dep. Commer., NOAA Tech. Memo. NMFS-AFSC-459, 538 p. https://doi.org/10.25923/y5gc-nk42
- Mecklenburg, C.W., T.A. Mecklenburg, and L.K. Thorsteinson. 2002. Fishes of Alaska. Bethesda, MD: American Fisheries Society.
- Stevenson, D. E., J. W. Orr, G. R. Hoff, and J. D. McEachran. 2007. Sharks, Skates and Ratfish of Alaska. Alaska Sea Grant College Program, University of Alaska Fairbanks. ISBN 1-56612-113-2.

D.18.4 Big skate (Beringraja binoculata)

D.18.4.1 Life History and General Distribution

The big skate (*Beringraja binoculata*) ranges from the eastern Bering Sea and Aleutians Islands to Baja California though rarely south of Point Conception (Mecklenburg et al. 2002) and is one of the largest skates (maximum reported TL around 2.4 m). Though they are found between 3 and 800 m across their geographic range, they typically occur in waters shallower than 200 m over the Bering Sea shelf where they are uncommon.

D.18.4.2 Relevant Trophic Information

Skates feed on bottom invertebrates (crustaceans, molluscs, and polychaetes) and fish. Adult skates have few or no predators, but juvenile skates (particularly those in the 20-30 cm size range) are preyed on by Pacific cod and Pacific halibut.

D.18.4.3 Habitat and Biological Associations

<u>Subadults</u>: The covariates contributing the most to the final SDM EFH map for this life stage were geographic position, bottom temperature, and bottom depth (Laman et al. 2022). Subadult big skate were predicted along the Alaska Peninsula in warmer waters with slower, less variable bottom currents.

D.18.4.4 Literature

- Laman, E. A., J. L. Pirtle, J. Harris, M. C. Siple, C. N. Rooper, T. P. Hurst, and C. L. Conrath. 2022. Advancing model-based essential fish habitat descriptions for North Pacific species in the Bering Sea. U.S. Dep. Commer., NOAA Tech. Memo. NMFS-AFSC-459, 538 p. https://doi.org/10.25923/y5gc-nk42
- Mecklenburg, C.W., T.A. Mecklenburg, and L.K. Thorsteinson. 2002. Fishes of Alaska. Bethesda, MD: American Fisheries Society.
- Stevenson, D. E., J. W. Orr, G. R. Hoff, and J. D. McEachran. 2007. Sharks, skates and ratfish of Alaska. Fairbanks, AK: Alaska Sea Grant, University of Alaska.

D.18.5 Mud skate (Bathyraja taranetzi)

D.18.5.1 Life History and General Distribution

The mud skate (*Bathyraja taranetzi*) is the smallest species of skate commonly found in Alaska waters, with a maximum TL of 700 mm (Ebert 2005). This species is widely distributed across the north Pacific and ranges from the western GOA to the Kuril Islands (Stevenson et al. 2007).

D.18.5.2 Relevant Trophic Information

Skates feed on bottom invertebrates (crustaceans, molluscs, and polychaetes) and fish. Adult skates have few or no predators, but juvenile skates (particularly those in the 20-30 cm size range) are preyed on by Pacific cod and Pacific halibut.

D.18.5.3 Habitat and Biological Associations

<u>Subadults</u>: In the EBS, the covariates contributing the most to the final SDM EFH map for this life stage were geographic position, bottom depth, and ROMS bottom current (Laman et al. 2022). Subadult mud skates habitat was predicted around the Pribilof Islands and in submarine canyon heads along the continental slope at around 450 m depths with bottom currents flowing toward the northeast. In the AI, the covariates contributing the most to the final SDM EFH map for this life stage were geographic position and bottom depth (Harris et al. 2022). Cooler temperatures and a less rocky substrate are associated with high abundance of subadults. Predicted abundance was highest in the eastern and central AI, particularly around Seguam Pass, Amchitka Pass, and along the continental slope south of Atka Island.

<u>Adults</u>: In the EBS, the covariates contributing the most to the final SDM EFH map for this life stage were geographic position, bottom depth, and currents (ROMS bottom current and current variability) (Laman et al. 2022). Adult mud skates were predicted near submarine canyon heads along the shelf break, in depths around 300 m, with cross-shelf currents flowing to the west and increasing tidal maxima. In the AI, the covariates contributing the most to the final SDM EFH map for this life stage were bottom depth, geographic position, and slope aspect (Harris et al. 2022). Adult mud skates were predicted to be abundant in deeper waters in the central AI, particularly around Amchitka Pass and along the continental slope south of Adak Island, and were often found on slopes that ascend in a northerly direction, such as those on the south side of the AI.

D.18.5.4 Literature

- Ebert, D. A. 2005. Reproductive biology of skates, *Bathyraja* (Ishiyama), along the eastern Bering Sea continental slope. J. Fish Biol. 66(3):618-649.
- Harris, J., E. A. Laman, J. L. Pirtle, M. C. Siple, C. N. Rooper, T. P. Hurst, and C. L. Conrath. 2022. Advancing model-based essential fish habitat descriptions for North Pacific species in the Aleutian Islands. U.S. Dep. Commer., NOAA Tech. Memo. NMFS-AFSC-458, 406 p. https://doi.org/10.25923/ffnc-cg42
- Laman, E. A., J. L. Pirtle, J. Harris, M. C. Siple, C. N. Rooper, T. P. Hurst, and C. L. Conrath. 2022. Advancing model-based essential fish habitat descriptions for North Pacific species in the Bering Sea. U.S. Dep. Commer., NOAA Tech. Memo. NMFS-AFSC-459, 538 p. https://doi.org/10.25923/y5gc-nk42
- Stevenson, D. E., J. W. Orr, G. R. Hoff, and J. D. McEachran. 2007. Sharks, skates and ratfish of Alaska. Fairbanks, AK: Alaska Sea Grant, University of Alaska.

D.18.6 Whiteblotched skate (Bathyraja maculata)

D.18.6.1 Life History and General Distribution

Whiteblotched skate (*Bathyraja maculata*) is a moderately large skate found from the western GOA to the Kuril Islands (Stevenson 2007). Whiteblotched skate is the dominant species of skate in the AI, representing

over 50% of total skate biomass in the region (Ormseth 2018). Like many species in the genus *Bathyraja*, it is predominantly found along the continental slope, or near the interface between slope and shelf areas.

D.18.6.2 Relevant Trophic Information

Skates feed on bottom invertebrates (crustaceans, molluscs, and polychaetes) and fish. Adult skates have few or no predators, but juvenile skates (particularly those in the 20-30 cm size range) are preyed on by Pacific cod and Pacific halibut.

D.18.6.3 Habitat and Biological Associations

<u>Subadults</u>: In the EBS, the covariates contributing the most to the final SDM EFH map for this life stage were bottom depth and geographic position, with high abundances predicted along the continental slope in depths around 450 m anto the southwest of Nunivak (Laman et al. 2022). In the AI, the covariate contributing the most to the final SDM EFH map for this life stage was geographic position, though current, current variability, bottom temperature, and tidal maximum were also important (Harris et al. 2022). Subadult abundance was predicted around Seguam Pass and at Stalemate Bank.

<u>Adults</u>: In the EBS, the covariates contributing the most to the final SDM EFH map for this life stage were bottom depth and geographic position with high abundances predicted along the upper continental slope and shelf break associated with submarine canyon systems along the shelf break in depths around 450 m (Laman et al. 2022). In the AI, the covariate contributing the most to the final SDM EFH map for this life stage was geographic position, predicting high adult abundances in and around Seguam Pass, Stalemate Bank, and Amchitka Pass (Harris et al. 2022).

D.18.6.4 Literature

- Harris, J., E. A. Laman, J. L. Pirtle, M. C. Siple, C. N. Rooper, T. P. Hurst, and C. L. Conrath. 2022. Advancing model-based essential fish habitat descriptions for North Pacific species in the Aleutian Islands. U.S. Dep. Commer., NOAA Tech. Memo. NMFS-AFSC-458, 406 p. https://doi.org/10.25923/ffnc-cg42
- Laman, E. A., J. L. Pirtle, J. Harris, M. C. Siple, C. N. Rooper, T. P. Hurst, and C. L. Conrath. 2022. Advancing model-based essential fish habitat descriptions for North Pacific species in the Bering Sea. U.S. Dep. Commer., NOAA Tech. Memo. NMFS-AFSC-459, 538 p. https://doi.org/10.25923/y5gc-nk42
- Ormseth, O. A., M. E. Conners, K. Aydin, and C. Conrath. 2018. Assessment of the Octopus Stock Complex in the Bering Sea and Aleutian Islands, 136 p. In Stock Assessment and Fishery Evaluation Report for the Groundfish Resources of the Bering Sea/Aleutian Islands Regions. North Pacific Fishery Management Council 1007 West Third, Suite 400 Anchorage, AK 99501.
- Stevenson, D. E., J. W. Orr, G. R. Hoff, and J. D. McEachran. 2007. Sharks, skates and ratfish of Alaska. Fairbanks, AK: Alaska Sea Grant, University of Alaska.

D.19 Walleye pollock (Gadus chalcogrammus)

The eastern Bering Sea and Aleutian Islands pollock stocks are managed under the Fishery Management Plan for Groundfish of the Bering Sea and Aleutian Islands Management Area (FMP). Pollock occur throughout the area covered by the FMP and straddle into the Canadian and Russian exclusive economic zone (EEZ), international waters of the central Bering Sea, and into the Chukchi Sea.

D.19.1 Life History and General Distribution

Pollock is the most abundant species within the eastern Bering Sea comprising 75 to 80 percent of the catch and 60 percent of the biomass.

Four stocks of pollock are recognized for management purposes: Gulf of Alaska, eastern Bering Sea, Aleutian Islands, and Aleutian Basin. For the contiguous sub-regions (i.e., areas adjacent to their management delineation), there appears to be some relationship among the eastern Bering Sea, Aleutian

Islands, and Aleutian Basin stocks. Some strong year classes appear in all three places suggesting that pollock may expand from one area into the others or that discrete spawning areas benefit (in terms of recruitment) from similar environmental conditions. There appears to be stock separation between the Gulf of Alaska stocks and stocks to the north.

The most abundant stock of pollock is the eastern Bering Sea stock which is primarily distributed over the eastern Bering Sea outer continental shelf between approximately 70 m and 200 m. Information on pollock distribution in the eastern Bering Sea comes from commercial fishing locations, annual bottom trawl surveys and regular (every two or three years) echo-integration mid-water trawl surveys. There are also ancillary surveys for different life stages including those of the BASIS program (typically conducted in late summer and early fall) and some cooperative surveys with the Russian Federation scientists (typically covering the region a few hundred miles within the US zone from the Convention line).

The Aleutian Islands stock extends through the Aleutian Islands from 170° W. to the end of the Aleutian Islands (Attu Island), with the greatest abundance in the eastern Aleutian Islands (170° W. to Seguam Pass). Most of the information on pollock distribution in the Aleutian Islands comes from regular (every two or three years) bottom trawl surveys. These surveys indicate that pollock are primarily located on the Bering Sea side of the Aleutian Islands, and have a spotty distribution throughout the Aleutian Islands chain, particularly during the summer months when the survey is conducted. Thus, the bottom trawl data may be a poor indicator of pollock distribution because a significant portion of the pollock biomass is likely to be unavailable to bottom trawls. Also, many areas of the Aleutian Islands shelf are untrawlable due to the rough bottom.

The Aleutian Basin stock appears to be distributed throughout the Aleutian Basin which encompasses the U.S. EEZ, Russian EEZ, and international waters in the central Bering Sea. This stock appears throughout the Aleutian Basin apparently for feeding, but concentrates near the continental shelf for spawning. The principal spawning location is thought to be near Bogoslof Island in the eastern Aleutian Islands, but data from pollock fisheries in the first quarter of the year indicate that there are other concentrations of deepwater spawning concentrations in the central and western Aleutian Islands. The Aleutian Basin spawning stock appears to be derived from migrants from the eastern Bering Sea shelf stock, and possibly some western Bering Sea pollock. Recruitment to the stock occurs generally around age 5 with younger fish being rare in the Aleutian Basin. Most of the pollock in the Aleutian Basin appear to originate from strong year classes also observed in the Aleutian Islands and eastern Bering Sea shelf region.

The Gulf of Alaska stock extends from southeast Alaska to the Aleutian Islands (170° W.), with the greatest abundance in the western and central regulatory areas (147° W. to 170° W.). Most of the information on pollock distribution in the Gulf of Alaska comes from annual winter echo-integration mid-water trawl surveys and regular (every two or three years) bottom trawl surveys. These surveys indicate that pollock are distributed throughout the shelf regions of the Gulf of Alaska at depths less than 300 m. The bottom trawl data may not provide an accurate view of pollock distribution because a significant portion of the pollock biomass may be pelagic and unavailable to bottom trawls. The principal spawning location is in Shelikof Strait, but other spawning concentrations in the Shumagin Islands, the east side of Kodiak Island, and near Prince William Sound also contribute to the stock.

In the southeastern Bering Sea and Aleutian Islands, peak pollock spawning occurs along the outer continental shelf around mid-March. North of the Pribilof Islands spawning occurs later (April and May) in smaller spawning aggregations. The deep spawning pollock of the Aleutian Basin appear to spawn slightly earlier, late February and early March.

Spawning occurs in the pelagic zone and eggs develop throughout the water column (70 to 80 m in the Bering Sea shelf). Development is dependent on water temperature. In the Bering Sea, eggs take about 17 to 20 days to develop at 4 °C in the Bogoslof area and 25.5 days at 2 °C on the shelf. Larvae are also distributed in the upper water column. In the Bering Sea the larval period lasts approximately 60 days. The larvae eat progressively larger naupliar stages of copepods as they grow and then small euphausiids

as they approach transformation to juveniles (approximately 25 mm standard length). Fisheries-Oceanography Coordinated Investigations survey data indicate larval pollock may utilize the stratified warmer upper waters of the mid-shelf to avoid predation by adult pollock which reside in the colder bottom water.

At age 1 pollock are found throughout the eastern Bering Sea both in the water column and on the bottom depending on temperature. Age 1 pollock from strong year-classes appear to be found in great numbers on the inner shelf, and further north on the shelf than weak year classes which appear to be more concentrated on the outer continental shelf. From age 2 to 3 pollock are primarily pelagic during which time they are most abundant on the outer and mid-shelf northwest of the Pribilof Islands. As pollock reach maturity (age 4) in the Bering Sea, they appear to move from the northwest to the southeast shelf to recruit to the adult spawning population. Strong year-classes of pollock persist in the population in significant numbers until about age 12, and very few pollock survive beyond age 16. The oldest recorded pollock was age 31.

Growth varies by area with the largest pollock occurring on the southeastern shelf. On the northwest shelf the growth rate is slower. The upper size limit for juvenile pollock in the eastern Bering Sea is about 381 mm coinciding with the size of 50 percent maturity (Stahl and Kruse 2008). There is evidence that this varies over time.

D.19.2 Relevant Trophic Information

Pollock juveniles and newly maturing pollock primarily eat copepods and euphausiids. Older pollock become increasingly piscivorous, with pollock (cannibalism) comprising much of the diet in the Bering Sea. Most of the pollock consumed by pollock are age 0 and 1 pollock, and past research suggests that cannibalism can regulate year-class size. In some years, weak year-classes occur within the range of adults, while strong year-classes are those that are transported to areas outside the range of adult abundance.

Being the dominant species in the eastern Bering Sea, pollock is an important food source for other fish, marine mammals, and birds. On the Pribilof Islands hatching success and fledgling survival of marine birds has been tied to the availability of age 0 pollock to nesting birds.

D.19.3 Habitat and Biological Associations

Eggs: Pelagic on outer continental shelf generally over 100 to 200 m depth in Bering Sea.

Larvae: Pelagic outer to mid-shelf region in Bering Sea.

<u>Pelagic Early Juveniles</u>: Age 0 appears to be pelagic, as is age 2 and 3. Age 1 pelagic and demersal with a widespread distribution and no known benthic habitat preference.

<u>Settled Early Juveniles</u>: In the EBS, the covariates contributing the most to the final SDM EFH map for this life stage were geographic position, bottom depth, tidal current maximum, and bottom temperature (Laman et al. 2022). Predicted abundance of settled early juvenile walleye pollock was highest over the middle shelf in the northern half of the EBS in depths shallower than 300 m with maximum tidal current around 0.5 kts (~30 cm/s) and decreasing bottom temperatures. In the AI, the covariates contributing the most to the final SDM EFH map for this life stage were bottom depth, geographic position, terrain aspect, current, and bottom temperature (Harris et al. 2022). Predicted abundance was highest in the eastern AI, near-shore to Unalaska Island, with additional pockets of high abundance around Atka and Attu islands. Higher habitat-related growth potential was predicted to occur in the eastern AI.

<u>Subadults</u>: In the EBS, the covariates contributing the most to the final SDM EFH map for this life stage were geographic position, bottom temperature, and bottom depth (Laman et al. 2022). Ensemble-predicted subadult walleye pollock abundance was highest over the outer shelf in the northwest portion of the EBS in depths less than 200 m and at increasing bottom temperatures. In the AI, the covariate

contributing the most to the final SDM EFH map for this life stage was bottom depth, with almost all subadults predicted above the 300 m depth contour (Harris et al. 2022). Estimated abundances were high in the far west around Attu Island and in the east around Unalaska Island.

<u>Adults</u>: Adults occur both pelagically and demersally on the outer and mid-continental shelf of the Gulf of Alaska, eastern Bering Sea and Aleutian Islands. In the eastern Bering Sea few adult pollock occur in waters shallower than 70 m. Adult pollock also occur pelagically in the Aleutian Basin. Adult pollock range throughout the Bering Sea in both the U.S. and Russian waters; however, the maps provided for this document detail distributions for pollock in the U.S. EEZ and the Aleutian Basin. In the EBS, the covariates contributing the most to the final SDM EFH map for this life stage were geographic position, bottom temperature, bottom depth, and current (Laman et al. 2022). Predicted adult walleye pollock abundance was highest over the middle shelf-outer shelf domain transition in the northern half of the EBS with increasing bottom temperatures and sediment grain sizes at depths around 150 m with current flowing to the southwest. In the AI, the covariates contributing the most to the final SDM EFH map for this life stage were bottom depth, geographic position, and current, with predicted abundances between 200 – 300 m depths with southerly currents (Harris et al. 2022). Adult walleye pollock had high densities near Unimak Pass and in the eastern AI.

| Stage - EFH Level | Duration or Age | Diet/Prey | Season / Time | Location | Water Column | Bottom Type | Oceano- graphic Features | Other |
|---|---------------------|--|--------------------------|------------------|-----------------|----------------|--------------------------------|---------------------------------------|
| Eggs | 14 days at 5 °C | None | Feb– Apr | OCS, USP | Ρ | NA | G? | |
| Larvae | 60 days | copepod naupli and small euphausiids | Mar–Jul | MCS, OCS | Ρ | NA | G? F | pollock larvae with jellyfish |
| Settled Early Juveniles /Subadul ts | 0.4 to 4.5 years | pelagic crustaceans, copepods and euphausiids | Aug. + | OCS, MCS, ICS | P, SD | NA | CL, F | |
| Adults | 4.5–16 years | pelagic crustaceans and fish | spawnin g Feb– Apr | OCS, BSN | P, SD | UNK | FUP | increasingly demersal with age. |

D.19.4 Literature

- A'mar, Z. T., Punt, A. E., and Dorn, M. W. 2009. The evaluation of two management strategies for the Gulf of Alaska walleye pollock fishery under climate change. ICES Journal of Marine Science, 66: 000–000.
- Aydin, K. Y., et al.A comparison of the Eastern Bering and western Bering Sea shelf and slope ecosystems through the use of mass-balance food web models. U.S. Department of Commerce, Seattle, WA. (NOAA Technical Memorandum NMFS-AFSC-130) 78p.
- Bacheler, N.M., L. Ciannelli, K.M. Bailey, and J.T. Duffy-Anderson. 2010. Spatial and temporal patterns of walleye pollock (*Theragra chalcogramma*) spawning in the eastern Bering Sea inferred from egg and larval distributions. Fish. Oceanogr. 19:2. 107-120.
- Bailey, K.M. 2000. Shifting control of recruitment of walleye pollock *Theragra chalcogramma* after a major climatic and ecosystem change. Mar. Ecol. Prog. Ser 198:215-224.
- Bailey, K.M., P.J. Stabeno, and D.A. Powers. 1997. The role of larval retention and transport features in mortality and potential gene flow of walleye pollock. J. Fish. Biol. 51(Suppl. A):135-154.
- Bailey, K.M., S.J. Picquelle, and S.M. Spring. 1996. Mortality of larval walleye pollock (*Theragra chalcogramma*) in the western Gulf of Alaska, 1988-91. Fish. Oceanogr. 5 (Suppl. 1):124-136.

- Bailey, K.M., T.J. Quinn II, P. Bentzen, and W.S. Grant. 1999. Population structure and dynamics of walleye pollock, *Theragra chalcogramma*. Advances in Mar. Biol. 37: 179-255.
- Bakkala, R.G., V.G. Wespestad and L.L. Low. 1987. Historical trends in abundance and current condition of walleye pollock in the eastern Bering Sea. Fish. Res.,5:199-215.
- Barbeaux, S. J., and M. W. Dorn. 2003. Spatial and temporal analysis of eastern Bering Sea echo integration-trawl survey and catch data of walleye pollock, *Theragra chalcogramma*. NOAA Technical Memorandum NMFS-AFSC-136
- Barbeaux, S. J., and D. Fraser. 2009. Aleutian Islands cooperative acoustic survey study for 2006. U.S. Dep. Commer., NOAA Tech. Memo. NMFS-AFSC-198, 91 p.
- Barbeaux, S.J., Horne, J., Ianelli, J. 2014. A novel approach for estimating location and scale specific fishing exploitation rate of eastern Bering Sea walleye pollock (*Theragra chalcogramma*). Fish. Res. 153 p. 69 82.
- Bates, R.D. 1987. Ichthyoplankton of the Gulf of Alaska near Kodiak Island, April-May 1984. NWAFC Proc. Rep. 87-11, 53 pp.
- Bond, N.A., and J.E. Overland 2005. The importance of episodic weather events to the ecosystem of the Bering Sea shelf. Fisheries Oceanography, Vol. 14, Issue 2, pp. 97-111.
- Brodeur, R.D. and M.T. Wilson. 1996. A review of the distribution, ecology and population dynamics of age-0 walleye pollock in the Gulf of Alaska. Fish. Oceanogr. 5 (Suppl. 1):148-166.
- Brown, A.L. and K.M. Bailey. 1992. Otolith analysis of juvenile walleye pollock *Theragra chalcogramma* from the western Gulf of Alaska. Mar. Bio. 112:23-30.
- Canino, M.F., P.T. O'Reilly, L. Hauser, and P. Bentzen. 2005. Genetic differentiation in walleye pollock (*Theragra chalcogramma*) in response to selection at the pantophysin (*Pan* I) locus. Can. J. Fish. Aquat. Sci. 62:2519-2529.
- Coyle, K. O., Eisner, L. B., Mueter, F. J., Pinchuk, A. I., Janout, M. A., Cieciel, K. D., ... Andrews, A. G. (2011). Climate change in the southeastern Bering Sea: Impacts on pollock stocks and implications for the oscillating control hypothesis. *Fisheries Oceanography*, 20(2), 139–156. doi:10.1111/j.1365-2419.2011.00574.x
- De Robertis, A., and K. Williams. 2008. Weight-length relationships in fisheries studies: the standard allometric model should be applied with caution. Trans. Am. Fish. Soc. 137:707-719.
- De Robertis, A., McKelvey, D.R., and Ressler, P.H. 2010. Development and application of empirical multifrequency methods for backscatter classification in the North Pacific. Can. J. Fish. Aquat. Sci. 67: 1459-1474.
- De Robertis, A., Wilson, C. D., Williamson, N. J., Guttormsen, M. A., & Stienessen, S. (2010). Silent ships sometimes do encounter more fish. 1. Vessel comparisons during winter pollock surveys. *ICES Journal of Marine Science*, 67(5), 985–995. doi:10.1093/icesjms/fsp299
- Dorn, M., S. Barbeaux, M. Guttormsen, B. Megrey, A. Hollowed, E. Brown, and K. Spalinger. 2002. Assessment of Walleye Pollock in the Gulf of Alaska. In Stock assessment and fishery evaluation report for the groundfish resources of the Gulf of Alaska, 2002. North Pacific Fishery Management Council, Box 103136, Anchorage, AK 99510. 88p.
- Grant, W.S. and F.M. Utter. 1980. Biochemical variation in walleye pollock *Theragra chalcogramma*: population structure in the southeastern Bering Sea and Gulf of Alaska. Can. J. Fish. Aquat. Sci. 37:1093-1100.
- Grant, W. S., Spies, I., and Canino, M. F. 2010. Shifting-balance stock structure in North Pacific walleye pollock (*Gadus chalcogrammus*). ICES Journal of Marine Science, 67:1686-1696.
- Guttormsen , M. A., C. D. Wilson, and S. Stienessen. 2001. Echo integration-trawl survey results for walleye pollock in the Gulf of Alaska during 2001. In Stock Assessment and Fishery Evaluation Report for Gulf of Alaska. Prepared by the Gulf of Alaska Groundfish Plan Team, North Pacific Fishery Management Council, P.O. Box 103136, Anchorage, AK 99510. North Pacific Fisheries Management Council, Anchorage, AK.
- Heintz, R. a., Siddon, E. C., Farley, E. V., & Napp, J. M. (2013). Correlation between recruitment and fall condition of age-0 pollock (Theragra chalcogramma) from the eastern Bering Sea under varying climate conditions.

Deep Sea Research Part II: Topical Studies in Oceanography, *94*, 150–156. doi:10.1016/j.dsr2.2013.04.006

- Hinckley, S. 1987. The reproductive biology of walleye pollock, *Theragra chalcogramma*, in the Bering Sea, with reference to spawning stock structure. Fish. Bull. 85:481-498.
- Hinckley, S., Napp, J. M., Hermann, a. J., & Parada, C. (2009). Simulation of physically mediated variability in prey resources of a larval fish: a three-dimensional NPZ model. *Fisheries Oceanography*, 18(4), 201–223. doi:10.1111/j.1365-2419.2009.00505.x
- Hollowed, A.B., J.N. Ianelli, P. Livingston. 2000. Including predation mortality in stock assessments: a case study for Gulf of Alaska pollock. ICES J. Mar. Sci. 57:279-293. Hughes, S. E. and G. Hirschhorn. 1979. Biology of walleye pollock, *Theragra chalcogramma*, in Western Gulf of Alaska. Fish. Bull., U.S. 77:263-274. Ianelli, J.N. 2002. Bering Sea walleye pollock stock structure using morphometric methods. Tech. Report Hokkaido National Fisheries Research Inst. No. 5, 53-58.
- Honkalehto, T, and A. McCarthy. 2015. Results of the Acoustic-Trawl Survey of Walleye Pollock (*Gaddus chalcogrammus*) on the U.S. and Russian Bering Sea Shelf in June August 2014. AFSC Processed Rep. 2015-07, 62 p. Alaska Fish. Sci. Cent., NOAA, Natl. Mar. Fish. Serv., 7600 Sand Point Way NE, Seattle WA 98115. Available from: http://www.afsc.noaa.gov/Publications/ProcRpt/ PR2015-07.pdf
- Hulson, P.-J.F., Miller, S.E., Ianelli, J.N., and Quinn, T.J., II. 2011. Including mark–recapture data into a spatial agestructured model: walleye pollock (*Theragra chalcogramma*) in the eastern Bering Sea. Can. J. Fish. Aquat. Sci. 68(9): 1625–1634. doi:10.1139/f2011-060.
- Hulson, P. F., Quinn, T. J., Hanselman, D. H., Ianelli, J. N. (2013). Spatial modeling of Bering Sea walleye pollock with integrated age-structured assessment models in a changing environment. Canadian Journal of Fisheries & Aquatic Sciences, 70(9), 1402-1416. doi:10.1139/cjfas-2013-0020.
- Ianelli, J. N., Hollowed, A. B., Haynie, A. C., Mueter, F. J., & Bond, N. A. (2011). Evaluating management strategies for eastern Bering Sea walleye pollock (Theragra chalcogramma) in a changing environment. *ICES Journal of Marine Science*, 68(6), 1297–1304. doi:10.1093/icesjms/fsr010
- Ianelli, J.N., S. Barbeaux, T. Honkalehto, G. Walters, and N. Williamson. 2002. Bering Sea-Aleutian Islands Walleye Pollock Assessment for 2003. In Stock assessment and fishery evaluation report for the groundfish resources of the Eastern Bering Sea and Aleutian Island Region, 2002. North Pacific Fishery Management Council, Box 103136, Anchorage, AK 99510. 88p.
- Ianelli, J.N., T. Honkalehto, S. Barbeaux, S. Kotwicki, K. Aydin, andWilliamson, 2015. Assessment of the walleye pollock stock in the Eastern Bering Sea, pp. 51-156. *In* Stock assessment and fishery evaluation report for the groundfish resources of the Bering Sea/Aleutian Islands regions for 2015. North Pacific Fishery Management Council, Anchorage, AK. Available from http://www.afsc.noaa.gov/REFM/docs/2015/EBSpollock.pdf
- Kendall, A.W., Jr. and S.J. Picquelle. 1990. Egg and larval distributions of walleye pollock *Theragra chalcogramma* in Shelikof Strait, Gulf of Alaska. U.S. Fish. Bull. 88(1):133-154.
- Kim, S. and A.W. Kendall, Jr. 1989. Distribution and transport of larval walleye pollock (*Theragra chalcogramma*) in Shelikof Strait, Gulf of Alaska, in relation to water movement. Rapp. P.-v. Reun. Cons. int. Explor. Mer 191:127-136.
- Kotenev B.N., and A.I. Glubokov. 2007. Walleye pollock *Theragra chalcogramma* from the Navarin region and adjacent waters of the Bering sea: ecology, biology and stock structure.– M.: VNIRO Publishing, 2007.
- Kotwicki, S., T.W. Buckley, T. Honkalehto, and G. Walters. 2005. Variation in the distribution of walleye pollock (*Theragra chalcogramma*) with temperature and implications for seasonal migration. U.S. Fish. Bull. 103:574-587.
- Kotwicki, S., A. DeRobertis, P vonSzalay, and R. Towler. 2009. The effect of light intensity on the availability of walleye pollock (Theragra chalcogramma) to bottom trawl and acoustic surveys. Can. J. Fish. Aquat. Sci. 66(6): 983–994
- Kotwicki, S. and Lauth R.R. 2013. Detecting temporal trends and environmentally-driven changes in the spatial distribution of groundfishes and crabs on the eastern Bering Sea shelf. Deep-Sea Research Part II: Topical Studies in Oceanography. 94:231-243.
- Kotwicki, S., Ianelli, J. N., & Punt, A. E. 2014. Correcting density-dependent effects in abundance estimates from bottom-trawl surveys. *ICES Journal of Marine Science*, *71*(5), 1107–1116.

- Kotwicki, S. JN Ianelli, and André E. Punt. In press. Correcting density-dependent effects in abundance estimates from bottom trawl surveys. ICES Journal of Marine Science.
- Lang, G.M., Livingston, P.A., Dodd, K.A., 2005. Groundfish food habits and predation on commercially important prey species in the eastern Bering Sea from 1997 through 2001. U.S. Dep. Commer., NOAA Tech. Memo. NMFS-AFSC-158, 230p. http://www.afsc.noaa.gov/Publications/AFSC-TM/NOAA-TM-AFSC-158.pdf
- Lang, G. M., Brodeur, R. D., Napp, J. M., & Schabetsberger, R. (2000). Variation in groundfish predation on juvenile walleye pollock relative to hydrographic structure near the Pribilof Islands, Alaska. *ICES Journal* of Marine Science, 57(2), 265–271. doi:10.1006/jmsc.1999.0600
- Livingston, P.A. 1991. Groundfish food habits and predation on commercially important prey species in the eastern Bering Sea from 1884-1986. U. S. Dept. Commerce, NOAA Tech Memo. NMFS F/NWC-207.
- Meuter, F.J. and B.L. Norcross. 2002. Spatial and temporal patterns in the demersal fish community on the shelf and upper slope regions of the Gulf of Alaska. Fish. Bull. 100:559-581.
- Mueter, F.J., C. Ladd, M.C. Palmer, and B.L. Norcross. 2006. Bottom-up and top-down controls of walleye pollock (*Theragra chalcogramma*) on the Eastern Bering Sea shelf. Progress in Oceanography, Volume 68, 2:152-183.
- Moss, J.H., E.V. Farley, Jr., and A.M. Feldmann, J.N. Ianelli. 2009. Spatial Distribution, Energetic Status, and Food Habits of Eastern Bering Sea Age-0 Walleye Pollock. Transactions of the American Fisheries Society 138:497–505.
- Mulligan, T.J., Chapman, R.W. and B.L. Brown. 1992. Mitochondrial DNA analysis of walleye pollock, *Theragra chalcogramma*, from the eastern Bering Sea and Shelikof Strait, Gulf of Alaska. Can. J. Fish. Aquat. Sci. 49:319-326.
- Olsen, J.B., S.E. Merkouris, and J.E. Seeb. 2002. An examination of spatial and temporal genetic variation in walleye pollock (*Theragra chalcogramma*) using allozyme, mitochondrial DNA, and microsatellite data. Fish. Bull. 100:752-764.
- Rugen, W.C. 1990. Spatial and temporal distribution of larval fish in the western Gulf of Alaska, with emphasis on the period of peak abundance of walleye pollock (*Theragra chalcogramma*) larvae. NWAFC Proc. Rep. 90-01, 162 pp.
- Stram, D. L., and J. N. Ianelli. 2009. Eastern Bering Sea pollock trawl fisheries: variation in salmon bycatch over time and space. *In* C. C. Krueger and C. E. Zimmerman, editors. Pacific salmon: ecology and management of western Alaska's populations. American Fisheries Society, Symposium 70, Bethesda, Maryland.
- Shima, M. 1996. A study of the interaction between walleye pollock and Steller sea lions in the Gulf of Alaska. Ph.D. dissertation, University of Washington, Seattle, WA 98195.
- Siddon, E. C., Heintz, R. a., & Mueter, F. J. (2013). Conceptual model of energy allocation in walleye pollock (Theragra chalcogramma) from age-0 to age-1 in the southeastern Bering Sea. *Deep Sea Research Part II: Topical Studies in Oceanography*, 94, 140–149. doi:10.1016/j.dsr2.2012.12.007
- Smart, T. I., Siddon, E. C., & Duffy-Anderson, J. T. (2013). Vertical distributions of the early life stages of walleye pollock (Theragra chalcogramma) in the Southeastern Bering Sea. *Deep Sea Research Part II: Topical Studies in Oceanography*, 94, 201–210. doi:10.1016/j.dsr2.03.030
- Stabeno, P.J., J.D. Schumacher, K.M. Bailey, R.D. Brodeur, and E.D. Cokelet. 1996. Observed patches of walleye pollock eggs and larvae in Shelikof Strait, Alaska: their characteristics, formation and persistence. Fish. Oceanogr. 5 (Suppl. 1): 81-91.
- Stahl, J. P., and G. H. Kruse. 2008. Spatial and temporal variability in size at maturity of walleye pollock in the eastern Bering Sea. Trans. Amer. Fish. Soc. 137 (5): 1543–57.
- Takahashi, Y, and Yamaguchi, H. 1972. Stock of the Alaska pollock in the eastern Bering Sea. Bull. Jpn. Soc. Sci. Fish. 38:418-419.
- von Szalay PG, Somerton DA, Kotwicki S. 2007. Correlating trawl and acoustic data in the Eastern Bering Sea: A first step toward improving biomass estimates of walleye pollock (*Theragra chalcogramma*) and Pacific cod (*Gadus macrocephalus*)? Fisheries Research 86(1) 77-83.
- Walline, P. D. 2007. Geostatistical simulations of eastern Bering Sea walleye pollock spatial distributions, to estimate sampling precision. ICES J. Mar. Sci. 64:559-569.

- Wespestad V.G. and T.J. Quinn. II. 1997. Importance of cannibalism in the population dynamics of walleye pollock. In: Ecology of Juvenile Walleye Pollock, *Theragra chalcogramma*. NOAA Technical Report, NMFS 126.
- Wespestad, V.G. 1993. The status of Bering Sea pollock and the effect of the "Donut Hole" fishery. Fisheries 18(3)18-25.
- Wolotira, R.J., Jr., T.M. Sample, S.F. Noel, and C.R. Iten. 1993. Geographic and bathymetric distributions for many commercially important fishes and shellfishes off the west coast of North America, based on research survey and commercial catch data, 1912-84. U.S. Dep. Commerce, NOAA Tech. Memo. NMFS-AFSC-6, 184 pp.

D.20 Yellowfin sole (Limanda aspera)

D.20.1 Life History and General Distribution

Yellowfin sole are distributed in North American waters from off British Columbia, Canada, (approximately latitude 49° N.) to the Chukchi Sea (about latitude 70° N.) and south along the Asian coast to about latitude 35° N. off the South Korean coast in the Sea of Japan. Adults exhibit a benthic lifestyle and occupy separate winter spawning and summertime feeding distributions on the eastern Bering Sea shelf. From over-winter grounds near the shelf margins, adults begin a migration onto the inner shelf in April or early May each year for spawning and feeding. A protracted and variable spawning period may range from as early as late May through August occurring primarily in shallow water. Fecundity varies with size and was reported to range from 1.3 to 3.3 million eggs for fish 250 to 450 mm long. Eggs have been found to the limits of inshore ichthyoplankton sampling over a widespread area to at least as far north as Nunivak Island. Larvae have been measured at 2.2 to 5.5 mm in July and 2.5 to 12.3 mm in late August and early September. The age or size at metamorphosis is unknown. Upon settlement in nearshore areas, juveniles preferentially select sediment suitable for feeding on meiofaunal prey and burrowing for protection. Juveniles are separate from the adult population, remaining in shallow areas until they reach approximately 150 mm. The estimated age of 50 percent maturity is 10.5 years (approximately 290 mm) for females based on samples collected in 1992 and 1993 and 10.14 from an updated study using 2012 collections. Natural mortality rate is believed to range from 0.12 to 0.16.

The approximate upper size limit of juvenile fish is 270 mm.

D.20.2 Relevant Trophic Information

Groundfish predators include Pacific cod, skates, and Pacific halibut, mostly on fish ranging from 70 to 250 mm standard length. Adult walleye pollock feed mainly on bivalves, polychaete, amphipods, and echiurids.

D.20.3 Habitat and Biological Associations

Larvae: Planktonic larvae for at least 2 to 3 months until metamorphosis occurs, usually inhabiting shallow areas.

<u>Settled Early Juveniles</u>: The covariates contributing the most to the final SDM EFH map for this life stage were geographic position and bottom depth (Laman et al. 2022). Settled early juvenile yellowfin sole abundance predictions were highest on the inner shelf around Nunivak Island in shallower waters.

<u>Subadults</u>: The covariates contributing the most to the final SDM EFH map for this life stage were bottom depth and geographic position (Laman et al. 2022). Subadult YFS abundance predictions were highest over the EBS inner shelf domain south of Nunivak Island in shallower waters.

<u>Adults</u>: Summertime spawning and feeding on sandy substrates of the eastern Bering Sea shelf. Widespread distribution mainly on the middle and inner portion of the shelf, then a wintertime migration to deeper waters of the shelf margin to avoid extreme cold water temperatures. The covariates contributing the most to the final SDM EFH map for this life stage were bottom depth and geographic position, which predicted the highest abundances of adult YFS in shallower waters along the inner and middle shelf domains south of Nunivak Island and in to Bristol Bay (Laman et al. 2022).

| Stage - EFH Level | Duration or Age | Diet/Prey | Season/Time | Location | Water Column | Bottom Type | Oceano- graphic Features | Other |
|-------------------------------|--------------------|--|---|----------------------------|-----------------|-----------------|--------------------------------|-------|
| Eggs | | NA | summer | BAY, BCH | Р | | | |
| Larvae | 2–3 months? | U phyto/zoo plankton? | summer autumn? | BAY, BCH ICS | Ρ | | | |
| Settled Early Juveniles | to 5.5 yrs | polychaete bivalves amphipods echiurids | all year | BAY, ICS OCS | D | S, SM | | |
| Subadult s | 5.5 to 10 yrs | polychaete bivalves amphipods echiurids | all year | BAY, ICS OCS | D | S, SM, MS | | |
| Adults | 10+ years | polychaete bivalves amphipods echiurids | spawning/ feeding May–August non-spawning Nov–April | BAY BCH ICS, MCS OCS | D | S, SM, MS, M | ice edge | |

Habitat and Biological Associations: Yellowfin sole

D.20.4 Literature

- Auster, P.J., Malatesta, R.J., Langton, R.W., L. Watling, P.C. Valentine, C.S. Donaldson, E.W. Langton, A.N. Shepard, and I.G. Babb. 1996. The impacts of mobile fishing gear on seafloor habitats in the Gulf of Maine (Northwest Atlantic): Implications for conservation of fish populations. Rev. in Fish. Sci. 4(2): 185-202.
- Bakkala, R.G., V.G. Wespestad, and L.L. Low. 1982. The yellowfin sole (*Limanda aspera*) resource of the eastern Bering Sea—Its current and future potential for commercial fisheries. U.S. Dep. Commer., NOAA Tech. Memo. NMFS F/NWC-33, 43 p.
- Fadeev, N.W. 1965. Comparative outline of the biology of fishes in the southeastern part of the Bering Sea and condition of their resources. [In Russ.] Tr. Vses. Nauchno-issled. Inst.Morsk. Rybn. Khoz. Okeanogr. 58 (Izv. Tikhookean. Nauchno-issled Inst. Morsk. Rybn. Khoz. Okeanogr. 53):121-138. (Trans. By Isr. Prog. Sci. Transl., 1968), p 112-129. In P.A. Moiseev (Editor), Soviet Fisheries Investigations in the northeastern Pacific, Pt. IV. Avail. Natl. Tech. Inf. Serv., Springfield, VA as TT 67-51206.
- Kashkina, A.A. 1965. Reproduction of yellowfin sole (*Limanda aspera*) and changes in its spawning stocks in the eastern Bering Sea. Tr. Vses. Nauchno-issled, Inst. Morsk. Rybn. Khoz. Okeanogr. 58 (Izv. Tikhookean. Nauchno-issled. Inst. Rbn. Khoz. Okeanogr. 53):191-199. [In Russ.] Transl. By Isr. Prog. Sci. Transl., 1968, p. 182-190. In P.A. Moiseev (Editor), Soviet fisheries investigations in the northeastern Pacific, Part IV. Avail. Natl. Tech. Inf. Serv., Springfield, VA., as TT67-51206.
- Laman, E. A., J. L. Pirtle, J. Harris, M. C. Siple, C. N. Rooper, T. P. Hurst, and C. L. Conrath. 2022. Advancing model-based essential fish habitat descriptions for North Pacific species in the Bering Sea. U.S. Dep. Commer., NOAA Tech. Memo. NMFS-AFSC-459, 538 p. https://doi.org/10.25923/y5gc-nk42
- Livingston, P.A. and Y. DeReynier. 1996. Groundfish food habits and predation on commercially important prey species in the eastern Bering Sea from 1990 to 1992. AFSC processed Rep. 96-04, 51 p. Alaska Fish. Sci. Cent., Natl. Mar. Fish. Serv., NOAA, 7600 Sand Point Way NE., Seattle, WA 98115.
- Moles, A., and B. L. Norcross. 1995. Sediment preference in juvenile Pacific flatfishes. Netherlands J. Sea Res. 34(1-3):177-182 (1995).

- Musienko, L.N. 1963. Ichthyoplankton of the Bering Sea (data of the Bering Sea expedition of 1958-59). Tr. Vses Nauchno-issled. Inst. Morsk. Rybn. Khoz. Okeanogr. 48 (Izv. Tikhookean. Nauchno-issled. Inst. Rybn. Khoz. Okeanogr. 50)239-269. [In Russ.] Transl. By Isr. Prog. Sci. Transl., 1968, p. 251-286. In P.A. Moiseev (Editor), Soviet fisheries investigations in the northeastern Pacific, Part I. Avail. Natl. Tech. Inf. Serv., Springfield, VA, as TT67-51203.
- Musienko, L.N. 1970. Reproduction and Development of Bering Sea. Tr. Vses Nauchno-issled. Inst. Morsk. Rybn. Khoz. Okeanogr. 70 (Izv. Tikhookean. Nauchno-issled. Inst. Rybn. Khoz. Okeanogr. 72)161-224. [In Russ.] Transl. By Isr. Prog. Sci. Transl., 1972, p. 161-224. In P.A. Moiseev (Editor), Soviet fisheries investigations in the northeastern Pacific, Part V. Avail. Natl. Tech. Inf. Serv., Springfield, VA., as TT71-50127.
- Nichol, D.G. 1994. Maturation and Spawning of female yellowfin sole in the Eastern Bering Sea. Preceding of the International North Pacific Flatfish Symposium, Oct. 26-28, 1994, Anchorage, AK. Alaska Sea Grant Program.
- TenBrink, T., and T. Wilderbuer. 2015. Updated maturity estimates for flatfishes (Pleuronectidae) in the Eastern Bering Sea, with implications for fisheries management. Mar. Coast. Fish. Dynam, Manage, Ecosys. Sci. DOI: 10.1080/19425120.2015.1091411.
- Wakabayashi, K. 1986. Interspecific feeding relationships on the continental shelf of the eastern Bering Sea, with special reference to yellowfin sole. Int. N. Pac. Fish. Comm. Bull. 47:3-30.
- Waldron, K.D. 1981. Ichthyoplankton. In D.W. Hood and J.A. Calder (Editors), The eastern Bering Sea shelf: Oceanography and resources, Vol. 1, p. 471-493. U.S. Dep. Commer., NOAA, Off. Mar. Poll. Asess., U.S. Gov. Print. Off., Wash., D.C.
- Wilderbuer, T.K., G.E. Walters, and R.G. Bakkala. 1992. Yellowfin sole, Pleuronectes asper, of the Eastern Bering Sea: Biological Characteristics, History of Exploitation, and Management. Mar. Fish. Rev. 54(4) p 1-18.
- Wilderbuer, T.K., D.G. Nichol, and J. Ianelli. 2010. Yellowfin sole. *In* Stock Assessment and Fishery Evaluation Report for Groundfish Resources of the Bering Sea/Aleutian Islands Regions. North Pacific Fishery Management Council, 605 W 4th Ave, Suite 306, Anchorage, Alaska 99501. Pp. 565-644.
- Yeung, C, and M. Yang. 2014. Habitat and infauna prey availability for flatfishes in the northern Bering Sea. Polar. Biol (2014) 37:1669-1784.
- Yeung, C, M. Yang, S. Jewett, A. Naidu. 2013. Polychaete assemblage as surrogate for prey availability in assessing southeastern Bering Sea flatfish habitat. J. Sea Res. 76(2013)211-221.

Appendix E Maps of Essential Fish Habitat

E.1 Outline

Maps of essential fish habitat are included in this section for the following species (life stage is indicated in parentheses) and EFH information levels (L) 1-3 for the eastern Bering Sea (EBS) and Aleutian Islands (AI) (see Harris et al. 2022 and Laman et al. 2022 for mapping methods):

| Figures E-1 to E-8 | Alaska plaice (egg, larvae, settled early juvenile, subadult, adult) | |
|----------------------|--|--|
| | EBS | |
| | • settled early juvenile summer L2 E-1, subadult summer L2 E-2, adult summer L2 E-3; | |
| | • egg summer L1 E-4, larvae summer L1 E-5; | |
| | • adult fall L1 E-6, adult winter L1 E-7, adult spring L1 E-8. | |
| Figures E-9 to E-22 | Arrowtooth flounder (larvae, settled early juvenile, subadult, adult) | |
| | EBS | |
| | • settled early juvenile summer L2 E-9, subadult summer L2 E-10, adult summer L2 E-11; | |
| | larvae summer L1 E-12, adult fall L1 E-13, adult winter L1 E-14, adult spring L1 E-15. AI | |
| | • settled early juvenile summer L2 E-16, subadult summer L2 E-17, adult summer L2 E-18; | |
| | • larvae summer L1 E-19, adult fall L1 E-20, adult winter L1 E-21, adult spring L1 E-22. | |
| Figures E-23 to E-33 | Atka mackerel (egg, larvae, subadult, adult) | |
| | EBS | |
| | • adult summer L2 E-23; | |
| | • larvae summer L1 E-24, adult fall L1 E-25, adult winter L1 E-26, adult spring L1 E-27. | |
| | AI | |
| | • subadult summer L2 E-28, adult summer L2 E-29; | |
| | • egg summer L1 E-30, adult fall L1 E-31, adult winter L1 E-32, adult spring L1 E-33. | |
| Figures E-34 to E-52 | Flathead sole/Bering flounder complex (subadult, adult) | |
| | EBS | |
| | • subadult summer L2 E-34, adult summer L2 E-35. | |
| Figures E-36 to E-37 | Bering flounder (subadult, adult) | |
| | EBS | |
| | • subadult summer L2 E-36, adult summer L2 E-37. | |

| Figures E-38 to E-52 | Flathead sole (egg, larvae, settled early juvenile, subadult, adult) | | |
|----------------------|---|--|--|
| 0 | EBS | | |
| | settled early juvenile summer L2 E-38, subadult summer L2 E-39, adult summer L2 E-40; egg summer L1 E-41, larvae summer L1 E-42, adult fall L1 E-43, adult | | |
| | winter L1 E-44, adult spring L1 E-45. | | |
| | AI settled early juvenile summer L2 E-46, subadult summer L2 E-47, adult summer L2 E-48; egg summer L1 E-49, adult fall L1 E-50, adult winter L1 E-51, adult anxing L1 E-52 | | |
| | spring L1 E-52. | | |
| Figures E-53 to E-62 | Greenland turbot (larvae, subadult, adult) | | |
| | EBS | | |
| | subadult summer L2 E-53, adult summer L2 E-54; larvae summer L1 E-55, adult fall L1 E-56, adult winter L1 E-57, adult | | |
| | spring L1 E-58. | | |
| | AI | | |
| | • adult summer L2 E-59; • adult foll L1 E 60, adult winter L1 E 61, adult apring L1 E 62 | | |
| | • adult fall L1 E-60, adult winter L1 E-61, adult spring L1 E-62. | | |
| Figures E-63 to E-72 | Kamchatka flounder (subadult, adult) | | |
| | EBS | | |
| | subadult summer L2 E-63, adult summer L2 E-64; adult fall L1 E-65, adult winter L1 E-66, adult spring L1 E-67. | | |
| | AI | | |
| | • subadult summer L2 E-68, adult summer L2 E-69; | | |
| | • adult fall L1 E-70, adult winter L1 E-71, adult spring L1 E-72. | | |
| Figures E-73 to E-86 | Northern rock sole (larvae, settled early juvenile, subadult, adult) | | |
| | EBS | | |
| | settled early juvenile summer L2 E-73, subadult summer L2 E-74, adult summer L2 E-75; | | |
| | larvae summer L1 E-76, adult fall L1 E-77, adult winter L1 E-78, adult spring L1 E-79. | | |
| | AI settled early juvenile summer L2 E-80, subadult summer L2 E-81, adult summer L2 E-82; | | |
| | larvae summer L1 E-83, adult fall L1 E-84, adult winter L1 E-85, adult spring L1 E-86. | | |
| Figures E-87 to E-94 | Northern rockfish (adult) | | |
| | EBS | | |
| | • adult summer L2 E-87; | | |
| | • adult fall L1 E-88, adult winter L1 E-89, adult spring L1 E-90. | | |
| | AI • adult summer L2 E-91; | | |
| | adult fall L1 E-92, adult winter L1 E-93, adult spring L1 E-94. | | |

| Figures E-95 to E-102 | Octopus (adult) | | |
|------------------------|---|--|--|
| | EBS adult summer L2 E-95; adult fall L1 E-96, adult winter L1 E-97, adult spring L1 E-98. AI adult summer L1 E-99, adult fall L1 E-100, adult winter L1 E-101, adult spring L1 E-102. | | |
| Figures E-103 to E-132 | Other flatfish complex (subadult, adult) | | |
| | EBS • subadult/adult summer L2 E-103. AI • subadult summer L2 E-104, adult summer L2 E-105. | | |
| Figures E-106 | Butter sole (subadult/adult) | | |
| | EBS | | |
| | • subadult/adult summer L2 E-106. | | |
| Figures E-107 | Deepsea sole (subadult/adult) | | |
| | EBS | | |
| | • subadult/adult summer L2 E-107. | | |
| Figures E-108 to E-114 | Dover sole (subadult, adult) | | |
| | EBS subadult summer L2 E-108, adult summer L2 E-109; adult winter L1 E-110, adult spring L1 E-111. AI subadult summer L2 E-112, adult summer L2 E-113; adult spring L1 E-114. | | |
| Figures E-115 | Longhead dab (subadult/adult) | | |
| | EBS • subadult/adult summer L2 E-115 | | |
| Figures E-116 to E-128 | Rex sole (egg, settled early juvenile, subadult, adult) | | |
| | EBS settled early juvenile L2 E-116, subadult summer L2 E-117, adult summer L2 E-118; egg summer L1 E-119, adult fall L1 E-120, adult winter L1 E-121, adult spring L1 E-122. AI subadult summer L2 E-123, adult summer L2 E-124; egg summer L1 E-125, adult fall L1 E-126, adult winter L1 E-127, | | |
| | adult spring L1 E-128. | | |
| Figure E-129 to E-130 | Sakhalin sole (subadult, adult) | | |
| | EBS | | |
| | • subadult summer L2 E-129, adult summer L2 E-130. | | |

| Figure E-131 to E-132 | Starry flounder (subadult, adult) | | | |
|------------------------|--|--|--|--|
| 1.9010 2 101 10 2 102 | EBS | | | |
| | • subadult summer L2 E-131, adult summer L2 E-132. | | | |
| Figures E-133 to E-153 | Other rockfish complex (subadult/adult) | | | |
| Figures E-155 to E-155 | | | | |
| | AI | | | |
| | • subadult/adult summer L2 E-133. | | | |
| Figures E-134 to E-142 | Dusky rockfish (subadult, adult) | | | |
| | EBS | | | |
| | • adult summer L1 E-134, adult fall L1 E-135, adult winter L1 E-136, adult spring L1 E-137. | | | |
| | AI | | | |
| | subadult summer L2 E-138, adult summer L2 E-139. adult fall L1 E-140, adult winter L1 E-141, adult spring L1 E-142. | | | |
| Figure E-143 | Harlequin rockfish (adult) | | | |
| | AI | | | |
| | • adult summer L2 E-143. | | | |
| Figures E-144 to E-153 | Shortspine thornyhead (subadult, adult) | | | |
| | EBS | | | |
| | • subadult summer L2 E-144, adult summer L2 E-145. | | | |
| | • adult fall L1 E-146, adult winter L1 E-147, adult spring L1 E-148. | | | |
| | AI | | | |
| | • subadult summer L2 E-149, adult summer L2 E-150. | | | |
| | • adult fall L1 E-151, adult winter L1 E-152, adult spring L1 E-153. | | | |
| Figures E-154 to E-168 | Pacific cod (larvae, settled early juvenile, subadult, adult) | | | |
| | EBS | | | |
| | • settled early juvenile summer L2 E-154, subadult summer L2 E-155, | | | |
| | adult summer L2 E-156. larvae summer L1 E-157, adult fall L1 E-158, adult winter L1 E-159, | | | |
| | adult spring L1 E-160. | | | |
| | • settled early juvenile summer L3 growth E-161, settled early juvenile L3 condition E-162. | | | |
| | AI | | | |
| | • subadult summer L2 E-163, adult summer L2 E-164. | | | |
| | • larvae summer L1 E-165, adult fall L1 E-166, adult winter L1 E-167, adult spring L1 E-168. | | | |
| Figures E-169 to E-182 | Pacific ocean perch (larvae, settled early juvenile, subadult, adult) | | | |
| | EBS | | | |
| | • settled early juvenile summer L2 E-169, subadult summer L2 E-170, adult summer L2 E-171. | | | |

| | • larvae summer L1 E-172, adult fall L1 E-173, adult winter L1 E-174, |
|------------------------|---|
| | adult spring L1 E-175. |
| | AI settled early juvenile summer L2 E-176, subadult summer L2 E-177, adult summer L2 E-178. larvae summer L1 E-179, adult fall L1 E-180, adult winter L1 E-181, |
| | adult spring L1 E-182. |
| Figures E-183 to E-186 | Rougheye/Blackspotted rockfish (subadult, adult) |
| | EBS |
| | • subadult summer L2 E-183, adult summer L2 E-184. |
| | AI |
| | • subadult summer L2 E-185, adult summer L2 E-186. |
| Figures E-187 to E-192 | Rougheye rockfish (adult) |
| | EBS |
| | • adult fall L1 E-187, adult winter L1 E-188, adult spring L1 E-189. |
| | AI |
| | • adult fall L1 E-190, adult winter L1 E-191, adult spring L1 E-192. |
| Figures E-193 to E-203 | Sablefish (settled early juvenile, subadult, adult) |
| | EBS |
| | settled early juvenile summer L2 E-193, subadult summer L2 E-194, adult summer L2 E-195. |
| | • adult fall L1 E-196, adult winter L1 E-197, adult spring L1 E-198. |
| | AI |
| | • subadult summer L2 E-199, adult summer L2 E-200. |
| | • adult fall L1 E-201, adult winter L1 E-202, adult spring L1 E-203. |
| Figures E-204 to E-213 | Shortraker rockfish (subadult, adult) |
| | EBS |
| | subadult summer L2 E-204, adult summer L2 E-205. adult fall L1 E-206, adult winter L1 E-207, adult spring L1 E-208. |
| | |
| | AI |
| | subadult summer L2 E-209, adult summer L2 E-210. adult fall L1 E-211, adult winter L1 E-212, adult spring L1 E-213. |
| Figures E-214 to E-217 | Skate complex (subadult, adult) |
| | EBS |
| | subadult summer L2 E-214, adult summer L2 E-215. |
| | AI |
| | • subadult summer L2 E-216, adult summer L2 E-217. |

| Figures E-218 to E-227 | Alaska skate (subadult, adult) |
|------------------------|--|
| | EBS |
| | • subadult summer L2 E-218, adult summer L2 E-219. |
| | • adult fall L1 E-220, adult winter L1 E-221, adult spring L1 E-222. |
| | AI |
| | • subadult summer L2 E-223, adult summer L2 E-224. |
| E. E. 200 (E. 227 | • adult fall L1 E-225, adult winter L1 E-226, adult spring L1 E-227. |
| Figures E-228 to E-237 | Aleutian skate (subadult, adult) |
| | EBS |
| | subadult summer L2 E-228, adult summer L2 E-229. adult fall L1 E-230, adult winter L1 E-231, adult spring L1 E-232. |
| | AI |
| | • subadult summer L2 E-233, adult summer L2 E-234. |
| | • adult fall L1 E-235, adult winter L1 E-236, adult spring L1 E-237. |
| Figures E-238 to E-239 | Bering skate (subadult, adult) |
| | EBS |
| | • subadult summer L2 E-238, adult summer L2 E-239. |
| Figures E-240 to E-249 | Mud skate (subadult, adult) |
| | EBS |
| | subadult summer L2 E-240, adult summer L2 E-241. adult fall L1 E-242, adult winter L1 E-243, adult spring L1 E-244. |
| | AI |
| | • subadult summer L2 E-245, adult summer L2 E-246. |
| | • adult fall L1 E-247, adult winter L1 E-248, adult spring L1 E-249. |
| Figures E-250 to E-253 | Whiteblotched skate (subadult, adult) |
| | EBS |
| | • subadult summer L2 E-250, adult summer L2 E-251. |
| | AI |
| | • subadult summer L2 E-252, adult summer L2 E-253. |
| Figures E-254 to E-271 | Walleye pollock (eggs, larvae, settled early juvenile, subadult, adult) |
| | EBS |
| | • settled early juvenile summer L2 E-254, subadult summer L2 E-255, adult summer L2 E-256. |
| | • eggs summer L1 E-257, larvae summer L1 E-258, adult fall L1 E-259, adult winter L1 E-260, adult spring L1 E-261. |
| | AI |
| | • settled early juvenile summer L2 E-262, subadult summer L2 E-263, adult summer L2 E-264. |

| | eggs summer L1 E-265, larvae summer L1 E-266, adult fall L1 E-267, adult winter L1 E-268, adult spring L1 E-269. settled early juvenile summer L3 growth E-270, settled early juvenile summer L3 condition E-271. |
|------------------------|--|
| Figures E-272 to E-279 | Yellowfin sole (eggs, larvae, settled early juvenile, subadult, adult) EBS |
| | settled early juvenile summer L2 E-272, subadult summer L2 E-273, adult summer L2 E-274. eggs summer L1 E-275, larvae summer L1 E-276, adult fall L1 E-277, adult winter L1 E-278, adult fall spring L1 E-279. |

E.2 Essential Fish Habitat (EFH) Maps

The mapping requirements for EFH component 1 descriptions and identification are that some or all portions of the geographic range of the species are mapped (50 CFR 600.815(a)(1)). The EFH regulations provide an approach to organize the information necessary to describe and identify EFH, which should be designated at the highest level possible—

Level 1: Distribution data are available for some or all portions of the geographic range of the species.

Level 2: Habitat-related densities or relative abundance of the species are available.

Level 3: Growth, reproduction, or survival rates within habitats are available.

Level 4: Production rates by habitat are available. [Not available at this time.]

New maps of species' habitat-related abundance predicted from species distribution model (SDM) ensembles was used to map EFH Level 2 information for the 2023 EFH 5-year Review for settled early juveniles, subadults, and adults in the summer from their distribution and abundance in 1991-2019 in the Aleutian Islands (AI) (Harris et al. 2022) and in 1982-2019 in the eastern Bering Sea (EBS) (Laman et al. 2022). The new EFH Level 2 maps have replaced the summer SDM EFH maps for species' life stages from the 2017 EFH 5-year Review. EFH maps for other seasons (fall, winter, spring) from the 2017 5-year Review will remain.

The definition of EFH area in Alaska is the area containing 95% of the occupied habitat (NMFS 2005). Occupied habitat was defined as all locations where a species' life stage had an encounter probability greater than 5%, where encounter rates were derived from the SDM predictions and used to remove locations that had low encounter probabilities from inclusion in the EFH area (Harris et al. 2022, Laman et al. 2022). The new 2023 EFH maps are presented using percentile areas containing 95%, 75%, 50%, and 25% of the occupied habitat. Each of the EFH subareas describes a more focused partition of the total EFH area. The area containing 75% of the occupied habitat based on SDM predictions is referred to as the "principal EFH area." For the fishing effects analysis (EFH component 2), the area containing 50% of the occupied habitat is termed the "core EFH area". The areas containing the top 25% of the occupied area are referred to as "EFH

hot spots". Mapping habitat percentiles for EFH subareas like these helps demonstrate the heterogeneity of fish distributions over available habitat within the larger area identified as EFH.

While EFH must be designated for each managed species, EFH may be designated for assemblages of species with justification or scientific rationale provided (50 CFR 600.815(a)(1)(iv)(E)). EFH maps from the 2023 5-year Review are presented for the first time for multi-species stock complexes using aggregated single species SDMs to serve as proxies for individual species in the stock complex where an SDM EFH map was not possible due to data limitations. In the following sections the EFH maps for the stock complex are presented first, followed by individual species in the stock complex where an EFH map was possible.

EFH Level 3 maps of habitat-related vital rates for settled early juveniles were mapped for the first time in the 2023 Review by combining spatial projections of temperature dependent growth and lipid accumulation (condition) rates with SDMs (Harris et al. 2022, Laman et al. 2022).

E.3 Figures

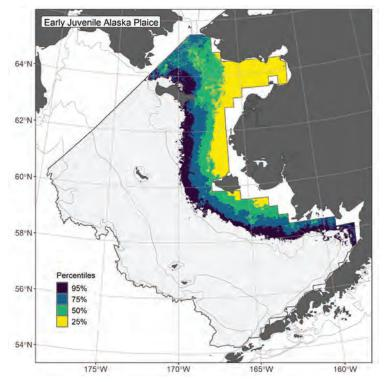


Figure E-1 EFH area of EBS settled early juvenile Alaska plaice, summer

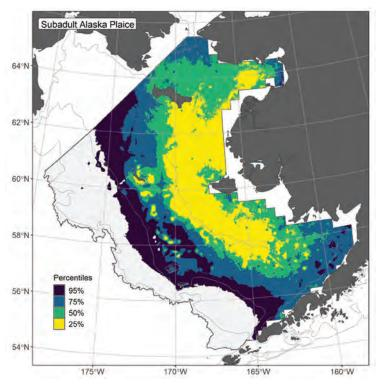


Figure E-2 EFH area of EBS subadult Alaska plaice, summer

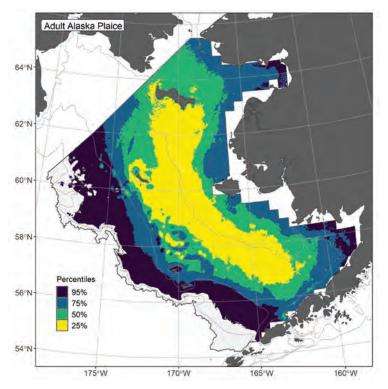


Figure E-3 EFH area of EBS adult Alaska plaice, summer

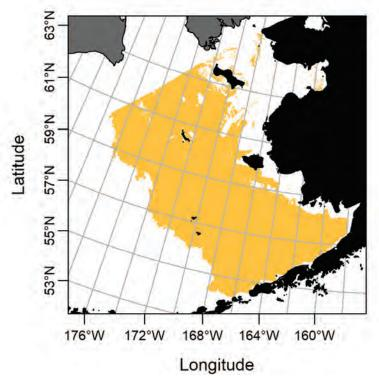


Figure E-4 EFH area of EBS Alaska plaice eggs, summer

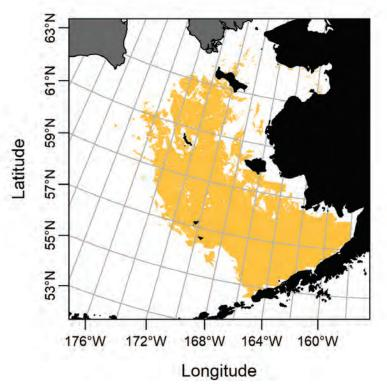


Figure E-5 EFH area of EBS Alaska plaice larvae, summer

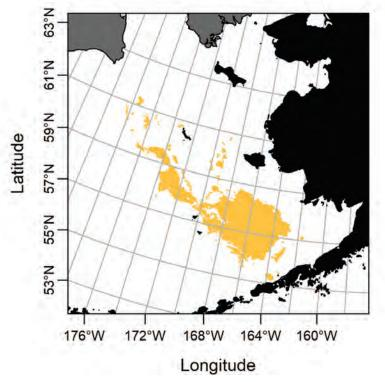


Figure E-6 EFH area of EBS adult Alaska plaice, fall

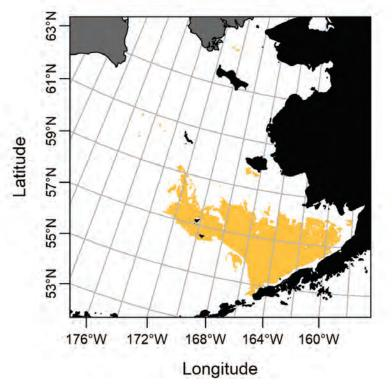


Figure E-7 EFH area of EBS adult Alaska plaice, winter

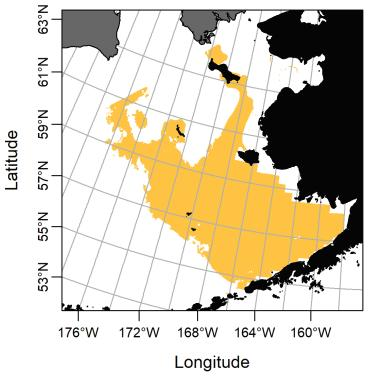


Figure E-8 EFH area of EBS adult Alaska plaice, spring

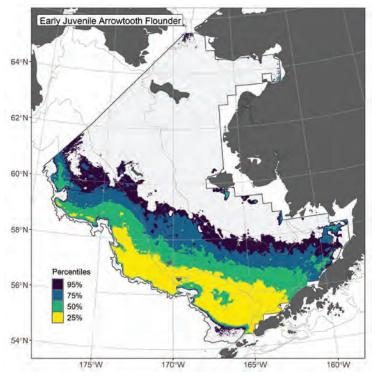


Figure E-9 EFH area of EBS settled early juvenile arrowtooth flounder, summer

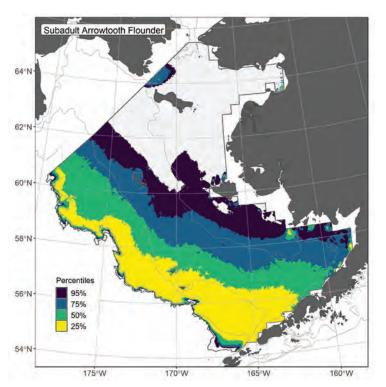


Figure E-10 EFH area of EBS subadult arrowtooth flounder, summer

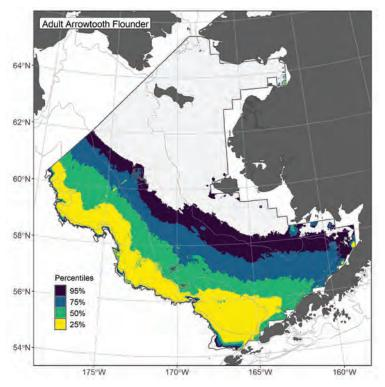


Figure E-11 EFH area of EBS adult arrowtooth flounder, summer

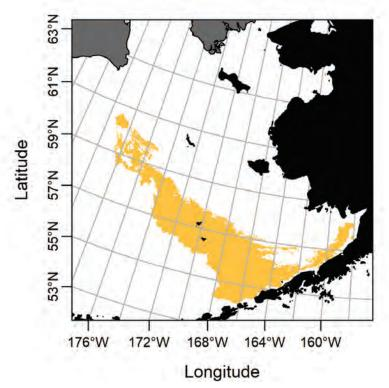


Figure E-12 EFH area of EBS arrowtooth flounder larvae, summer

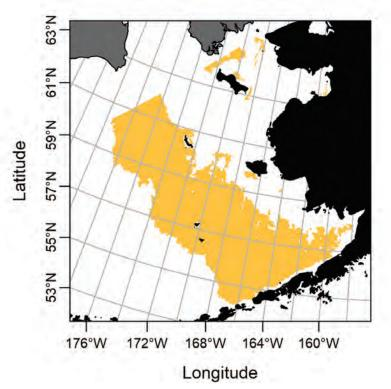


Figure E-13 EFH area of EBS adult arrowtooth flounder, fall

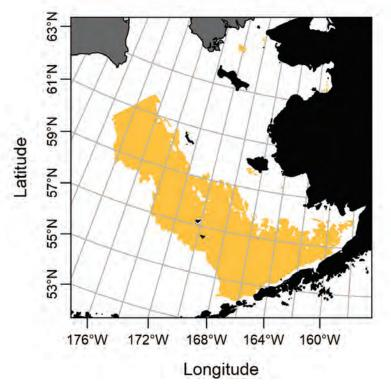


Figure E-14 EFH area of EBS adult arrowtooth flounder, winter

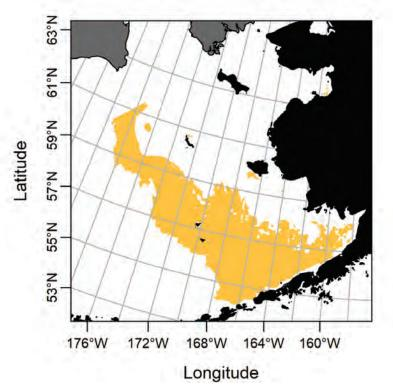


Figure E-15 EFH area of EBS adult arrowtooth flounder, spring

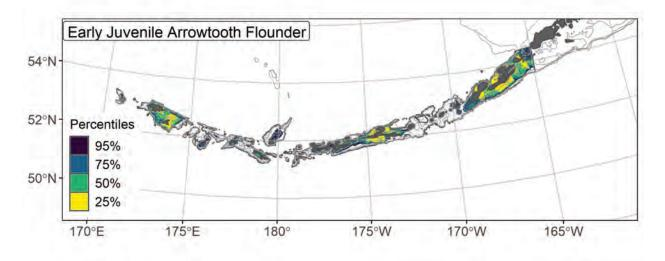


Figure E-16 EFH area of AI settled early juvenile arrowtooth flounder, summer

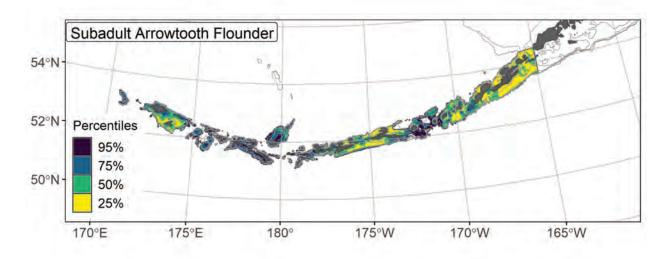


Figure E-17 EFH area of AI subadult arrowtooth flounder, summer

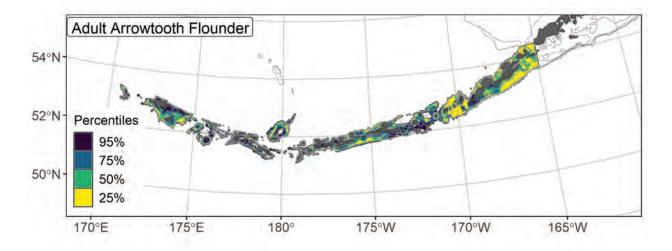


Figure E-18 EFH area of AI adult arrowtooth flounder, summer

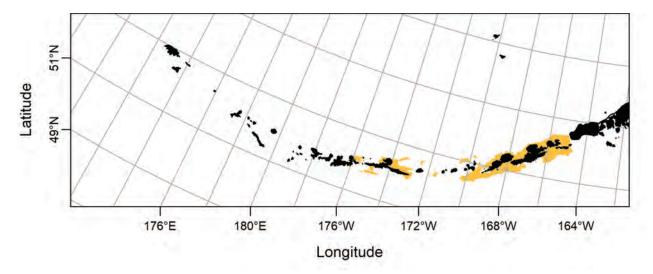


Figure E-19 EFH area of Al arrowtooth flounder larvae, summer

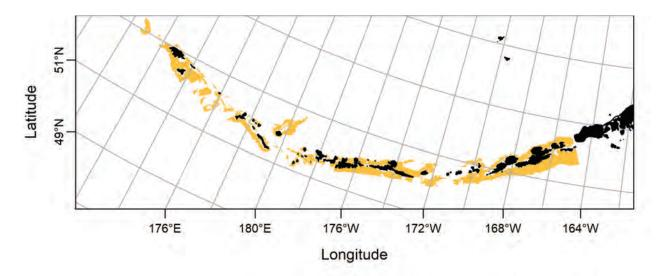


Figure E-20 EFH area of AI adult arrowtooth flounder, fall

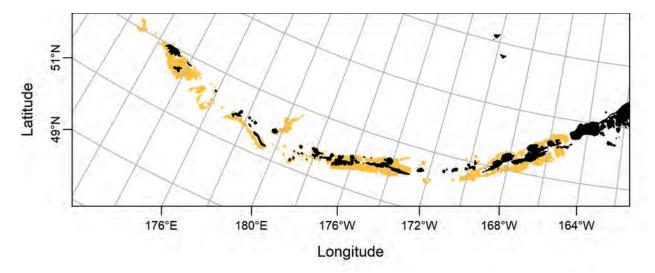


Figure E-21 EFH area of AI adult arrowtooth flounder, winter

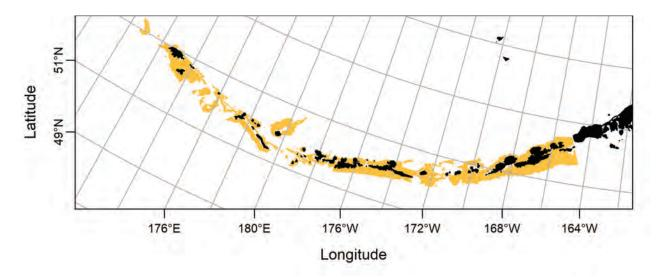


Figure E-22 EFH area of AI adult arrowtooth flounder, spring

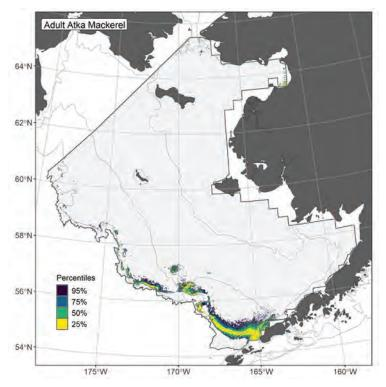


Figure E-23 EFH area of EBS adult Atka mackerel, summer

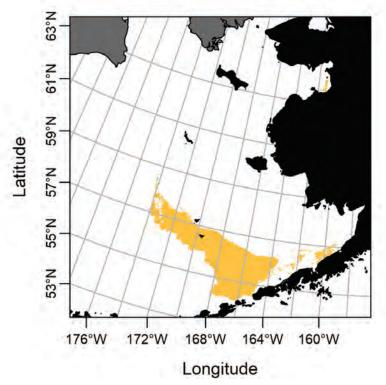


Figure E-24 EFH area of EBS Atka mackerel larvae, summer

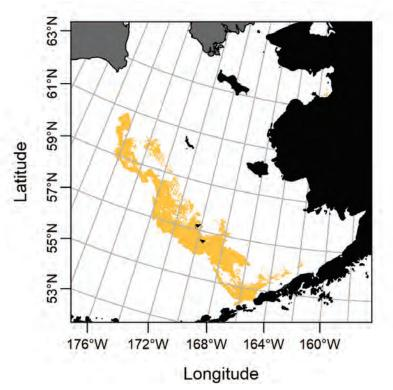


Figure E-25 EFH area of EBS adult Atka mackerel, fall

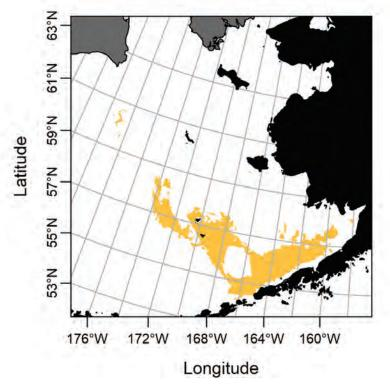


Figure E-26 EFH area of EBS adult Atka mackerel, winter

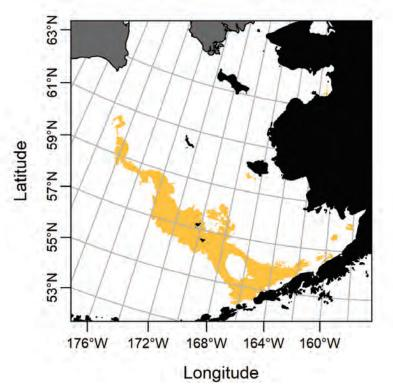


Figure E-27 EFH area of EBS adult Atka mackerel, spring

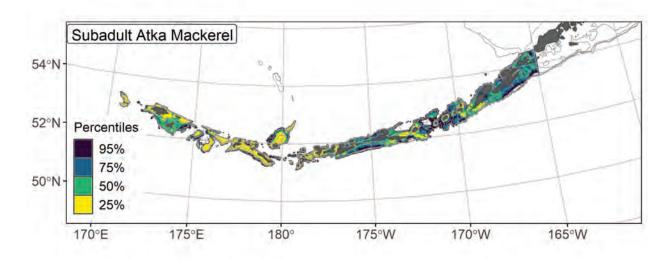


Figure E-28 EFH area of AI subadult Atka mackerel, summer

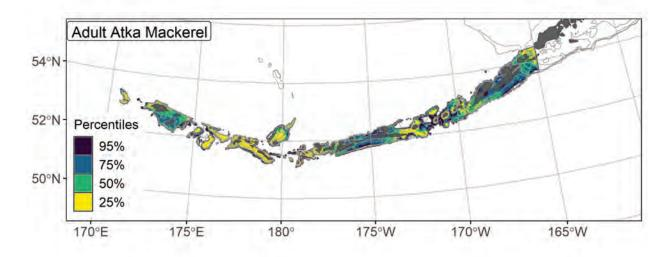


Figure E-29 EFH area of AI adult Atka mackerel, summer

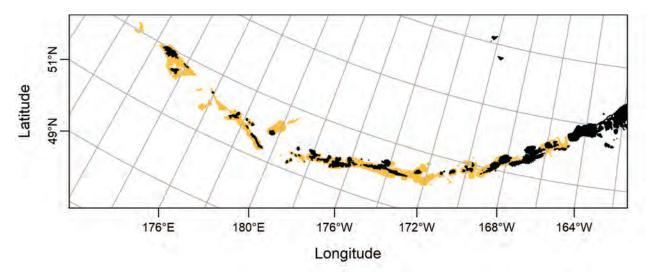


Figure E-30 EFH area of AI Atka mackerel eggs, summer

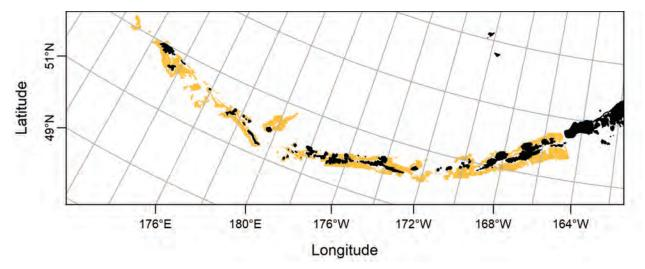


Figure E-31 EFH area of AI adult Atka mackerel, fall

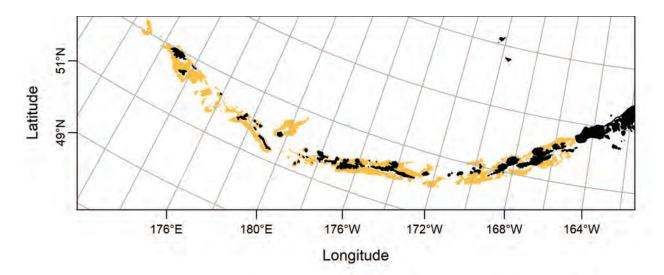


Figure E-32 EFH area of AI adult Atka mackerel, winter

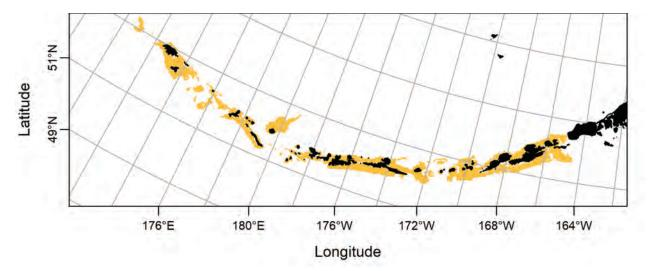


Figure E-33 EFH area of AI adult Atka mackerel, spring

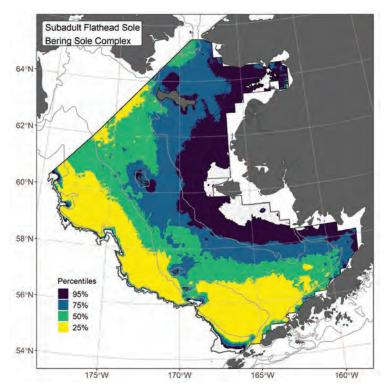


Figure E-34 EFH area of EBS subadult flathead sole/Bering flounder complex, summer

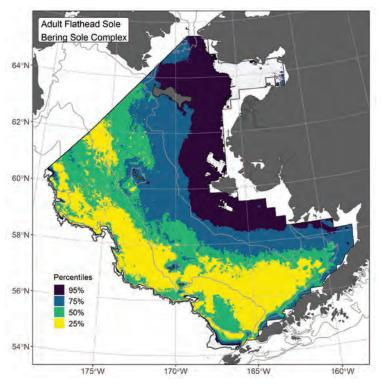


Figure E-35 EFH area of EBS adult flathead sole/Bering flounder complex, summer

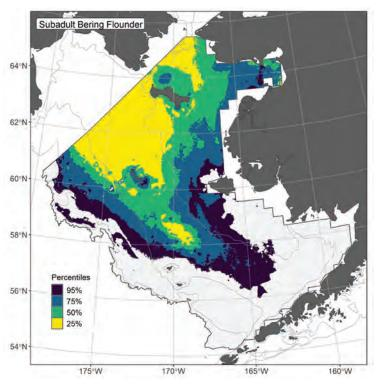


Figure E-36 EFH area of EBS subadult Bering flounder, summer

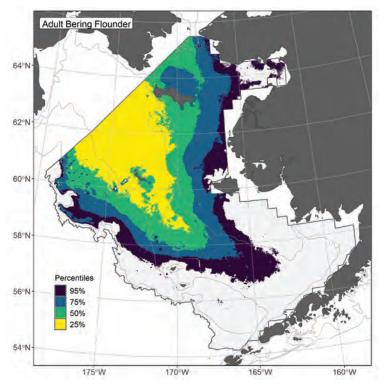


Figure E-37 EFH area of EBS adult Bering flounder, summer

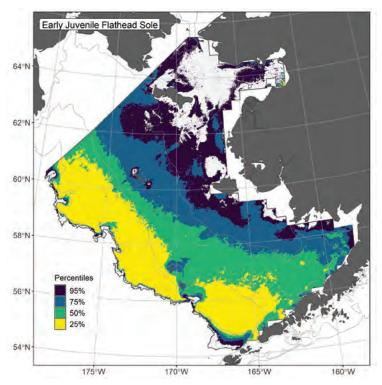


Figure E-38 EFH area of EBS settled early juvenile flathead sole, summer

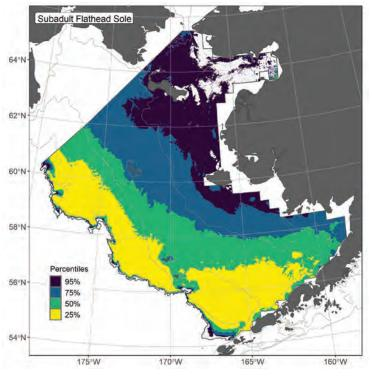


Figure E-39 EFH area of EBS subadult flathead sole, summer

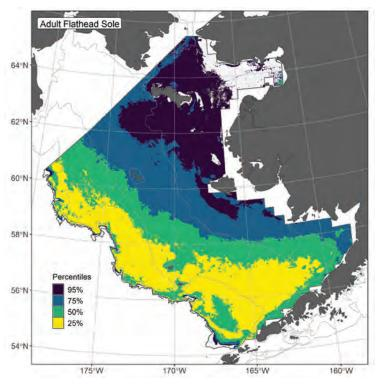


Figure E-40 EFH area of EBS adult flathead sole, summer

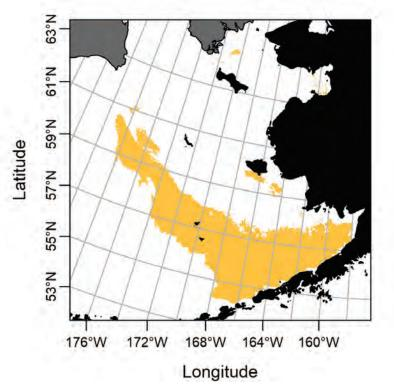


Figure E-41 EFH area of EBS flathead sole eggs, summer

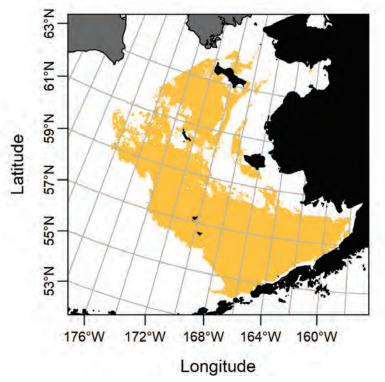


Figure E-42 EFH area of EBS flathead sole larvae, summer

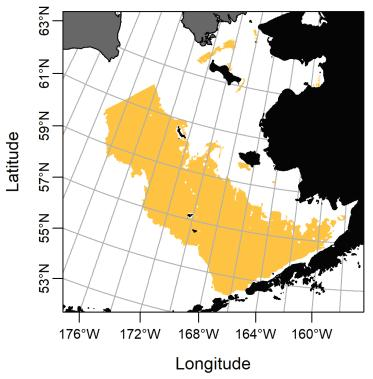


Figure E-43 EFH area of EBS adult flathead sole, fall

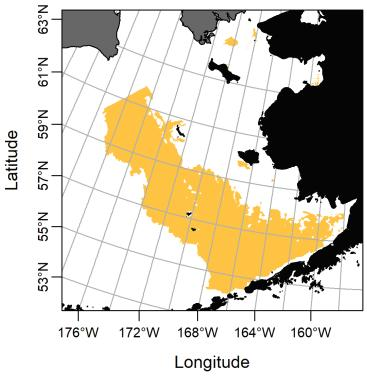


Figure E-44 EFH area of EBS adult flathead sole, winter

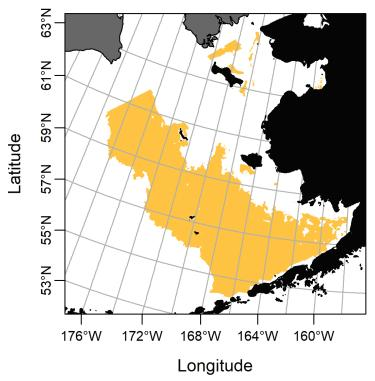


Figure E-45 EFH area of EBS adult flathead sole, spring

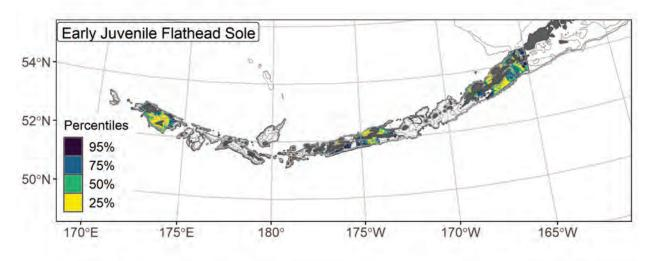


Figure E-46 EFH area of AI settled early juvenile flathead sole, summer

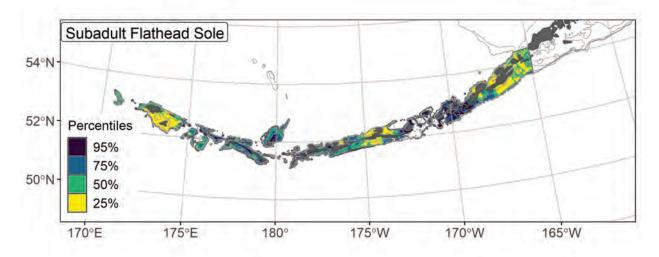


Figure E-47 EFH area of AI subadult flathead sole, summer

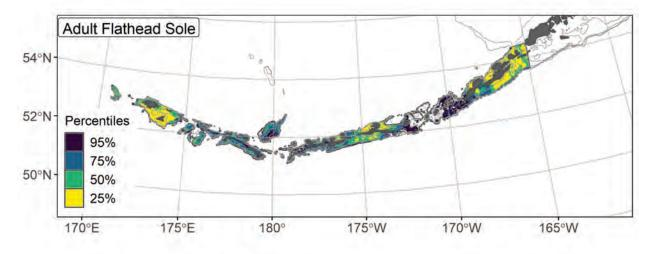


Figure E-48 EFH area of AI adult flathead sole, summer

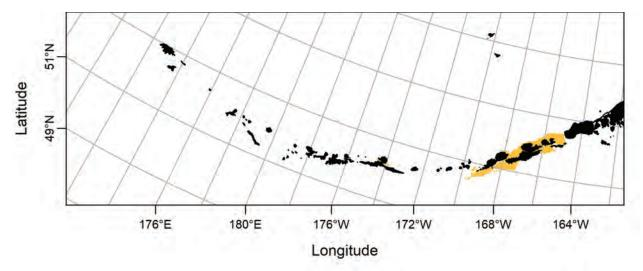


Figure E-49 EFH area of AI flathead sole eggs, summer

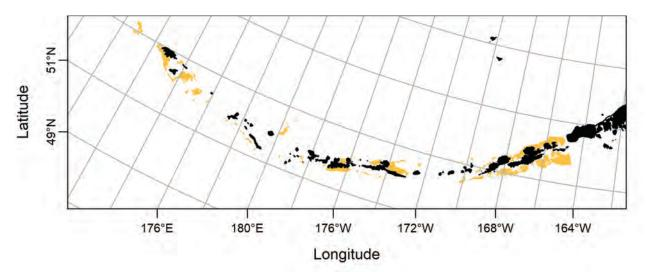


Figure E-50 EFH area of AI adult flathead sole, fall

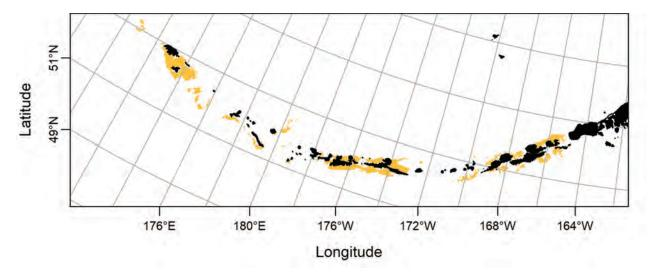


Figure E-51 EFH area of AI adult flathead sole, winter

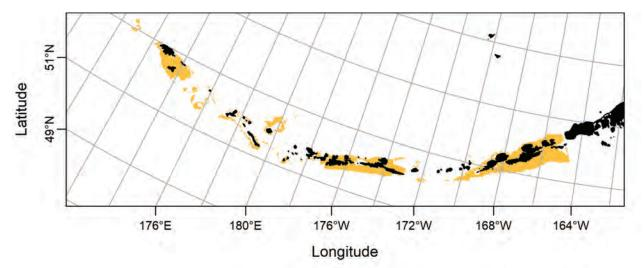


Figure E-52 EFH area of AI adult flathead sole, spring

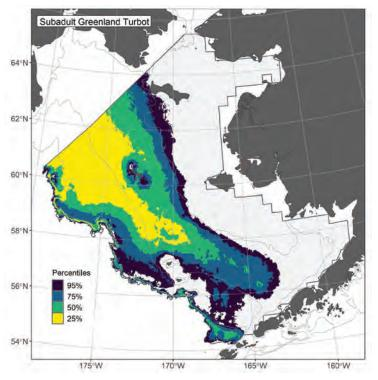


Figure E-53 EFH area of EBS subadult Greenland turbot, summer

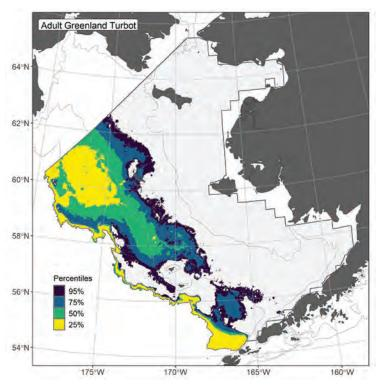
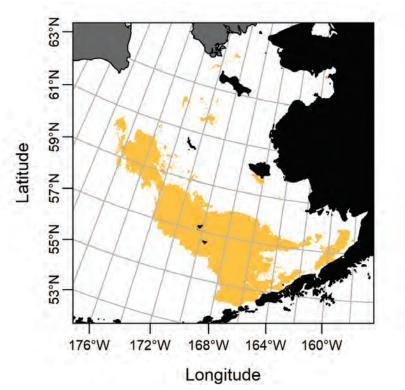


Figure E-54 EFH area of EBS adult Greenland turbot, summer





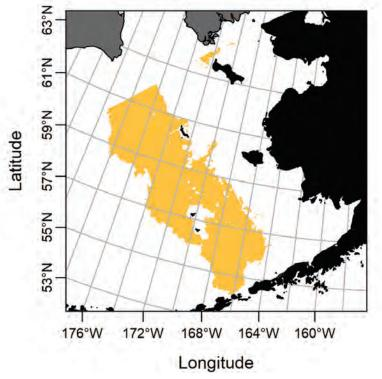


Figure E-56 EFH area of EBS adult Greenland turbot, fall

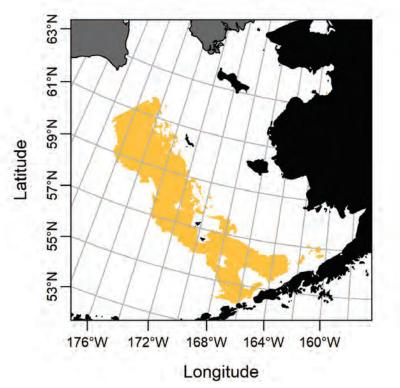


Figure E-57 EFH area of EBS adult Greenland turbot, winter

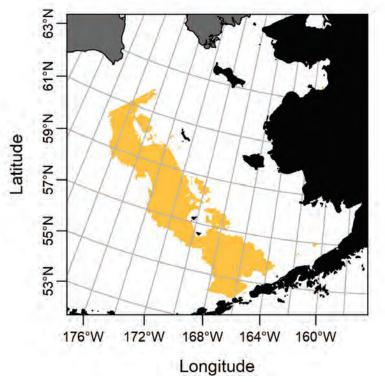


Figure E-58 EFH area of EBS adult Greenland turbot, spring

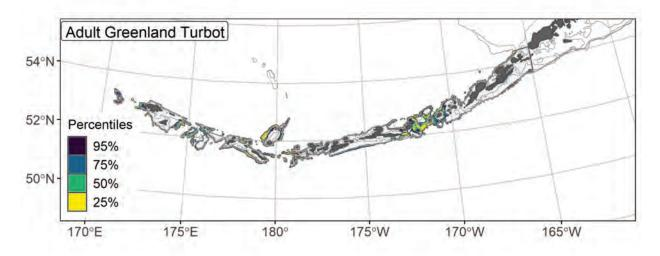


Figure E-59 EFH area of AI adult Greenland turbot, summer

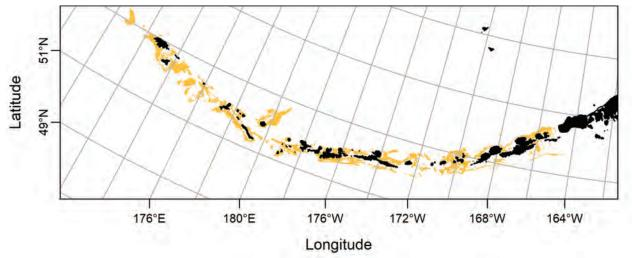


Figure E-60 EFH area of AI adult Greenland turbot, fall

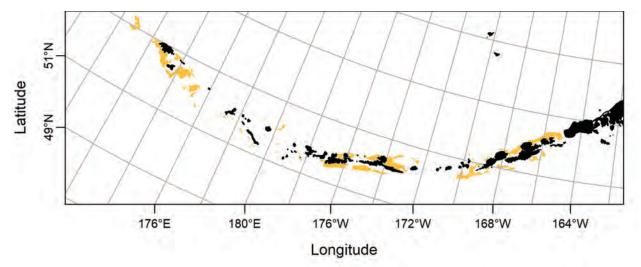


Figure E-61 EFH area of AI adult Greenland turbot, winter

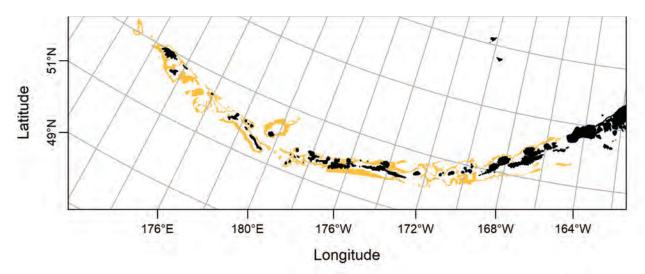


Figure E-62 EFH area of AI adult Greenland turbot, spring

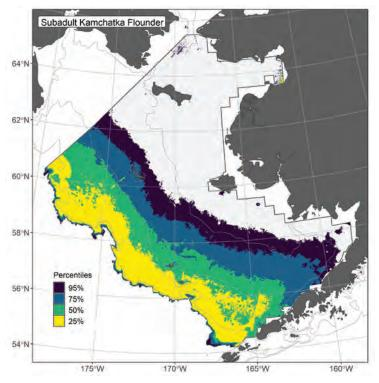


Figure E-63 EFH area of EBS subadult Kamchatka flounder, summer

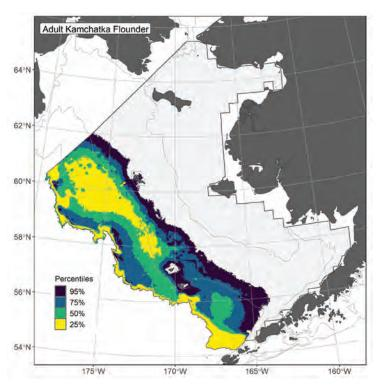
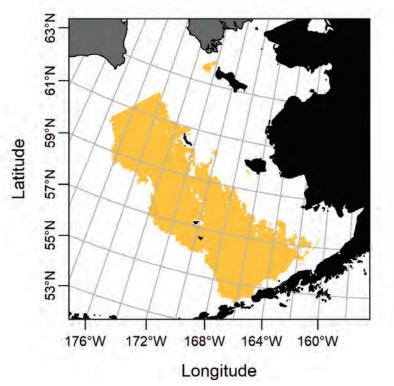


Figure E-64 EFH area of EBS adult Kamchatka flounder, summer





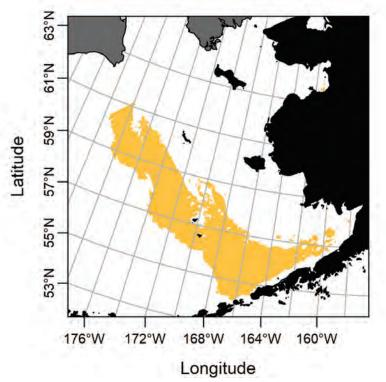


Figure E-66 EFH area of EBS adult Kamchatka flounder, winter

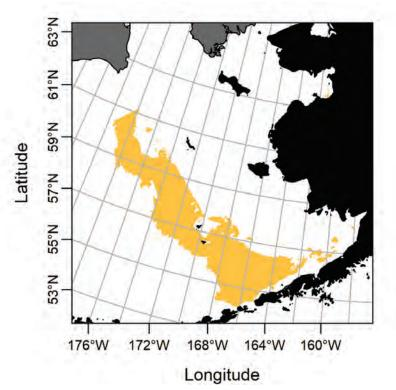


Figure E-67 EFH area of EBS adult Kamchatka flounder, spring

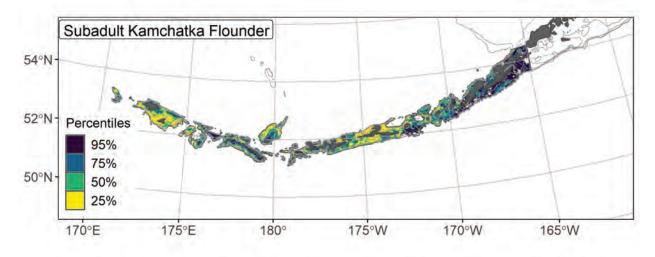


Figure E-68 EFH area of AI subadult Kamchatka flounder, summer

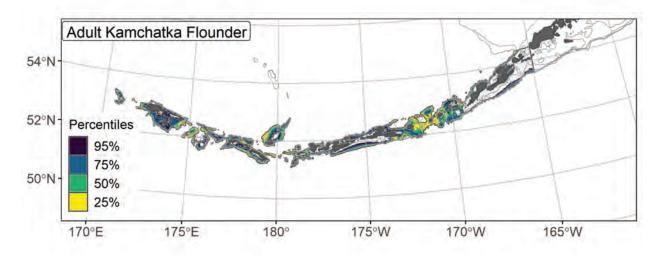


Figure E-69 EFH area of AI adult Kamchatka flounder, summer

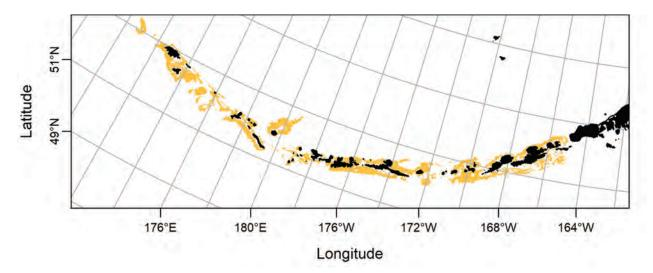


Figure E-70 EFH area of AI adult Kamchatka flounder, fall

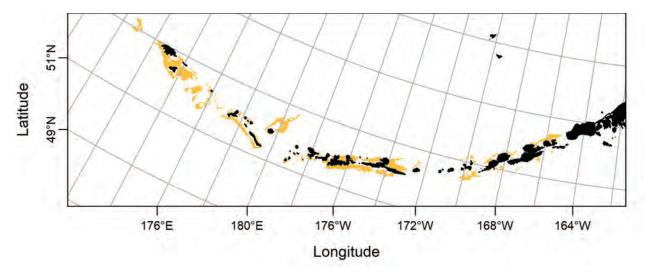


Figure E-71 EFH area of AI adult Kamchatka flounder, winter

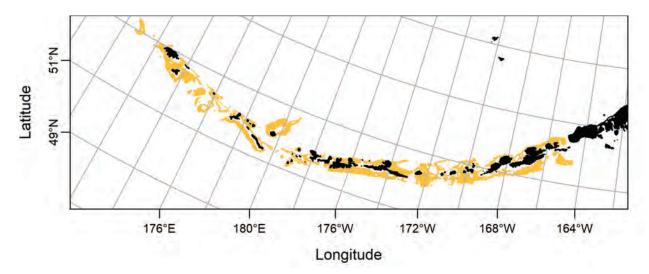


Figure E-72 EFH area of AI adult Kamchatka flounder, spring

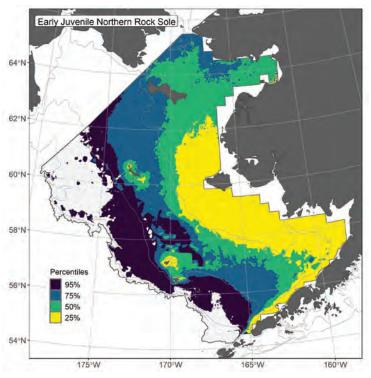


Figure E-73 EFH area of EBS settled early juvenile northern rock sole, summer

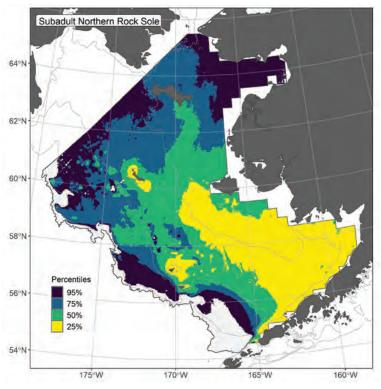


Figure E-74 EFH area of EBS subadult northern rock sole, summer

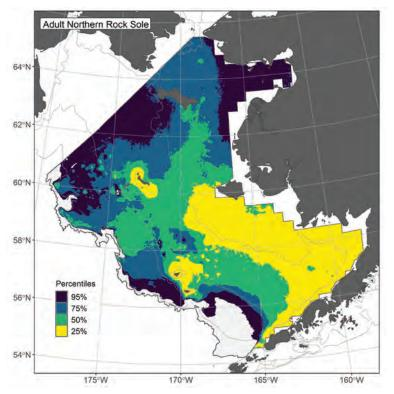


Figure E-75 EFH area of EBS adult northern rock sole, summer

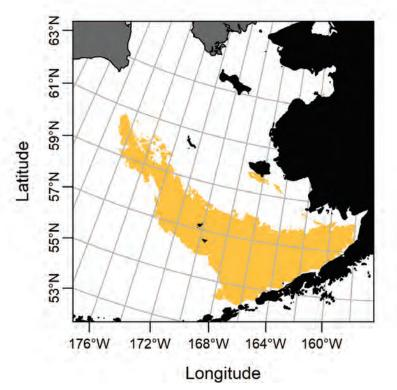


Figure E-76 EFH area of EBS larval northern rock sole, summer

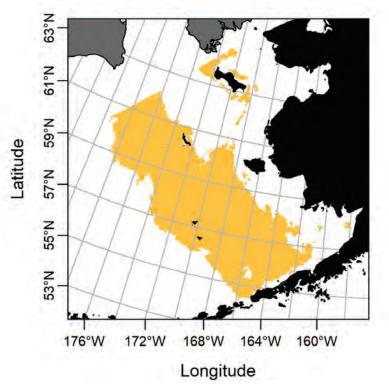


Figure E-77 EFH area of EBS adult northern rock sole, fall

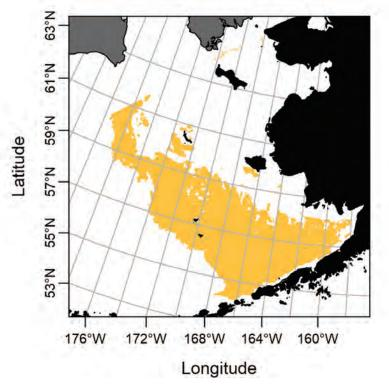


Figure E-78 EFH area of EBS adult northern rock sole, winter

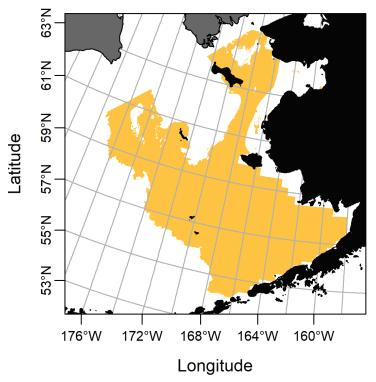


Figure E-79 EFH area of EBS adult northern rock sole, spring

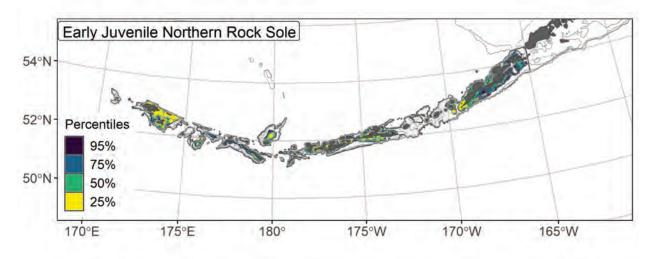


Figure E-80 EFH area of AI settled early juvenile northern rock sole, summer

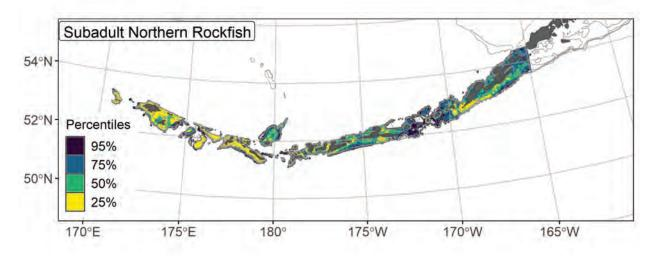


Figure E-81 EFH area of AI subadult northern rock sole, summer

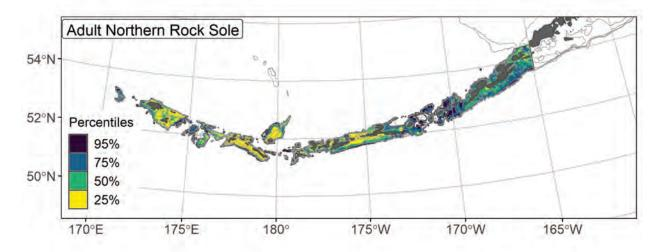


Figure E-82 EFH area of AI adult northern rock sole, summer

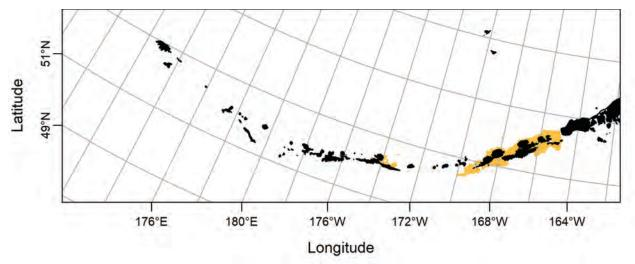


Figure E-83 EFH area of AI northern rock sole larvae, summer

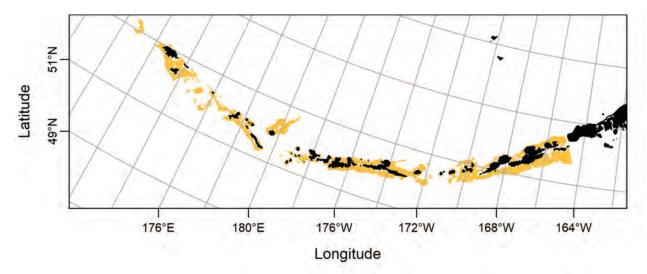


Figure E-84 EFH area of AI adult northern rock sole, fall

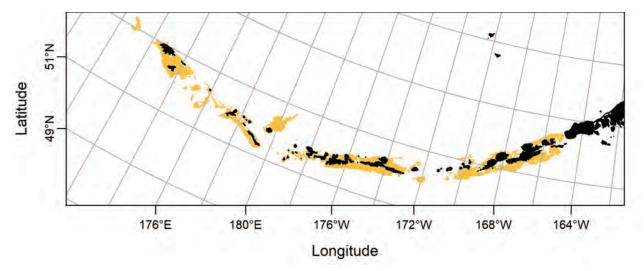


Figure E-85 EFH area of AI adult northern rock sole, winter

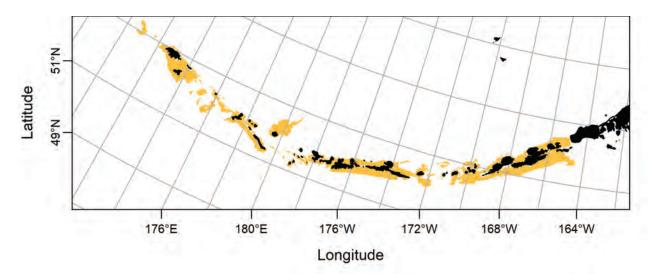


Figure E-86 EFH area of AI adult northern rock sole, spring

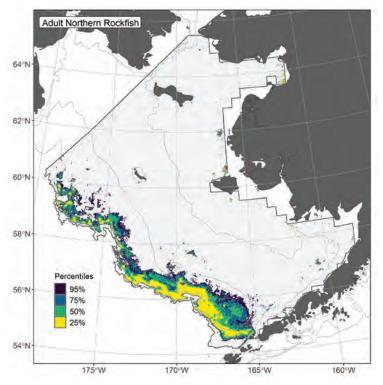


Figure E-87 EFH area of EBS adult northern rockfish, summer

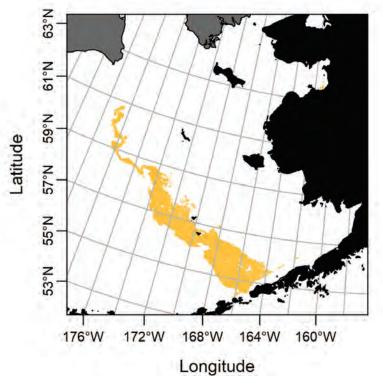


Figure E-88 EFH area of EBS adult northern rockfish, fall

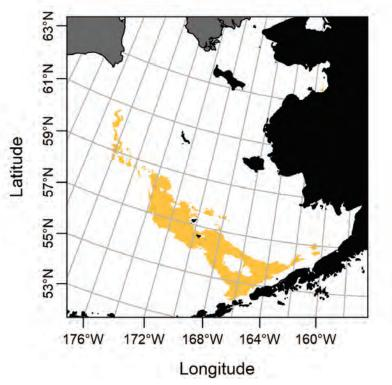


Figure E-89 EFH area of EBS adult northern rockfish, winter

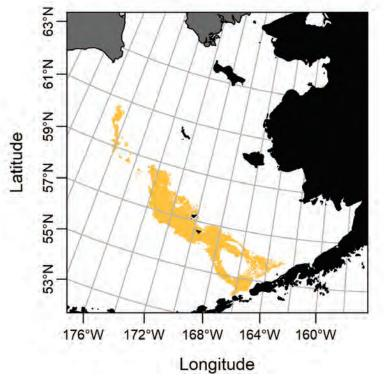


Figure E-90 EFH area of EBS adult northern rockfish, spring

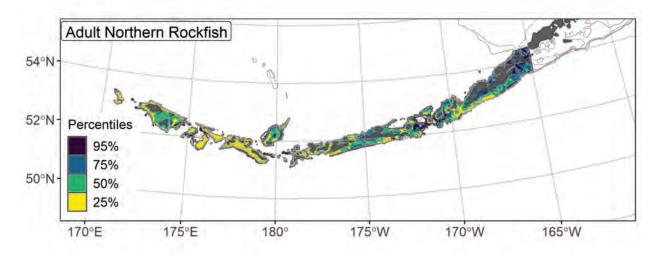


Figure E-91 EFH area of AI adult northern rockfish, summer

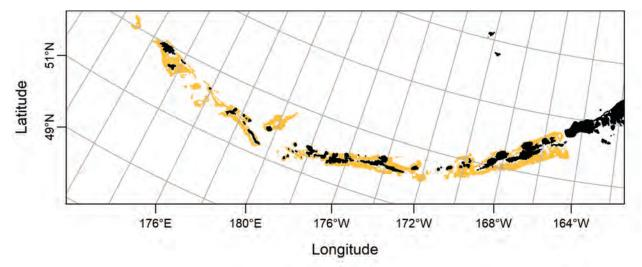


Figure E-92 EFH area of AI adult northern rockfish, fall

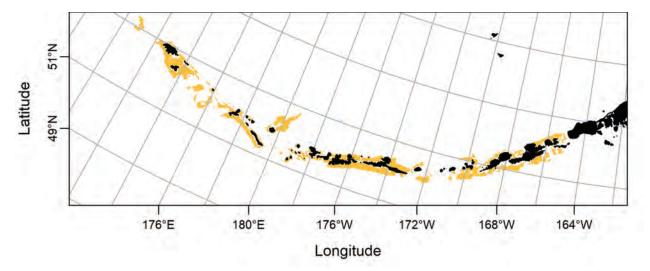


Figure E-93 EFH area of AI adult northern rockfish, winter

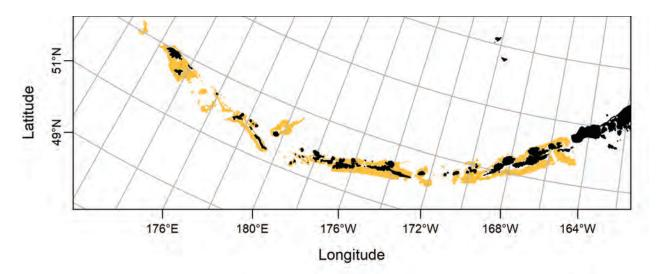


Figure E-94 EFH area of AI adult northern rockfish, spring

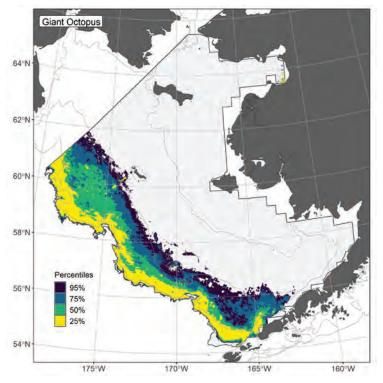


Figure E-95 EFH area of EBS adult giant octopus, summer

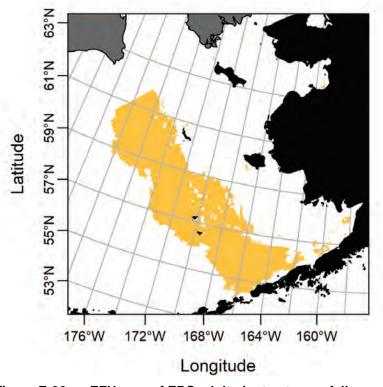


Figure E-96 EFH area of EBS adult giant octopus, fall

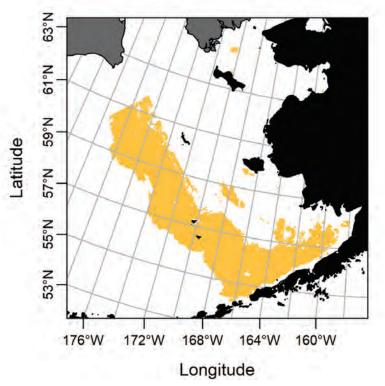


Figure E-97 EFH area of EBS adult giant octopus, winter

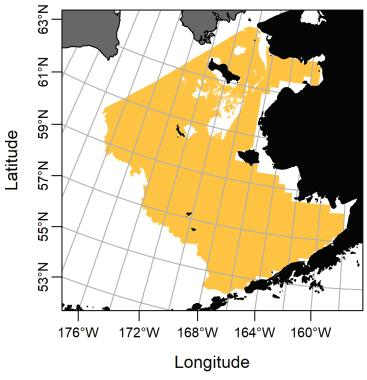


Figure E-98 EFH area of EBS adult giant octopus, spring

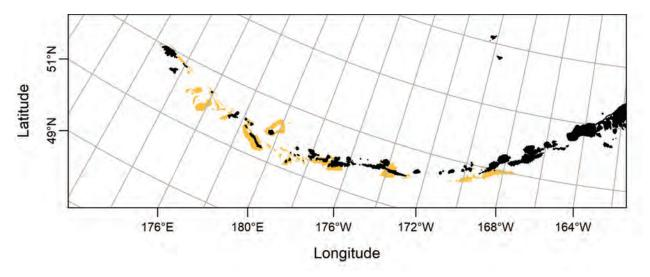


Figure E-99 EFH area of AI adult giant octopus, summer

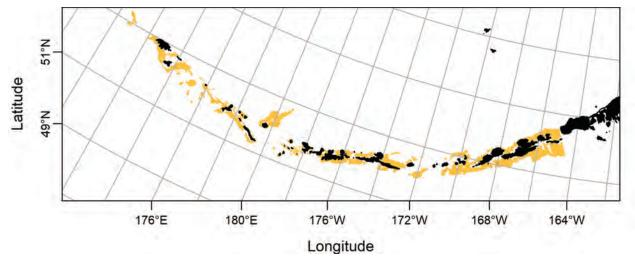


Figure E-100 EFH area of AI adult giant octopus, fall

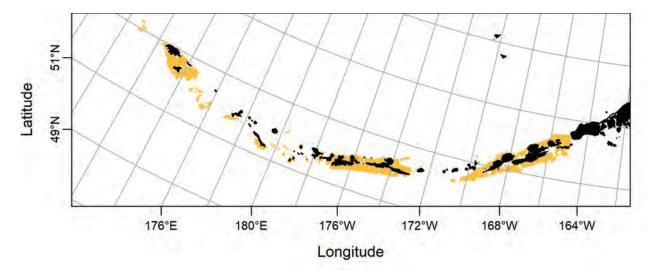


Figure E-101 EFH area of AI adult giant octopus, winter

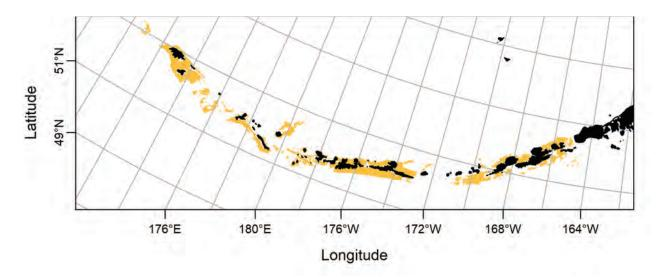


Figure E-102 EFH area of AI adult giant octopus, spring

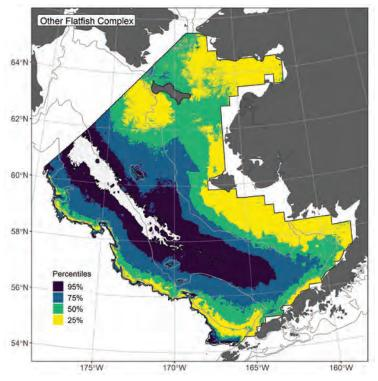


Figure E-103 EFH area of EBS subadult/adult other flatfish complex, summer

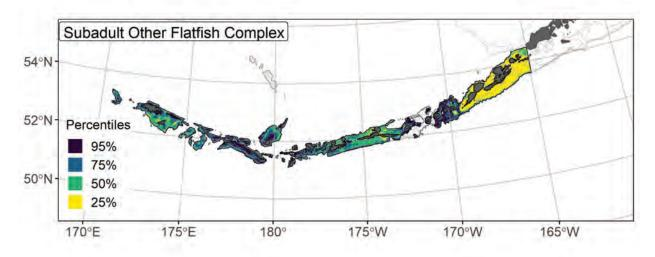


Figure E-104 EFH area of AI subadult other flatfish complex, summer

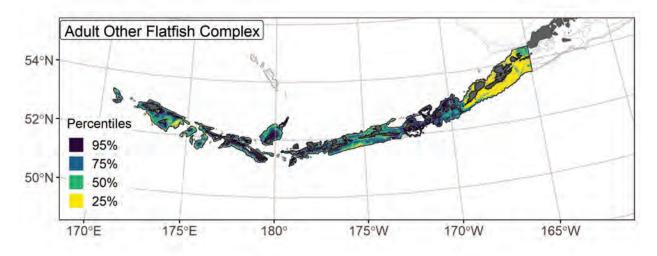


Figure E-105 EFH area of AI adult other flatfish complex, summer

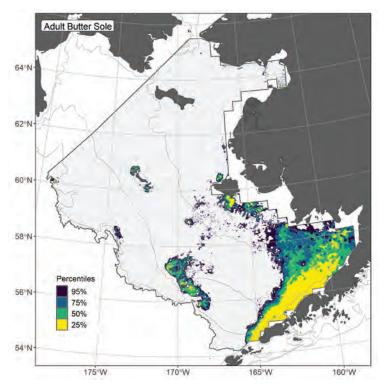


Figure E-106 EFH area of EBS subadult/adult butter sole, summer

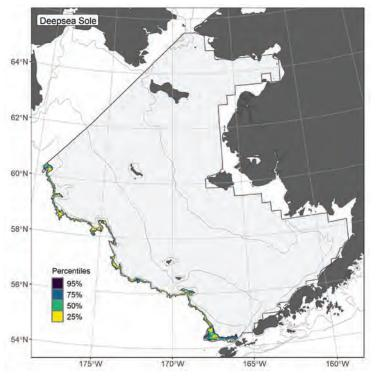


Figure E-107 EFH area of EBS subadult/adult deepsea sole, summer

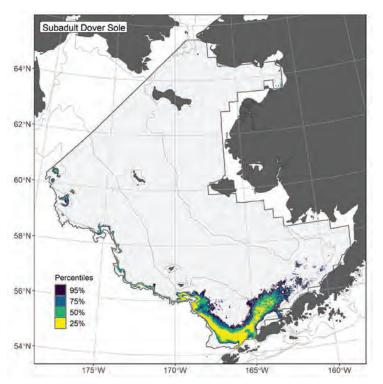


Figure E-108 EFH area of EBS subadult Dover sole, summer

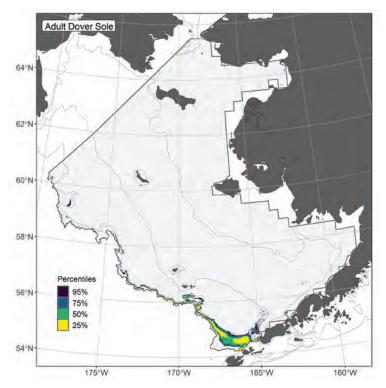


Figure E-109 EFH area of EBS adult Dover sole, summer

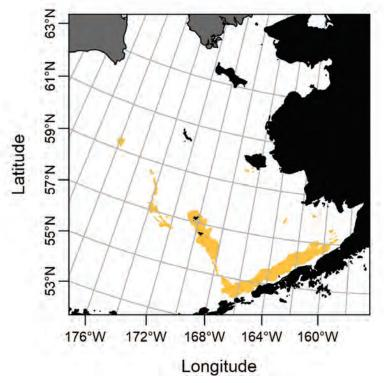


Figure E-110 EFH area of EBS adult Dover sole, winter

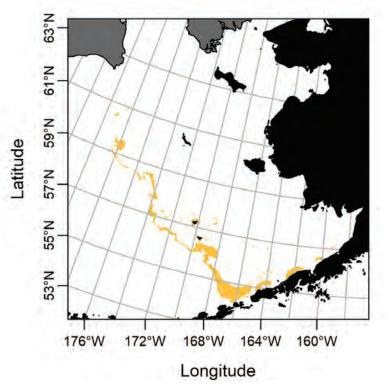


Figure E-111 EFH area of EBS adult Dover sole, spring

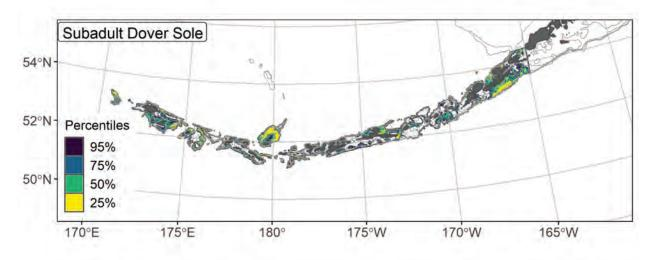


Figure E-112 EFH area of AI subadult Dover sole, summer

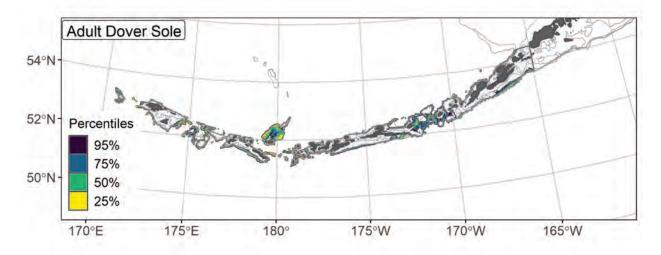


Figure E-113 EFH area of AI adult Dover sole, summer

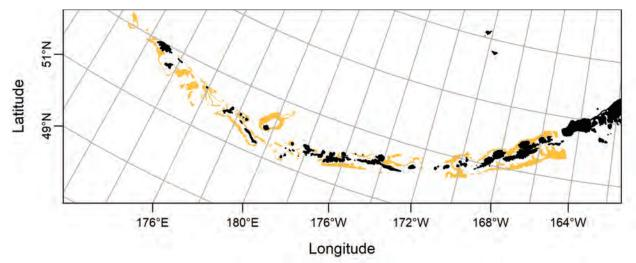


Figure E-114 EFH area of AI adult Dover sole, spring

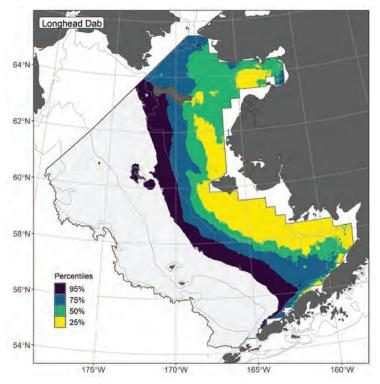


Figure E-115 EFH area of EBS subadult/adult longhead dab, summer

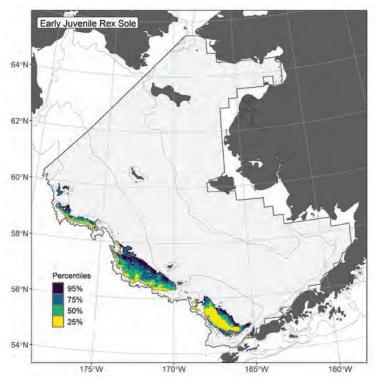


Figure E-116 EFH area of EBS settled early juvenile rex sole, summer

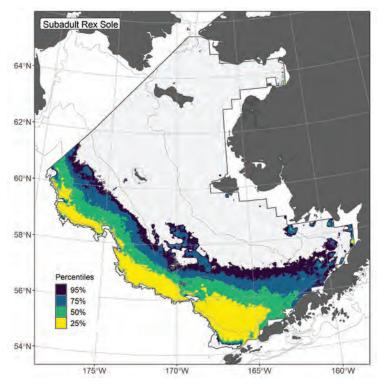


Figure E-117 EFH area of EBS subadult rex sole, summer

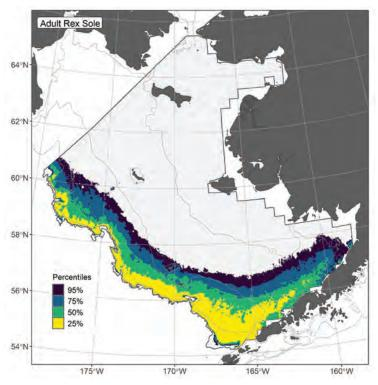


Figure E-118 EFH area of EBS adult rex sole, summer

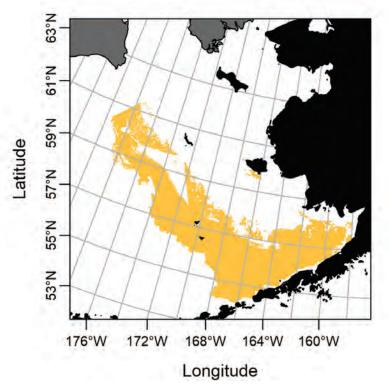


Figure E-119 EFH area of EBS rex sole eggs, summer

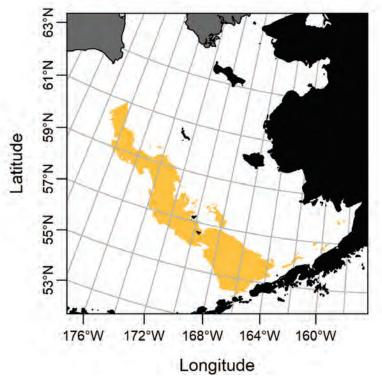


Figure E-120 EFH area of EBS adult rex sole, fall

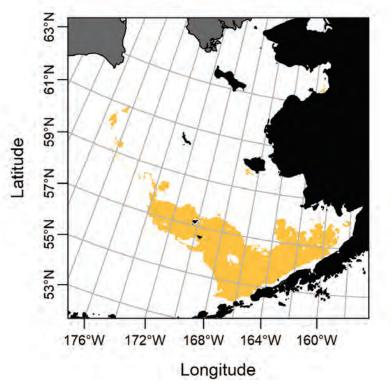


Figure E-121 EFH area of EBS adult rex sole, winter

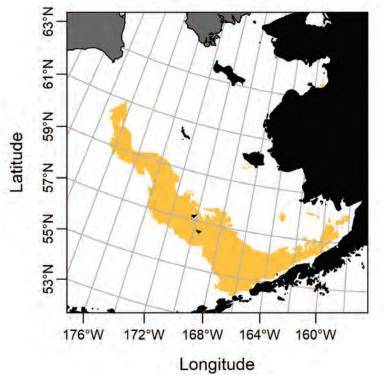


Figure E-122 EFH area of EBS adult rex sole, spring

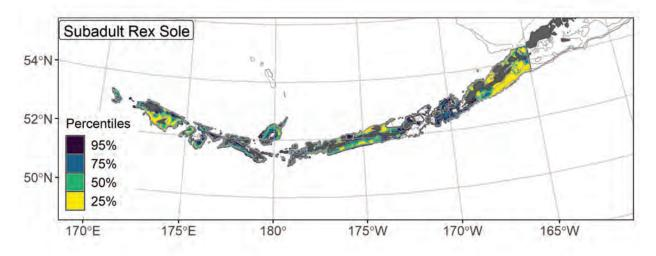


Figure E-123 EFH area of AI subadult rex sole, summer

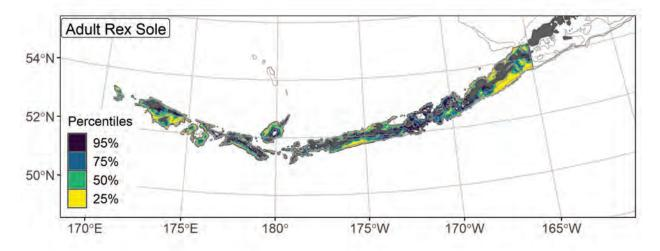


Figure E-124 EFH area of AI adult rex sole, summer

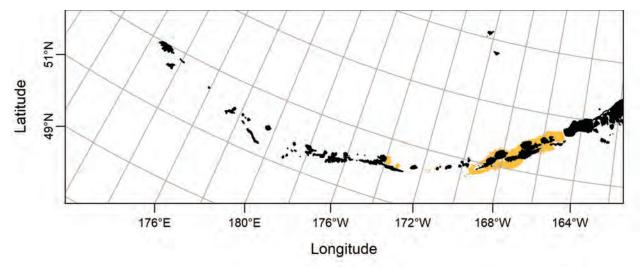


Figure E-125 EFH area of AI rex sole eggs, summer

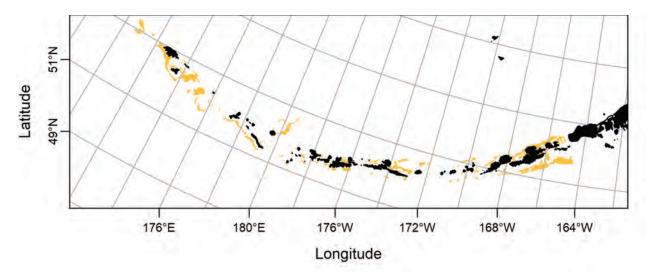


Figure E-126 EFH area of AI adult rex sole, fall

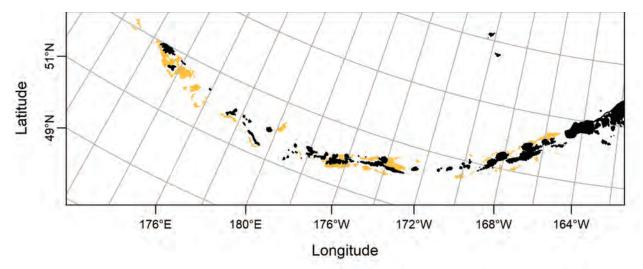


Figure E-127 EFH area of AI adult rex sole, winter

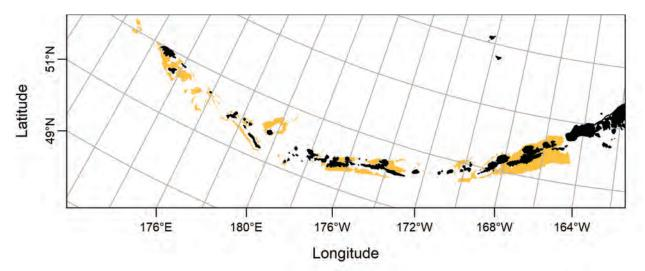


Figure E-128 EFH area of AI adult rex sole, spring

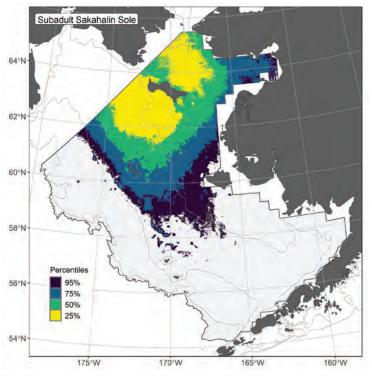


Figure E-129 EFH area of EBS subadult Sakhalin sole, summer

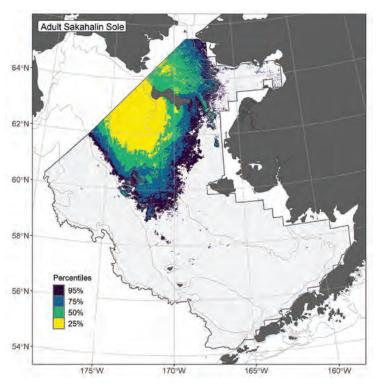


Figure E-130 EFH area of EBS adult Sakhalin sole, summer

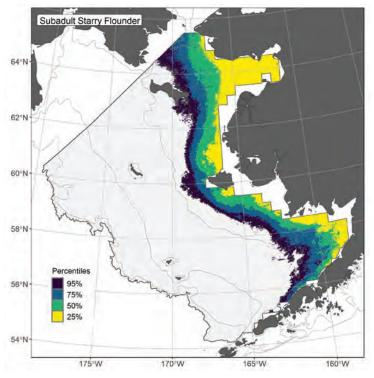


Figure E-131 EFH area of EBS subadult starry flounder, summer

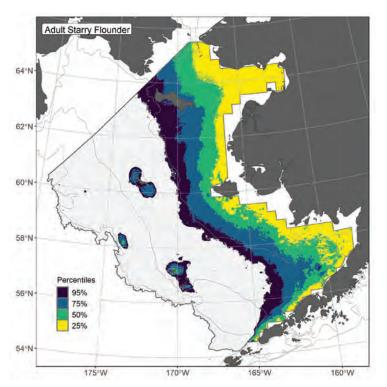


Figure E-132 EFH area of EBS adult starry flounder, summer

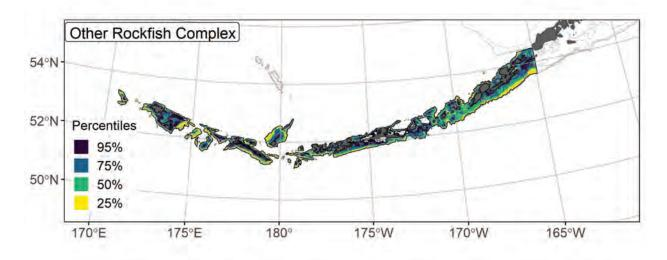


Figure E-133 EFH area of AI subadult/adult other rockfish complex, summer

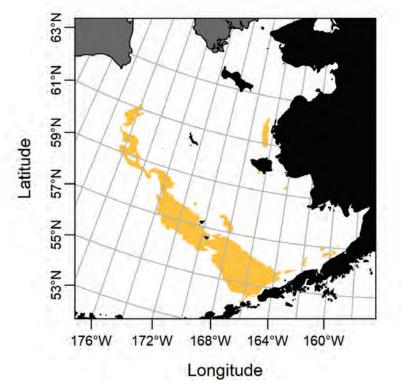


Figure E-134 EFH area of EBS of adult dusky rockfish, summer

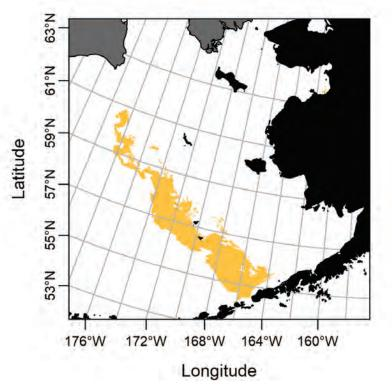


Figure E-135 EFH area of EBS adult dusky rockfish, fall

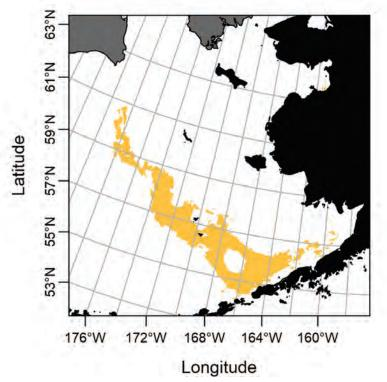


Figure E-136 EFH area of EBS adult dusky rockfish, winter

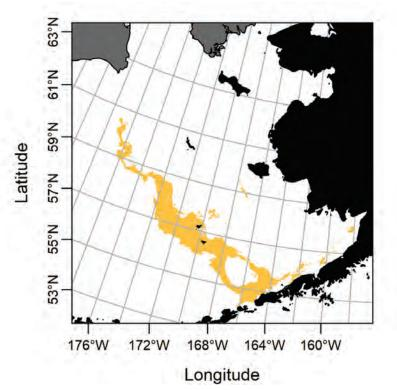


Figure E-137 EFH area of EBS adult dusky rockfish, spring

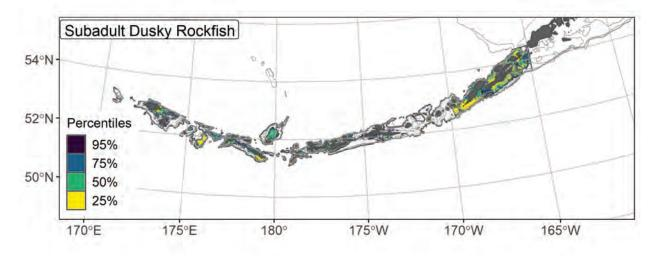
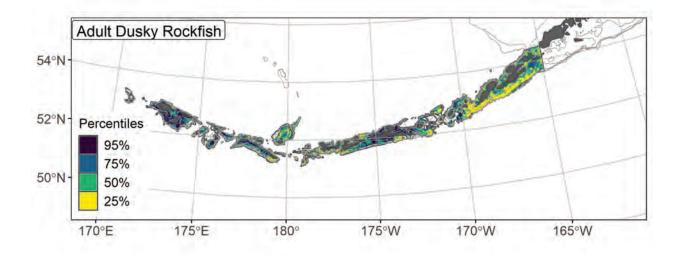
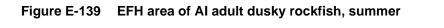


Figure E-138 EFH area of AI subadult dusky rockfish, summer





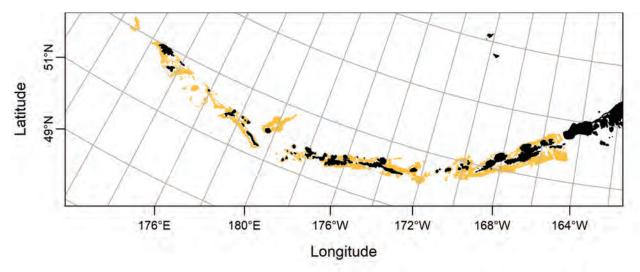


Figure E-140 EFH area of AI adult dusky rockfish, fall

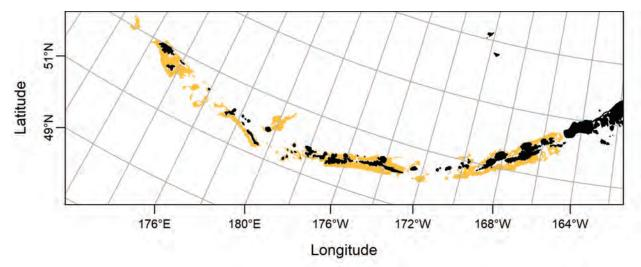


Figure E-141 EFH area of AI adult dusky rockfish, winter

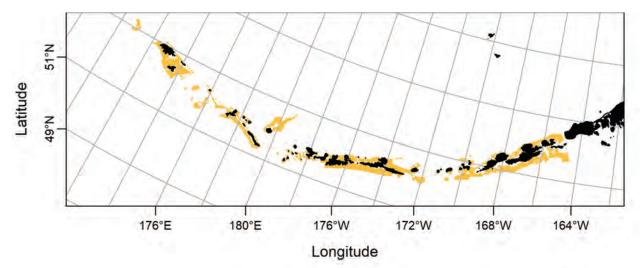


Figure E-142 EFH area of AI adult dusky rockfish, spring

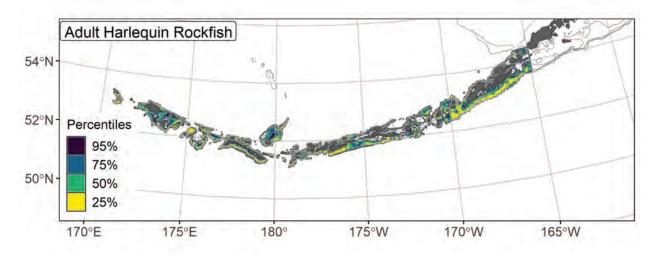


Figure E-143 EFH area of AI adult harlequin rockfish, summer

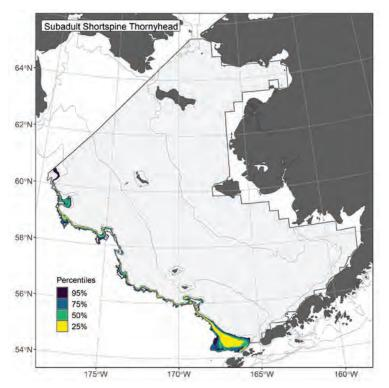


Figure E-144 EFH area of EBS subadult shortspine thornyhead rockfish, summer

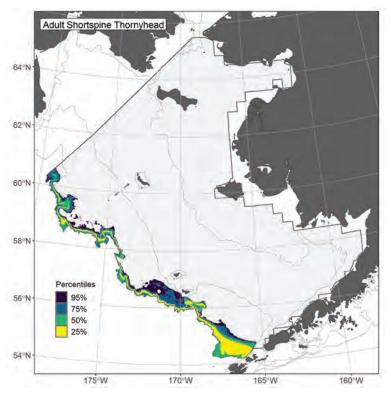


Figure E-145 EFH area of EBS adult shortspine thornyhead rockfish, summer

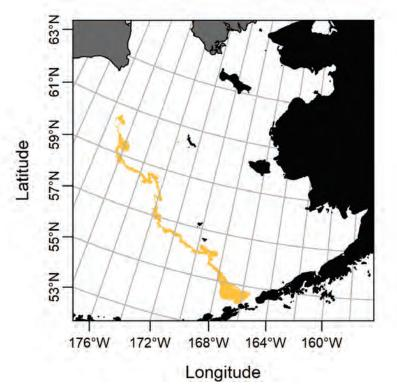


Figure E-146 EFH area of EBS adult shortspine thornyhead rockfish, fall

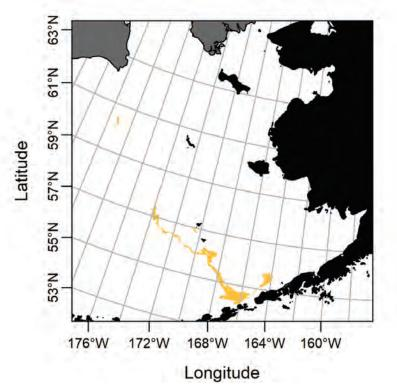


Figure E-147 EFH area of EBS adult shortspine thornyhead rockfish, winter

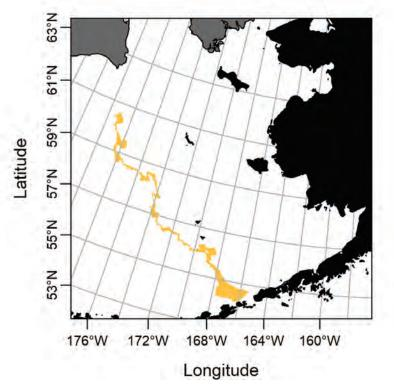


Figure E-148 EFH area of EBS adult shortspine thornyhead rockfish, spring

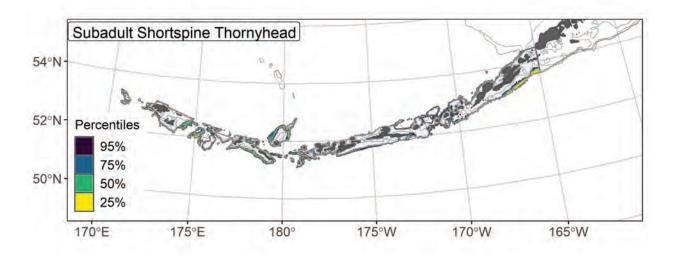


Figure E-149 EFH area of AI subadult shortspine thornyhead rockfish, summer

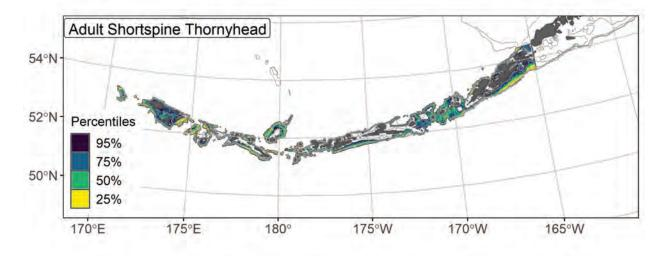


Figure E-150 EFH area of AI adult shortspine thornyhead rockfish, summer

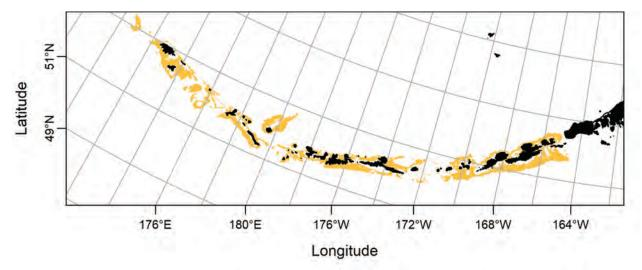


Figure E-151 EFH area of AI adult shortspine thornyhead rockfish, fall

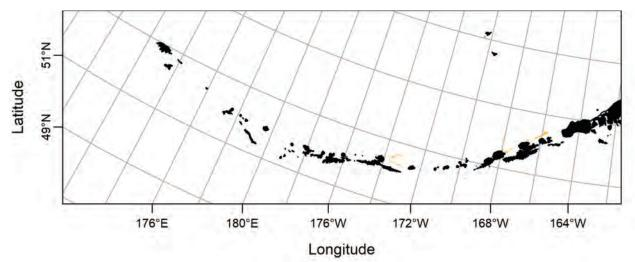


Figure E-152 EFH area of AI adult shortspine thornyhead rockfish, winter

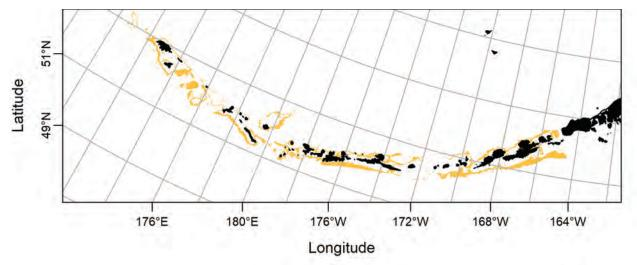


Figure E-153 EFH area of AI adult shortspine thornyhead rockfish, spring

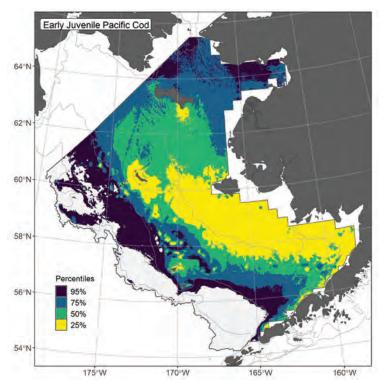


Figure E-154 EFH area of EBS settled early juvenile Pacific cod, summer

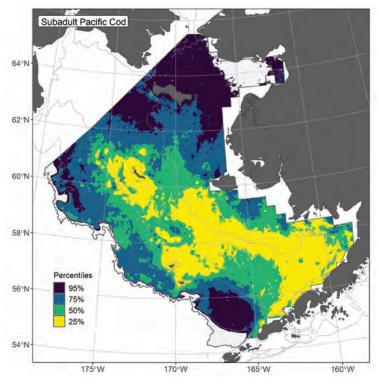


Figure E-155 EFH area of EBS subadult Pacific cod, summer

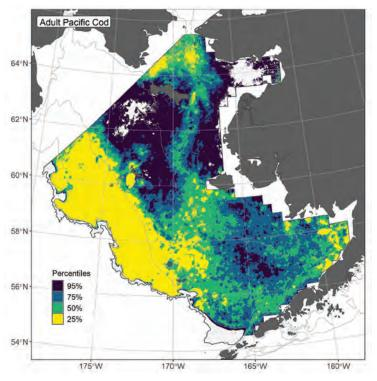


Figure E-156 EFH area of EBS adult Pacific cod, summer

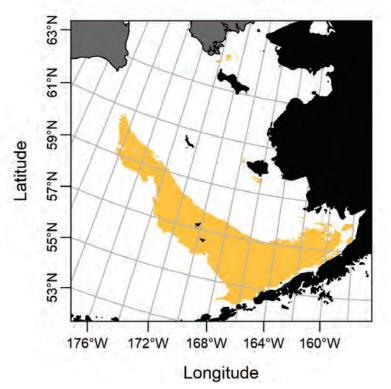


Figure E-157 EFH area of EBS Pacific cod larvae, summer

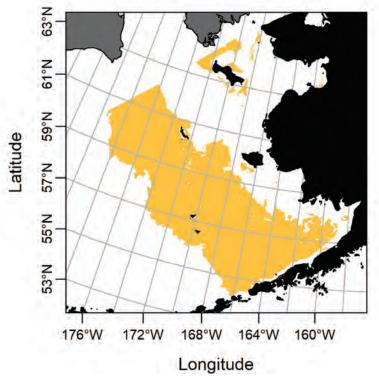


Figure E-158 EFH area of EBS adult Pacific cod, fall

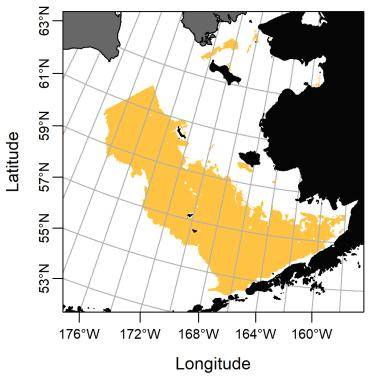


Figure E-159 EFH area of EBS adult Pacific cod, winter

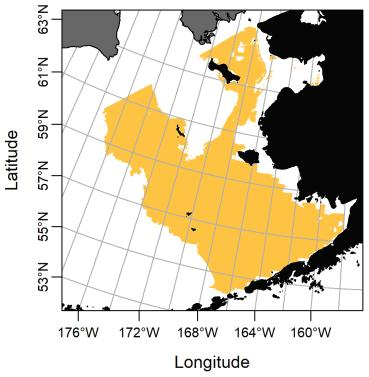


Figure E-160 EFH area of EBS adult Pacific cod, spring

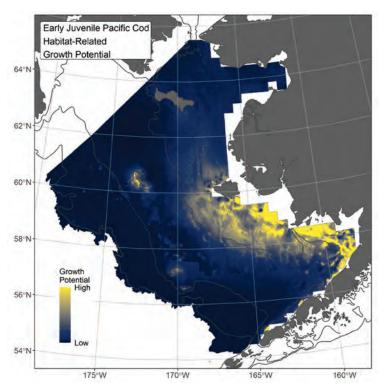


Figure E-161 EFH area of EBS settled early juvenile Pacific cod, habitat-related growth potential, summer

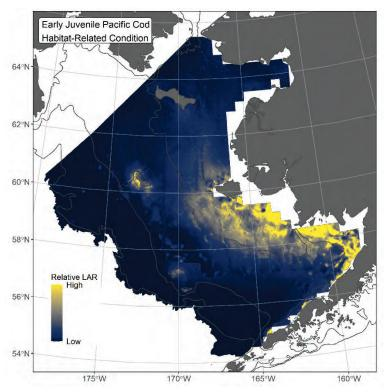


Figure E-162 EFH area of EBS settled early juvenile Pacific cod, habitat-related condition, summer

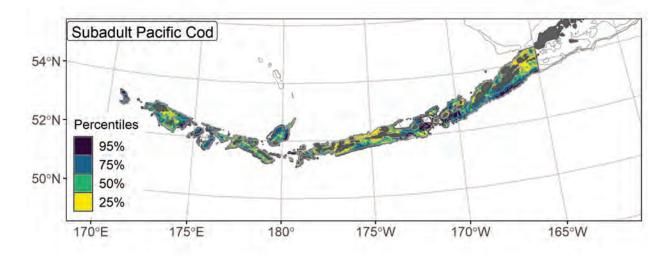


Figure E-163 EFH area of AI subadult Pacific cod, summer

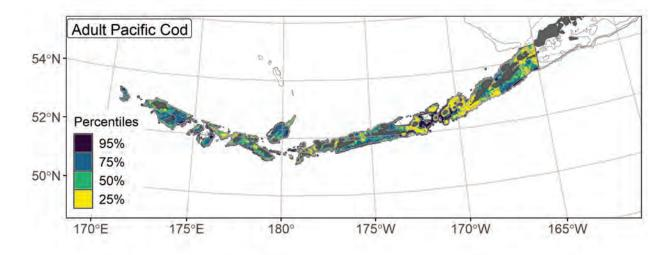


Figure E-164 EFH area of AI adult Pacific cod, summer

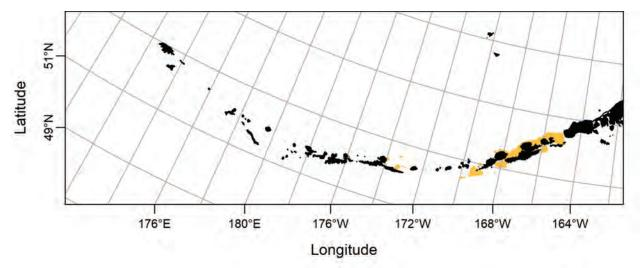


Figure E-165 EFH area of Al larvae Pacific cod, summer

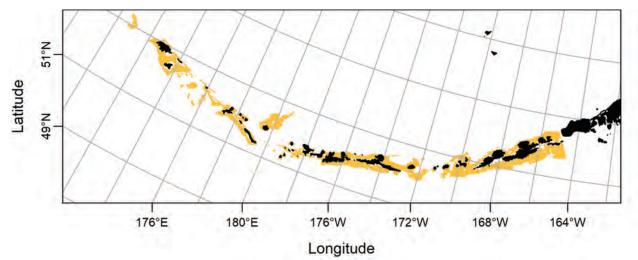


Figure E-166 EFH area of AI adult Pacific cod, fall

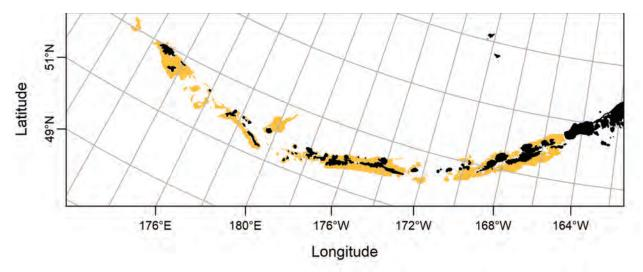


Figure E-167 EFH area of AI adult Pacific cod, winter

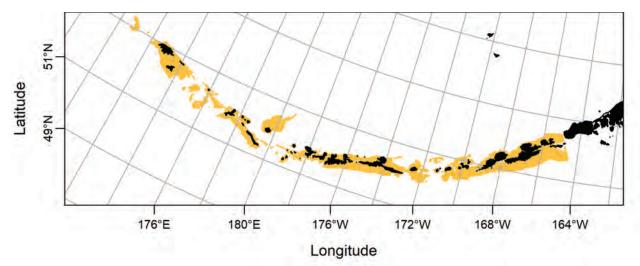


Figure E-168 EFH area of AI adult Pacific cod, spring

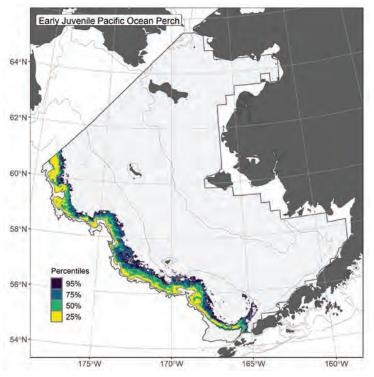


Figure E-169 EFH area of EBS settled early juvenile Pacific ocean perch, summer

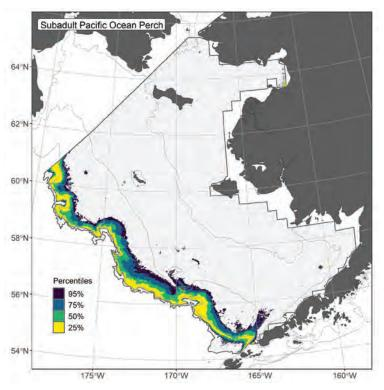


Figure E-170 EFH area of EBS subadult Pacific ocean perch, summer

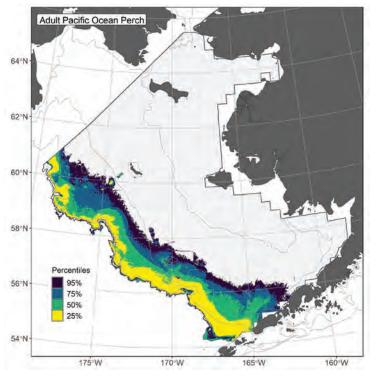


Figure E-171 EFH area of EBS adult Pacific ocean perch, summer

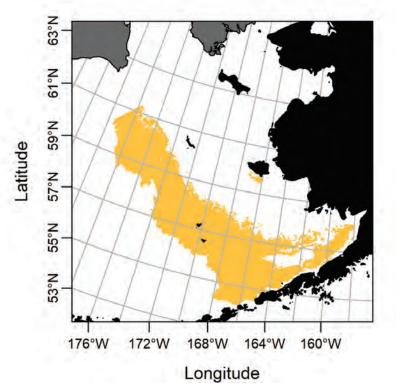


Figure E-172 EFH area of EBS Pacific ocean perch larvae, summer

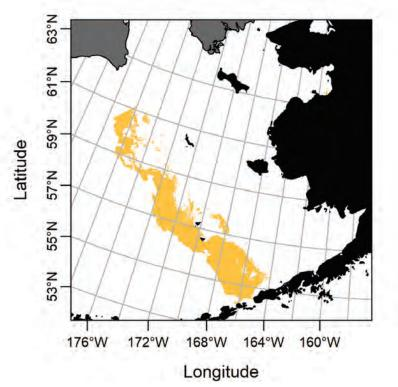


Figure E-173 EFH area of EBS adult Pacific ocean perch, fall

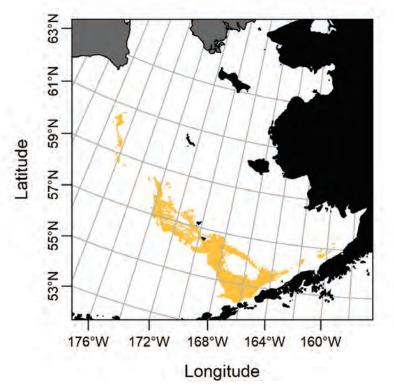


Figure E-174 EFH area of EBS adult Pacific ocean perch, winter

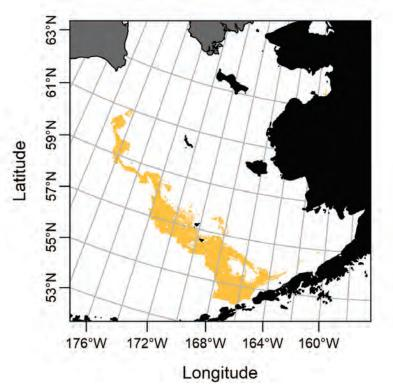


Figure E-175 EFH area of EBS adult Pacific ocean perch, spring

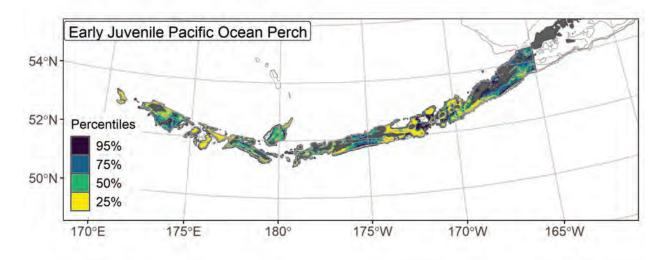


Figure E-176 EFH area of AI settled early juvenile Pacific ocean perch, summer

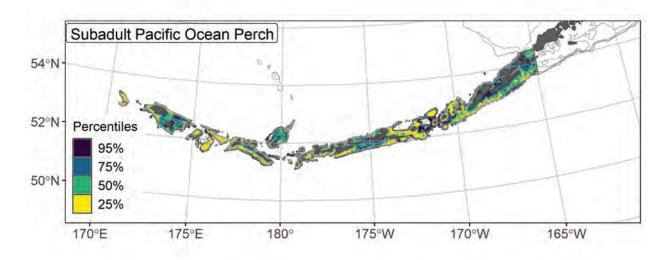


Figure E-177 EFH area of AI subadult Pacific ocean perch, summer

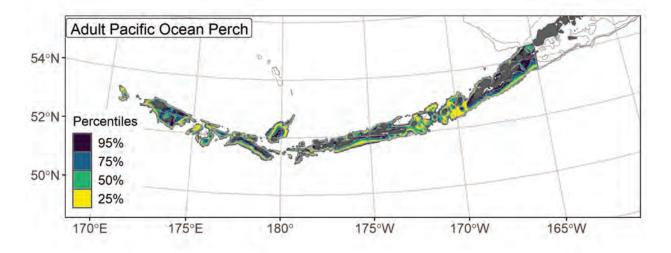


Figure E-178 EFH area of AI adult Pacific ocean perch, summer

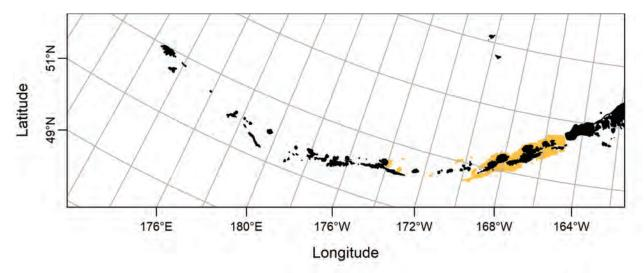


Figure E-179 EFH area of AI Pacific ocean perch larvae, summer

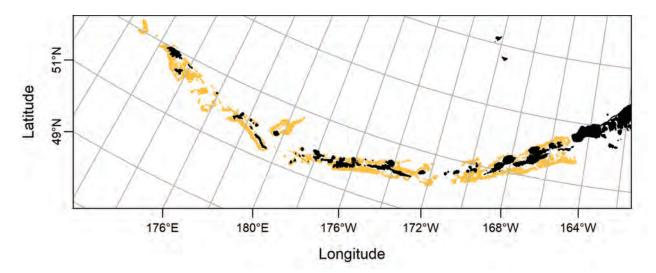


Figure E-180 EFH area of AI adult Pacific ocean perch, fall

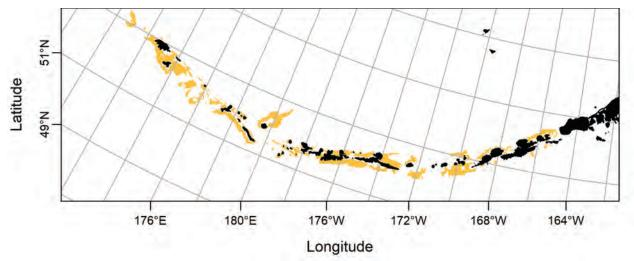


Figure E-181 EFH area of AI adult Pacific ocean perch, winter

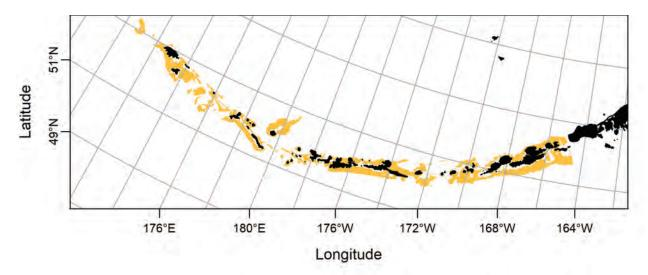


Figure E-182 EFH area of AI adult Pacific ocean perch, spring

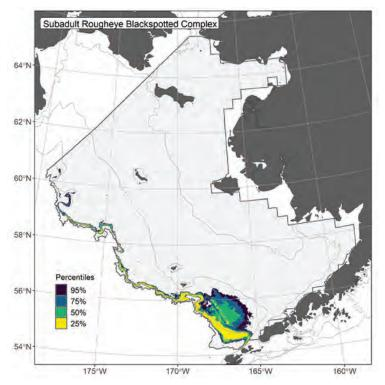


Figure E-183 EFH area of EBS subadult rougheye/blackspotted rockfish, summer

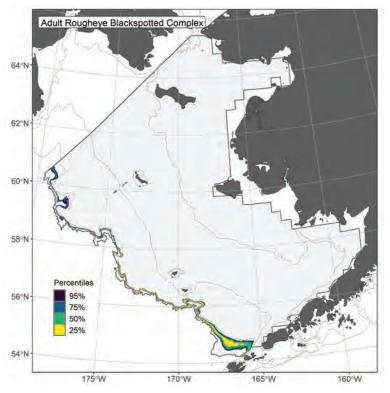


Figure E-184 EFH area of EBS adult rougheye/blackspotted rockfish, summer

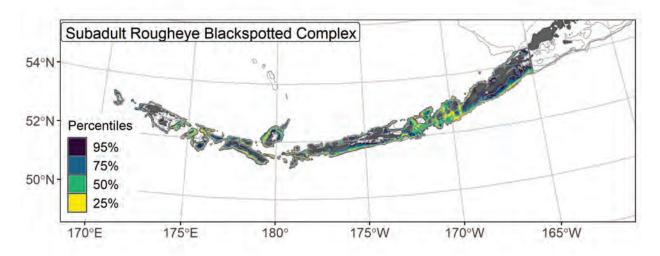


Figure E-185 EFH area of AI subadult rougheye/blackspotted rockfish, summer




Figure E-186 EFH area of AI adult rougheye/blackspotted rockfish, summer

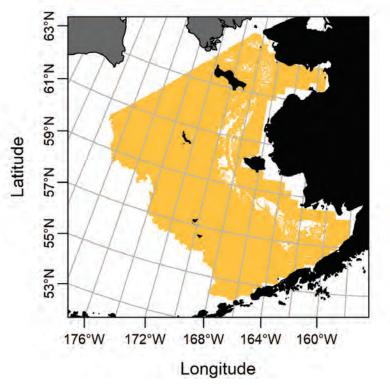


Figure E-187 EFH area of EBS adult rougheye rockfish, fall

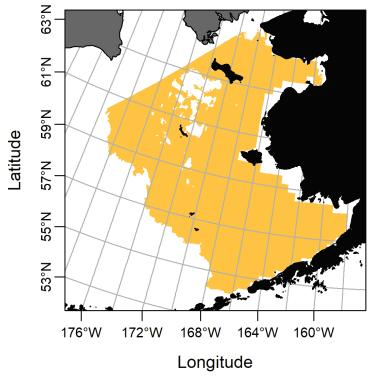


Figure E-188 EFH area of EBS adult rougheye rockfish, winter

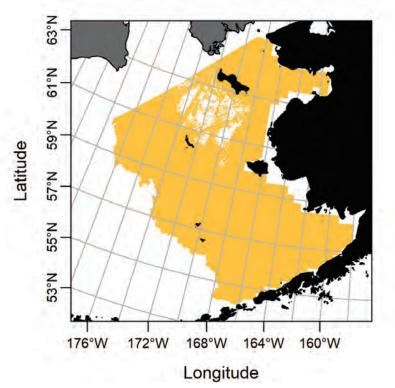


Figure E-189 EFH area of EBS adult rougheye rockfish, spring

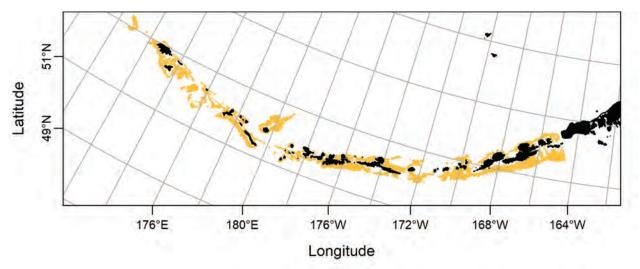


Figure E-190 EFH area of AI adult rougheye rockfish, fall

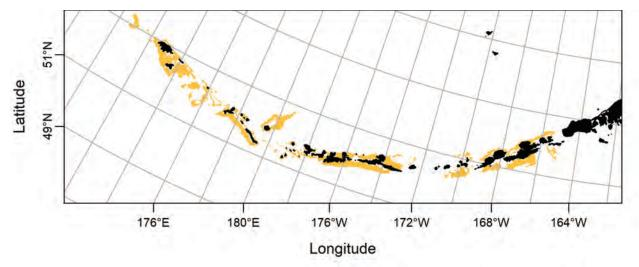


Figure E-191 EFH area of AI adult rougheye rockfish, winter

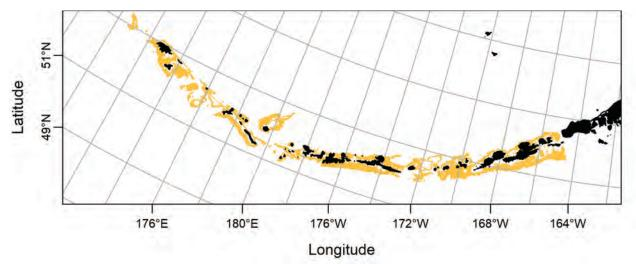


Figure E-192 EFH area of AI adult rougheye rockfish, spring

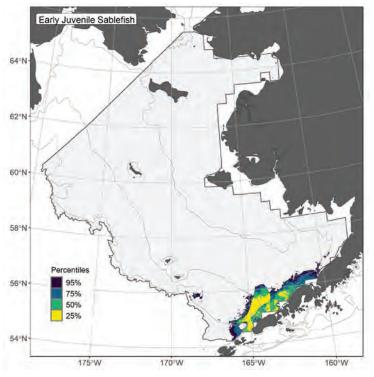


Figure E-193 EFH area of EBS settled early juvenile sablefish, summer

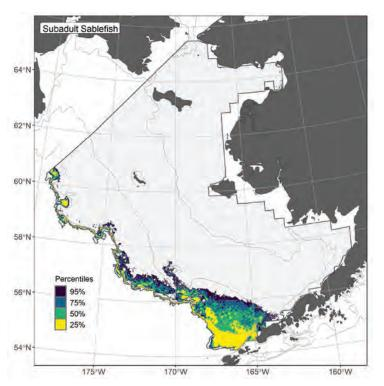


Figure E-194 EFH area of EBS subadult sablefish, summer

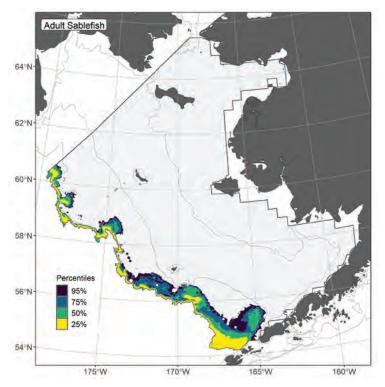


Figure E-195 EFH area of EBS adult sablefish, summer

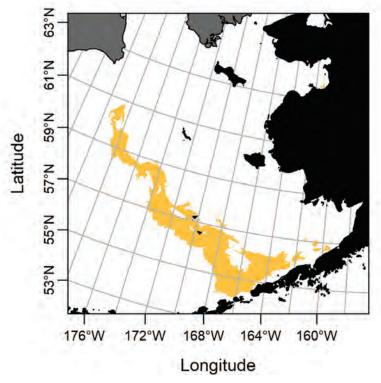


Figure E-196 EFH area of EBS adult sablefish, fall

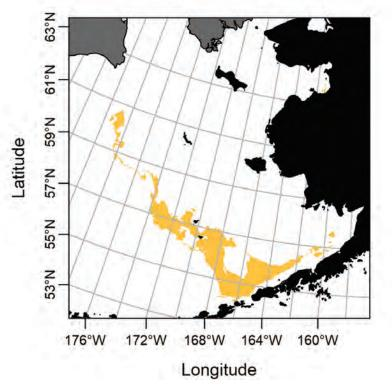


Figure E-197 EFH area of EBS adult sablefish, winter

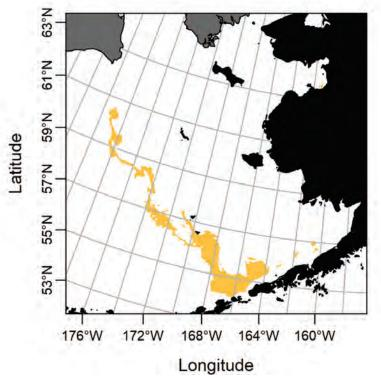


Figure E-198 EFH area of EBS adult sablefish, spring

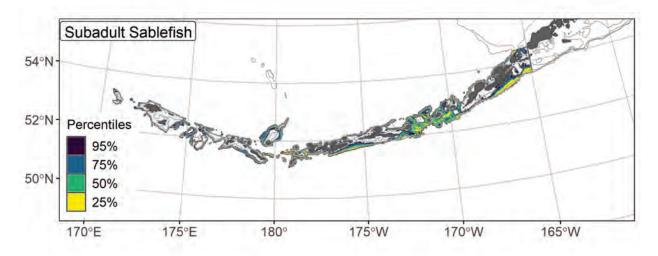


Figure E-199 EFH area of AI subadult sablefish, summer

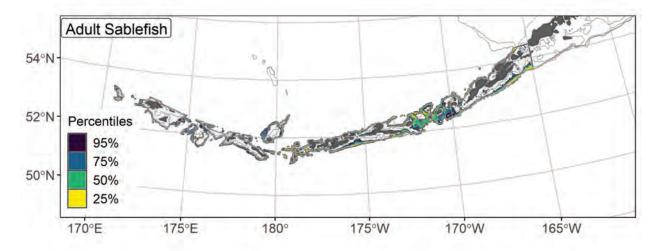


Figure E-200 EFH area of AI adult sablefish, summer

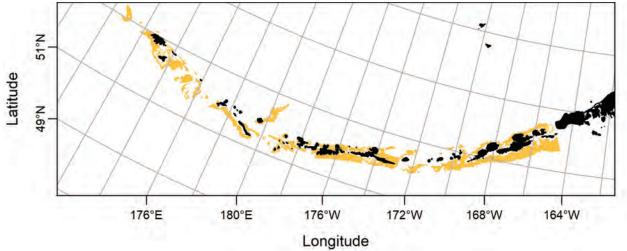


Figure E-201 EFH area of AI adult sablefish, fall

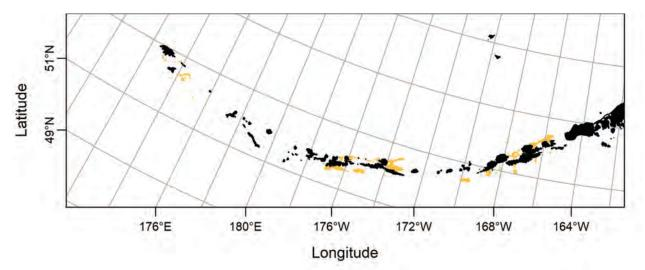


Figure E-202 EFH area of AI adult sablefish, winter

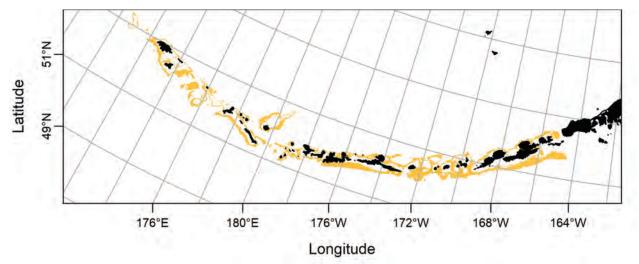


Figure E-203 EFH area of AI adult sablefish, spring

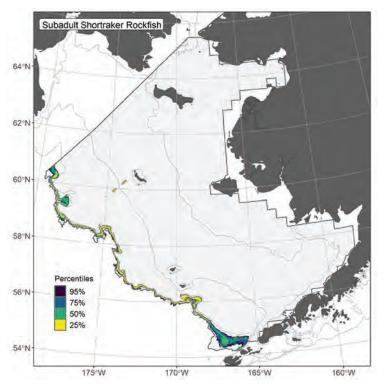


Figure E-204 EFH area of EBS subadult shortraker rockfish, summer

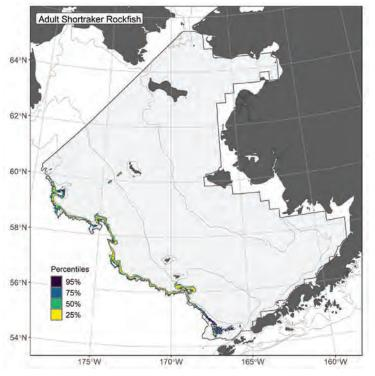


Figure E-205 EFH area of EBS adult shortraker rockfish, summer

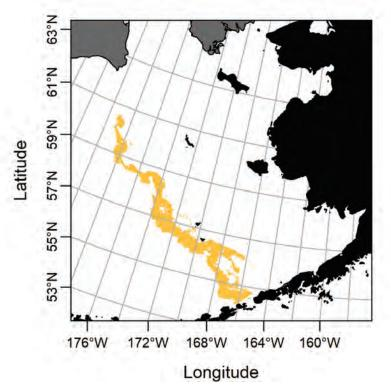


Figure E-206 EFH area of EBS adult shortraker rockfish, fall

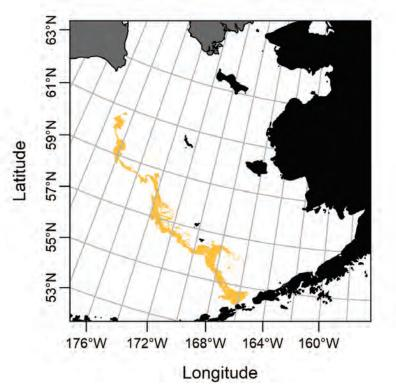


Figure E-207 EFH area of EBS adult shortraker rockfish, winter

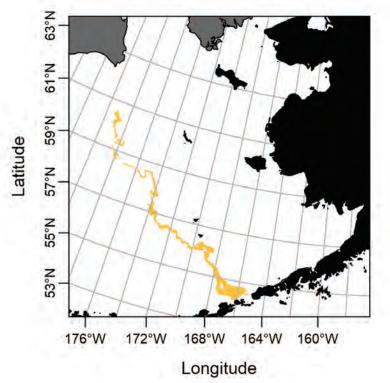


Figure E-208 EFH area of EBS adult shortraker rockfish, spring

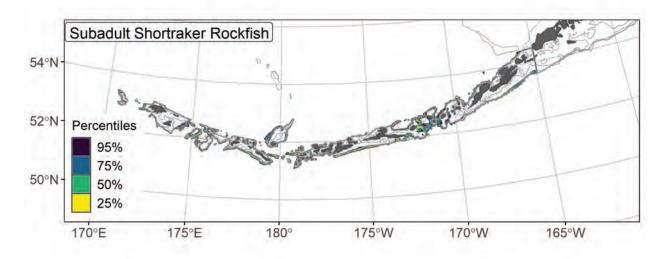


Figure E-209 EFH area of AI subadult shortraker rockfish, summer

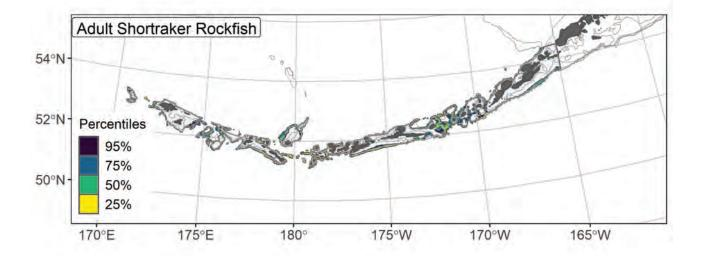


Figure E-210 EFH area of AI adult shortraker rockfish, summer

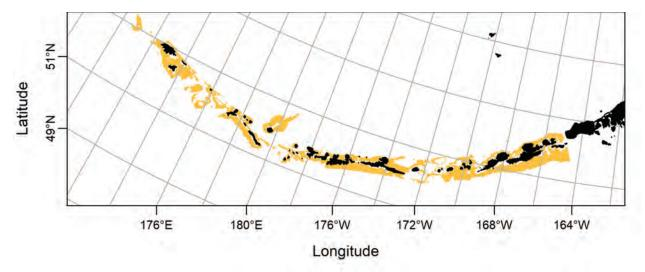


Figure E-211 EFH area of AI adult shortraker rockfish, fall

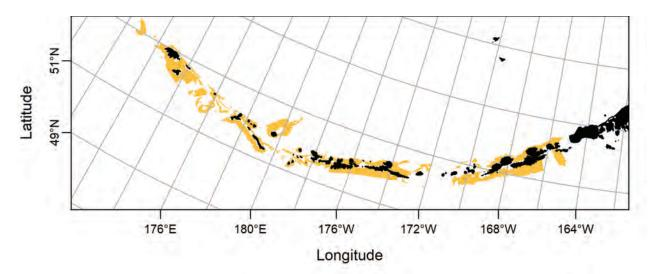


Figure E-212 EFH area of AI adult shortraker rockfish, winter

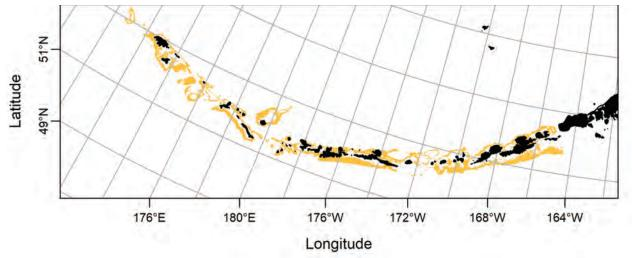


Figure E-213 EFH area of AI adult shortraker rockfish, spring

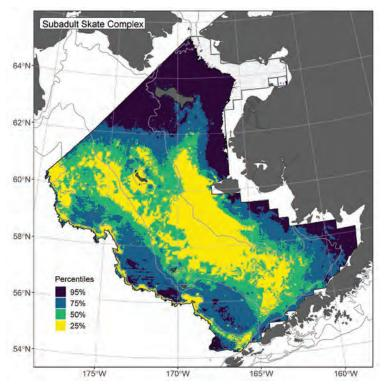


Figure E-214 EFH area of EBS subadult skate complex, summer

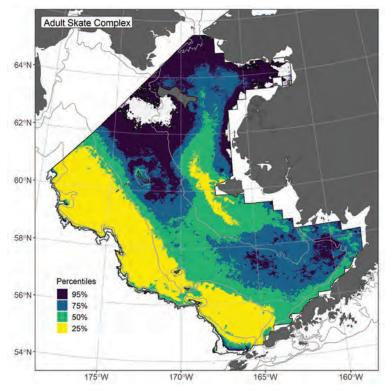


Figure E-215 EFH area of EBS adult skate complex, summer

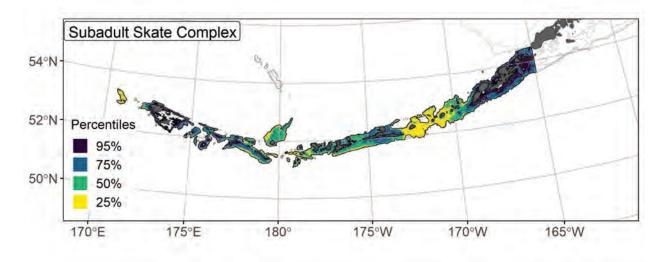


Figure E-216 EFH area of AI subadult skate complex, summer

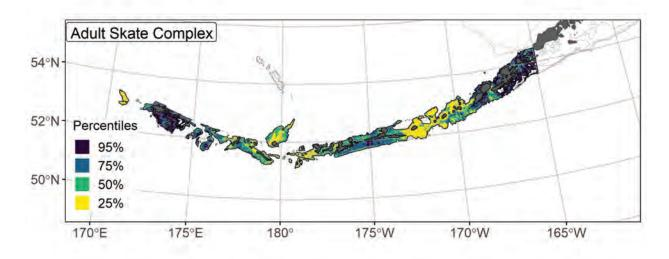


Figure E-217 EFH area of AI adult skate complex, summer

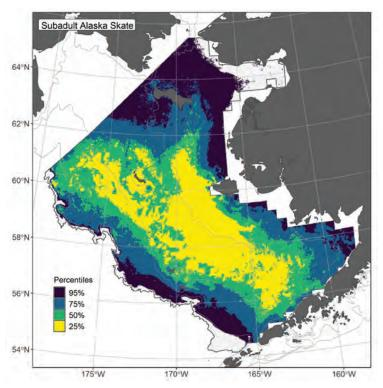


Figure E-218 EFH area of EBS subadult Alaska skate, summer

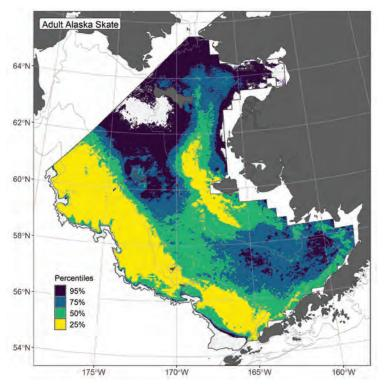


Figure E-219 EFH area of EBS adult Alaska skate, summer

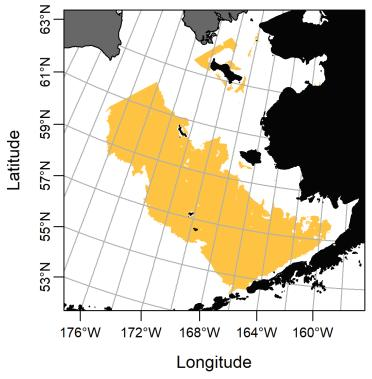


Figure E-220 EFH area of EBS adult Alaska skate, fall

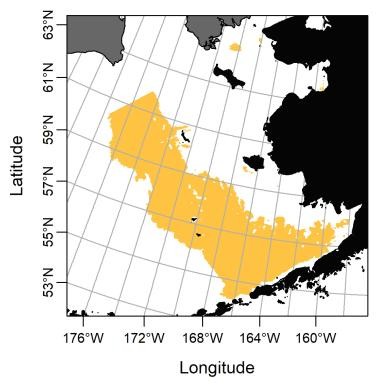


Figure E-221 EFH area of EBS adult Alaska skate, winter

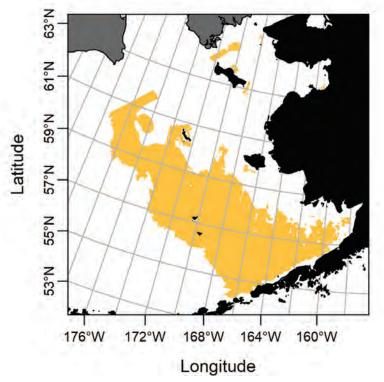


Figure E-222 EFH area of EBS adult Alaska skate, spring

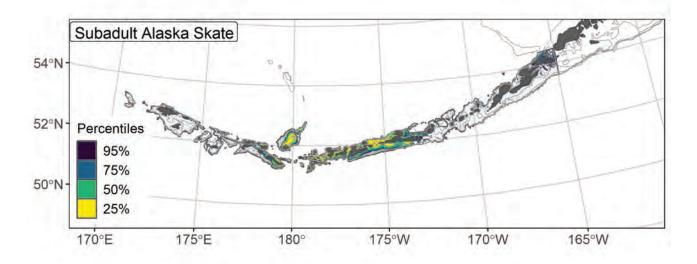


Figure E-223 EFH area of AI subadult Alaska skate, summer

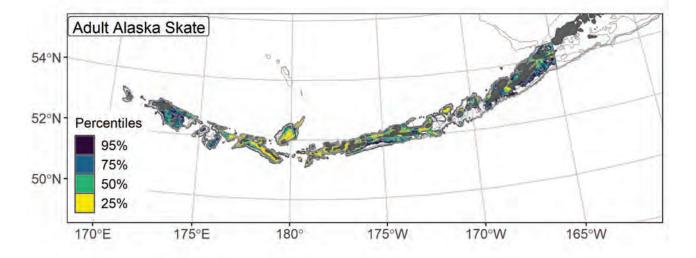


Figure E-224 EFH area of AI adult Alaska skate, summer

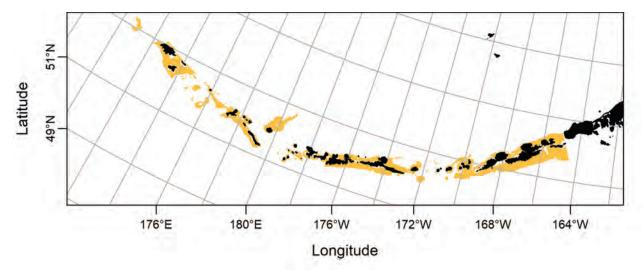


Figure E-225 EFH area of AI adult Alaska skate, fall

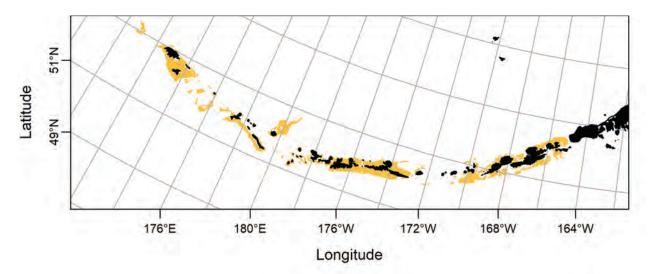


Figure E-226 EFH area of AI adult Alaska skate, winter

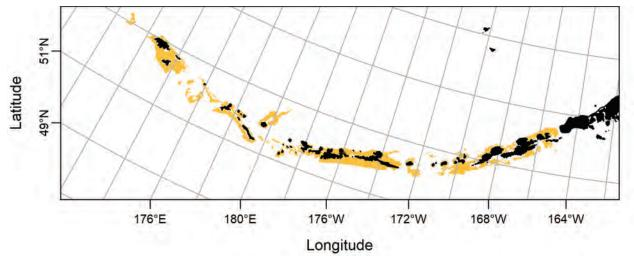


Figure E-227 EFH area of AI adult Alaska skate, spring

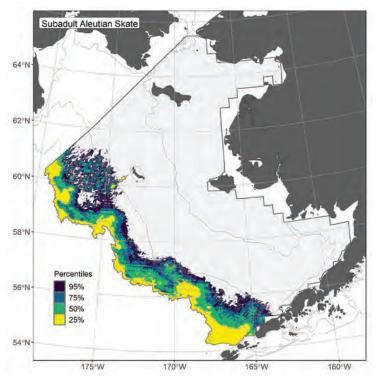


Figure E-228 EFH area of EBS subadult Aleutian skate, summer

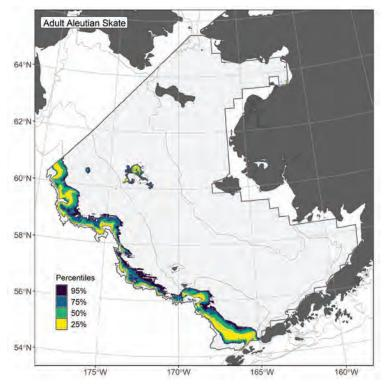


Figure E-229 EFH area of EBS adult Aleutian skate, summer

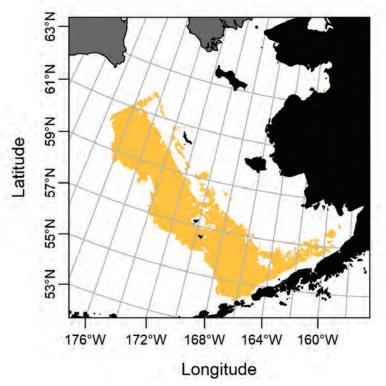


Figure E-230 EFH area of EBS adult Aleutian skate, fall

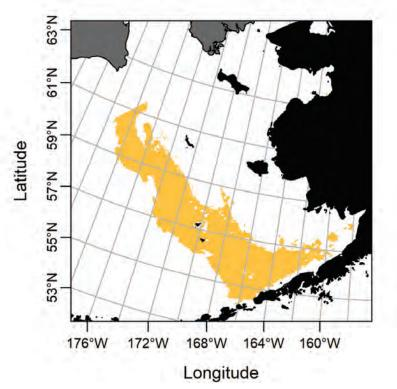


Figure E-231 EFH area of EBS adult Aleutian skate, winter

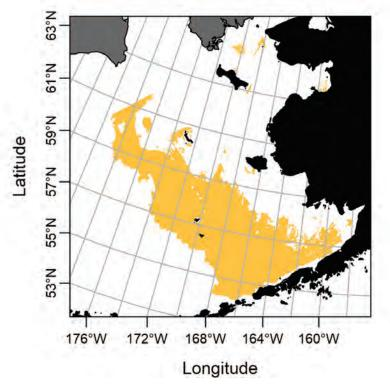


Figure E-232 EFH area of EBS adult Aleutian skate, spring

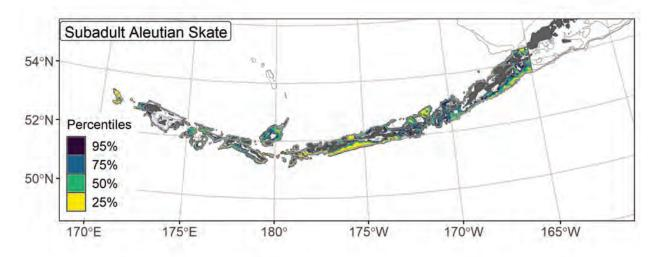


Figure E-233 EFH area of AI subadult Aleutian skate, summer

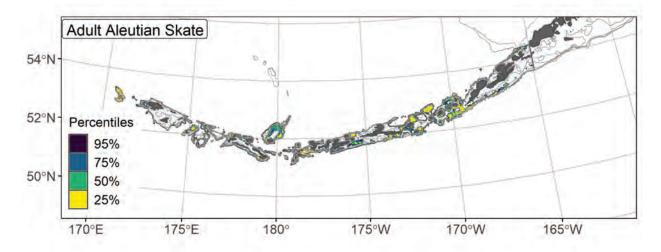


Figure E-234 EFH area of AI adult Aleutian skate, summer

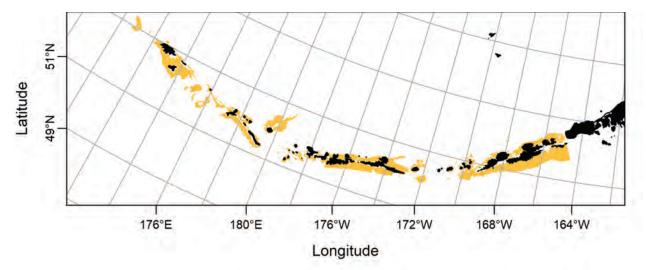


Figure E-235 EFH area of AI adult Aleutian skate, fall

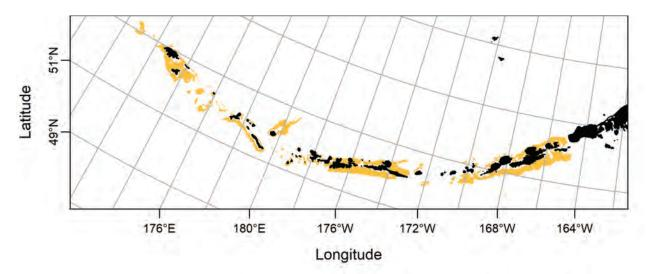


Figure E-236 EFH area of AI adult Aleutian skate, winter

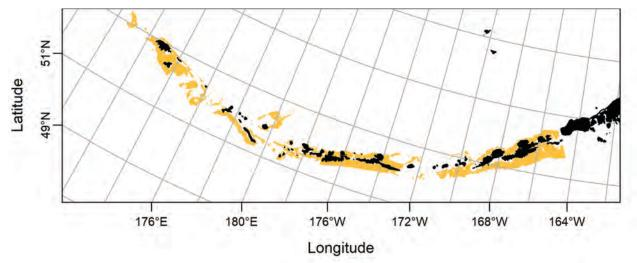


Figure E-237 EFH area of AI adult Aleutian skate, spring

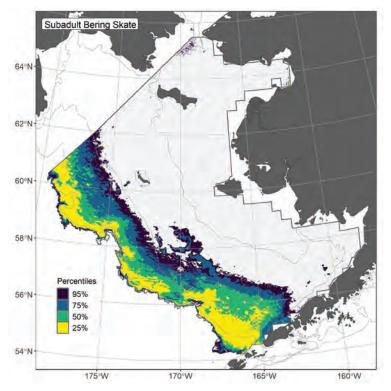


Figure E-238 EFH area of EBS subadult Bering skate, summer

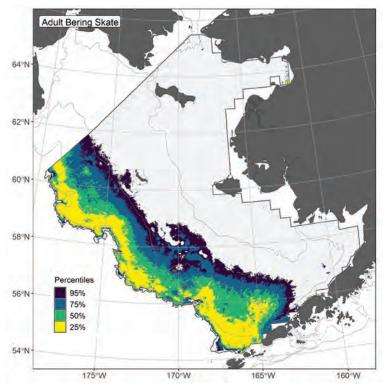


Figure E-239 EFH area of EBS adult Bering skate, summer

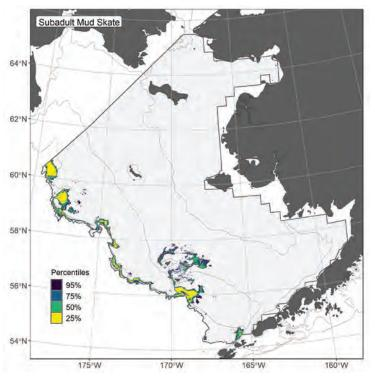


Figure E-240 EFH area of EBS subadult mud skate, summer

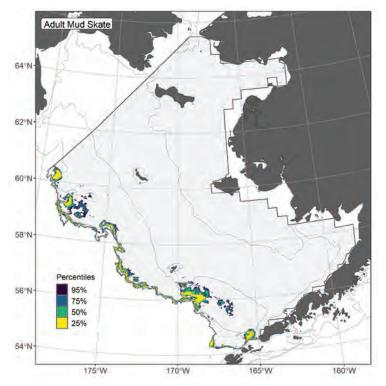


Figure E-241 EFH area of EBS adult mud skate, summer

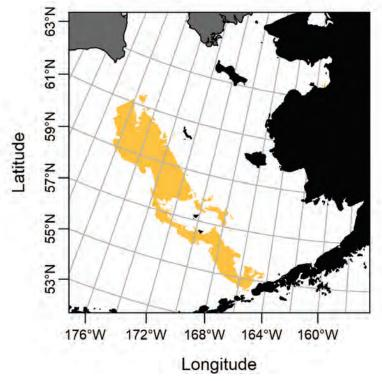


Figure E-242 EFH area of EBS adult mud skate, fall

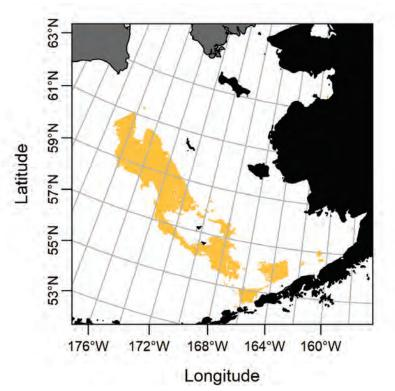


Figure E-243 EFH area of EBS adult mud skate, winter

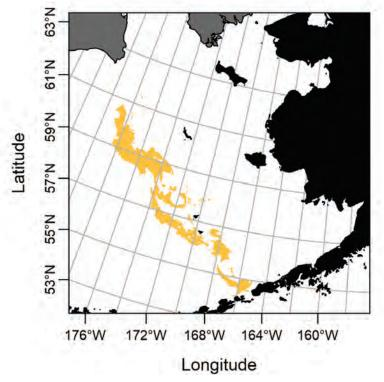


Figure E-244 EFH area of EBS adult mud skate, spring

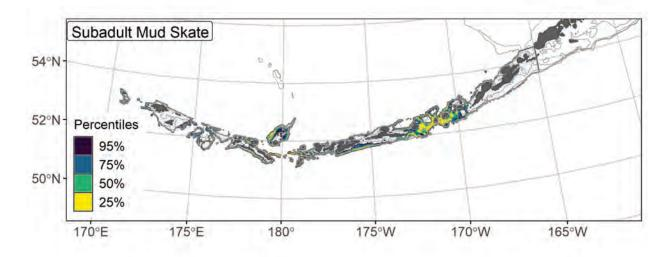


Figure E-245 EFH area of AI subadult mud skate, summer

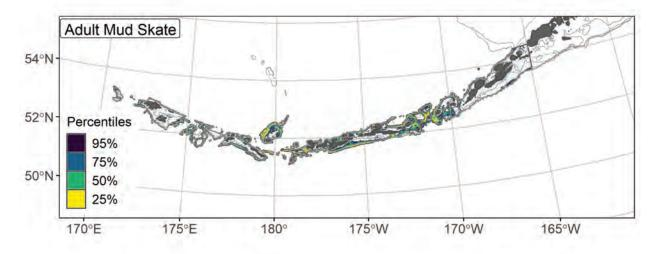


Figure E-246 EFH area of AI adult mud skate, summer

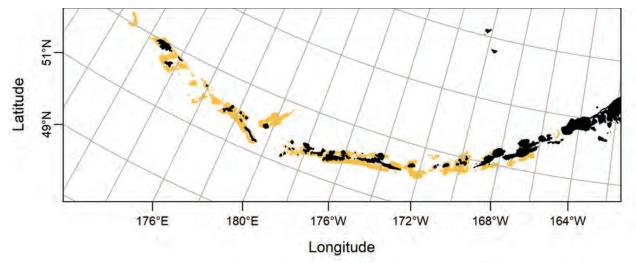


Figure E-247 EFH area of AI adult mud skate, fall

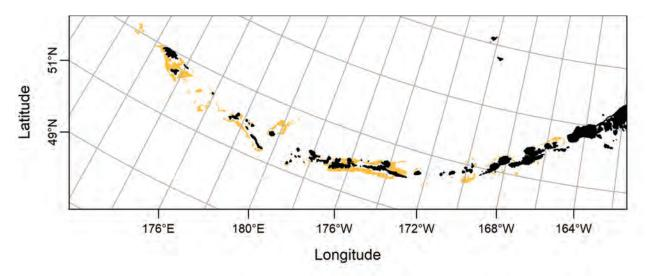


Figure E-248 EFH area of AI adult mud skate, winter

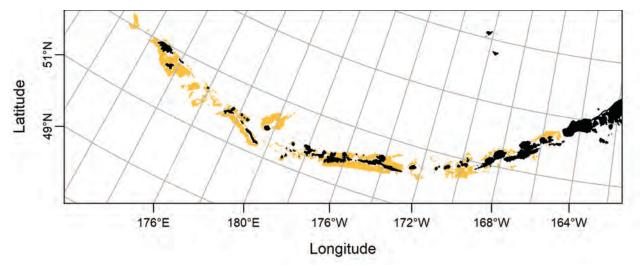


Figure E-249 EFH area of AI adult mud skate, spring

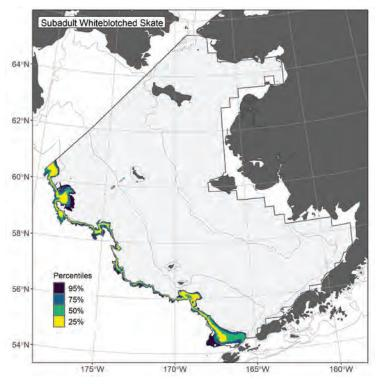


Figure E-250 EFH area of EBS subadult whiteblotched skate, summer

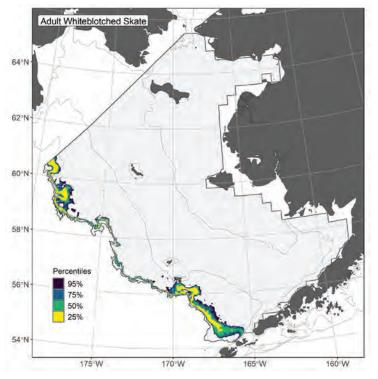


Figure E-251 EFH area of EBS adult whiteblotched skate, summer

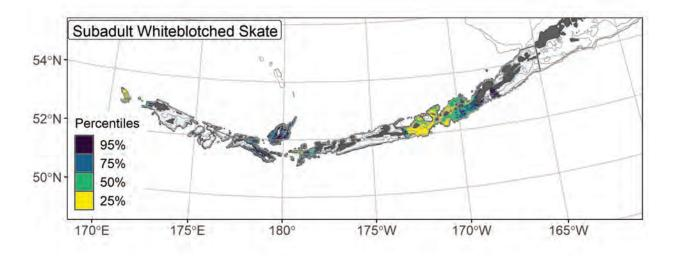


Figure E-252 EFH area of AI subadult whiteblotched skate, summer

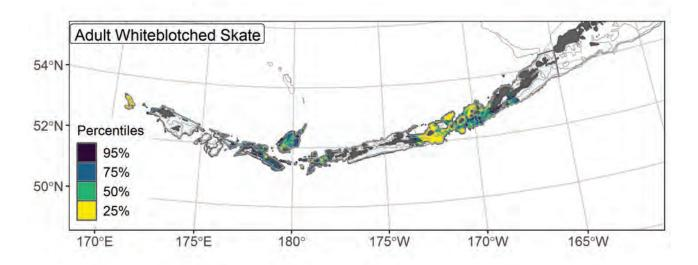


Figure E-253 EFH area of AI adult whiteblotched skate, summer

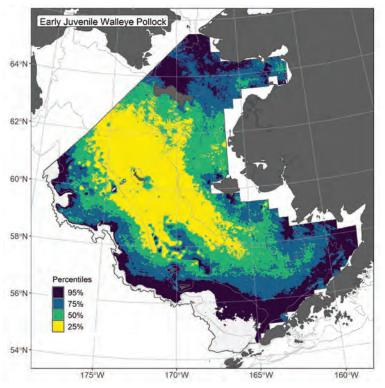


Figure E-254 EFH of EBS settled early juvenile walleye pollock, summer

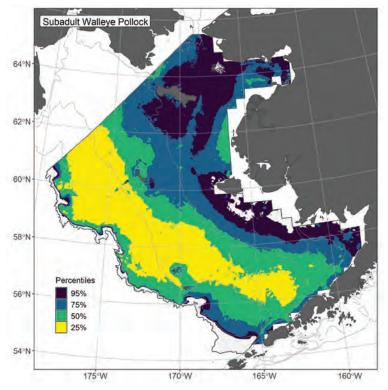


Figure E-255 EFH area of EBS subadult walleye pollock, summer

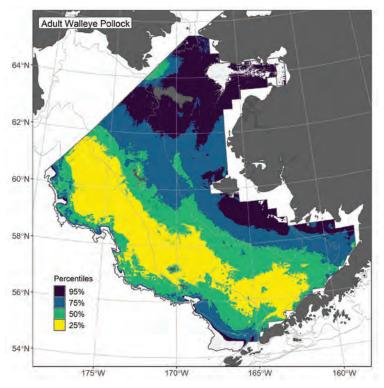


Figure E-256 EFH area of EBS adult walleye pollock, summer

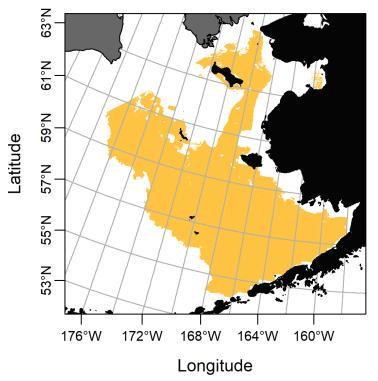


Figure E-257 EFH area of EBS walleye pollock eggs, summer

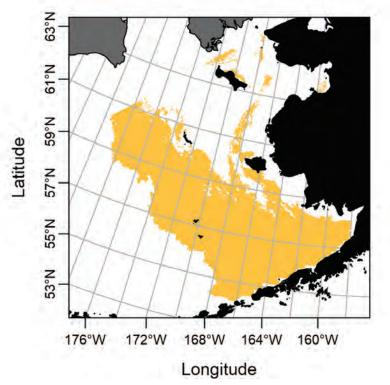
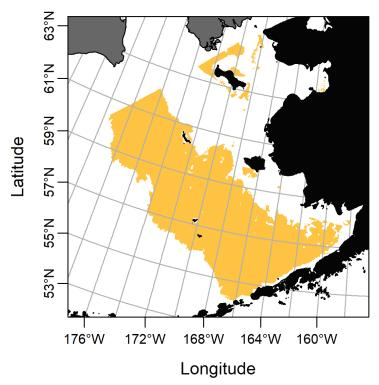


Figure E-258 EFH area of EBS larvae walleye pollock larvae, summer





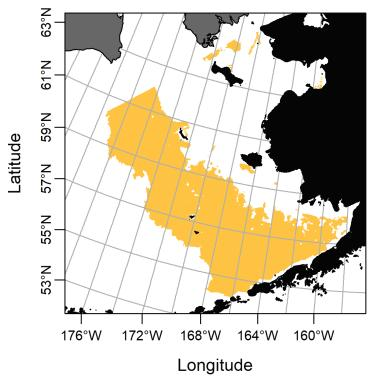


Figure E-260 EFH area of EBS adult walleye pollock, winter

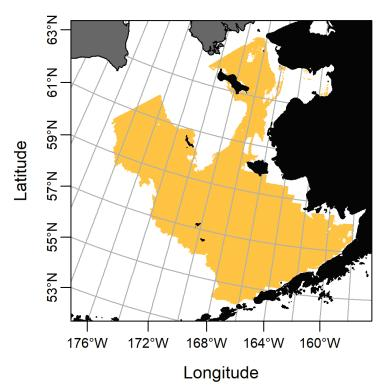


Figure E-261 EFH area of EBS adult walleye pollock, spring

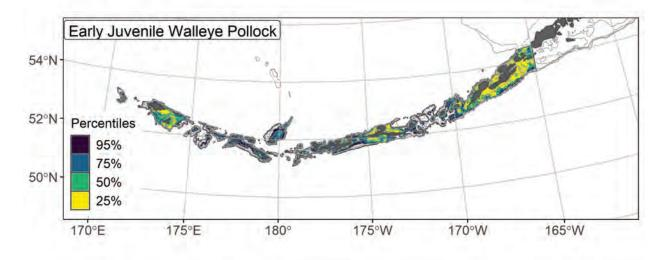


Figure E-262 EFH area of AI settled early juvenile walleye pollock, summer

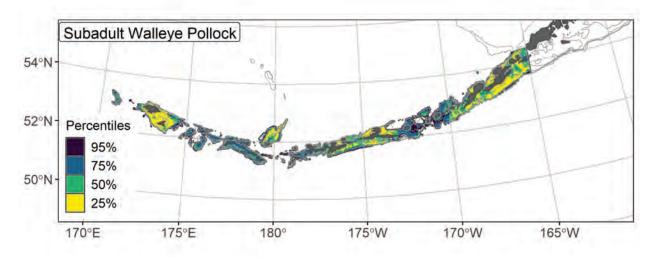


Figure E-263 EFH area of AI subadult walleye pollock, summer

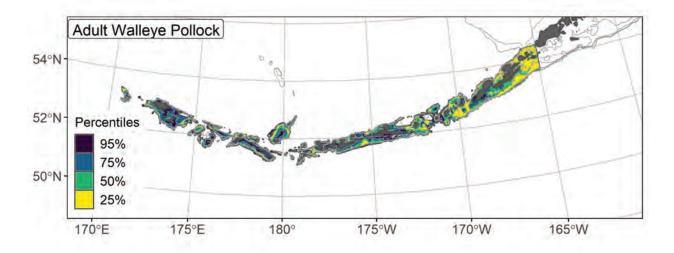


Figure E-264 EFH area of AI adult walleye pollock, summer

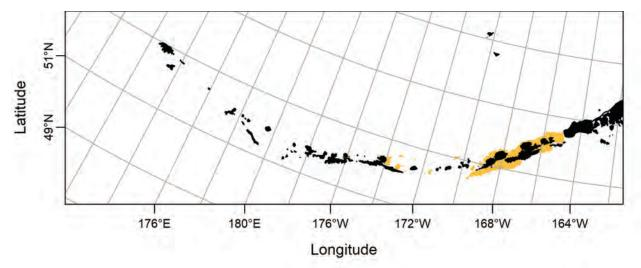


Figure E-265 EFH area of AI walleye pollock eggs, summer

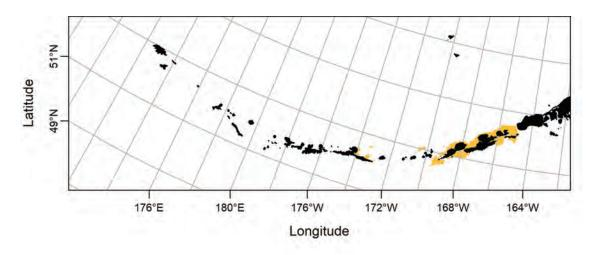


Figure E-266 EFH of AI walleye pollock larvae, summer

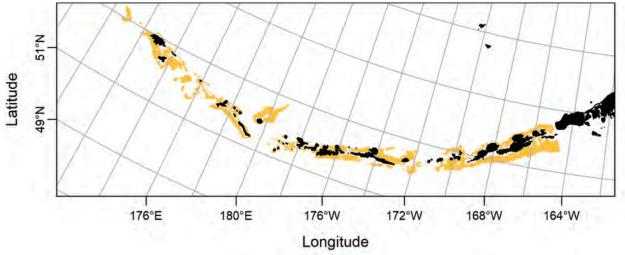


Figure E-267 EFH area of AI adult walleye pollock, fall

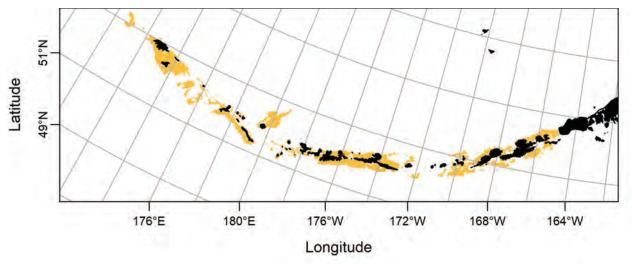


Figure E-268 EFH area of AI adult walleye pollock, winter

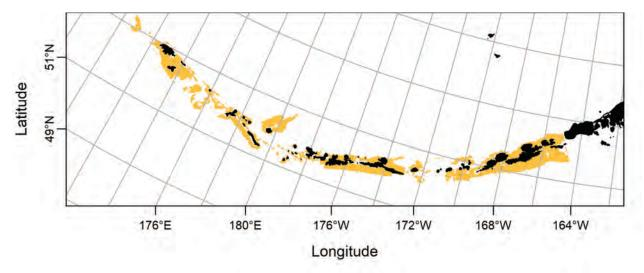


Figure E-269 EFH area of AI adult walleye pollock, spring

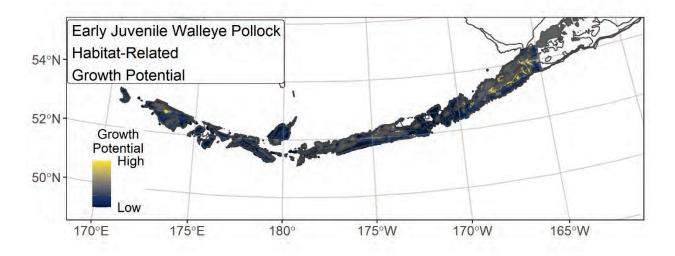


Figure E-270 EFH area of AI settled early juvenile walleye pollock, habitat-related growth potential, summer

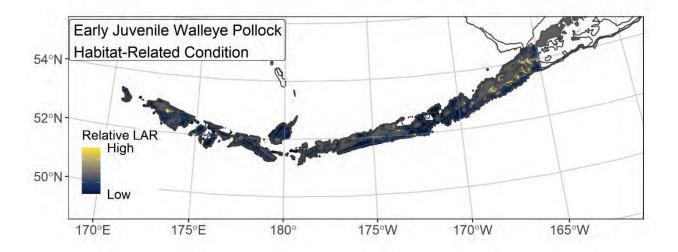


Figure E-271 EFH area of AI settled early juvenile walleye pollock, habitat-related condition, summer

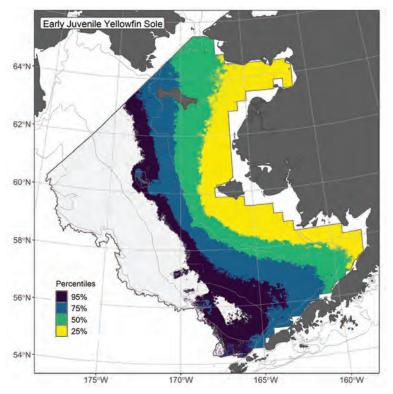


Figure E-272 EFH area of EBS settled early juvenile yellowfin sole, summer

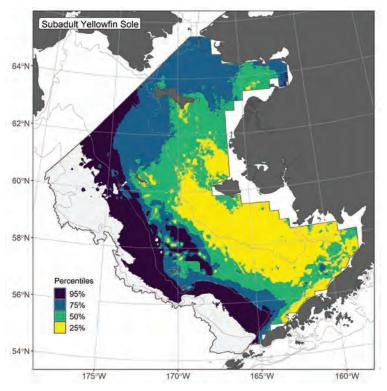


Figure E-273 EFH area of EBS subadult yellowfin sole, summer

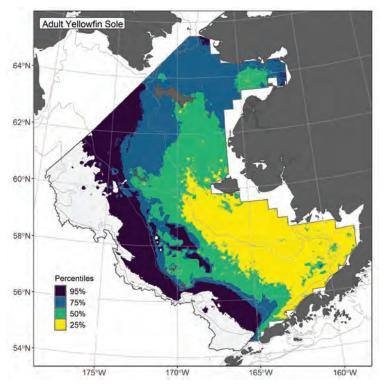


Figure E-274 EFH area of EBS adult yellowfin sole, summer

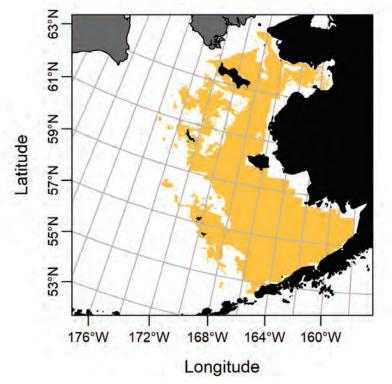


Figure E-275 EFH area of EBS yellowfin sole eggs, summer

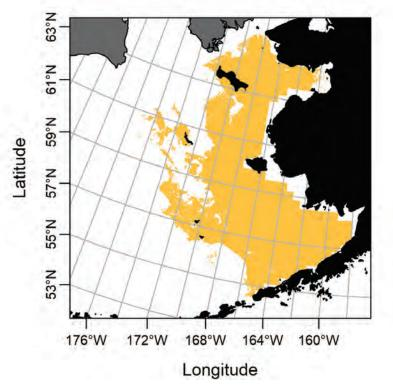


Figure E-276 EFH area of EBS yellowfin sole larvae, summer

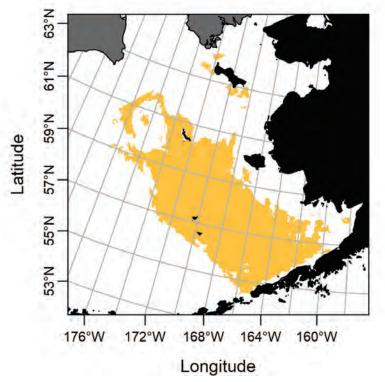


Figure E-277 EFH area of EBS adult yellowfin sole, fall

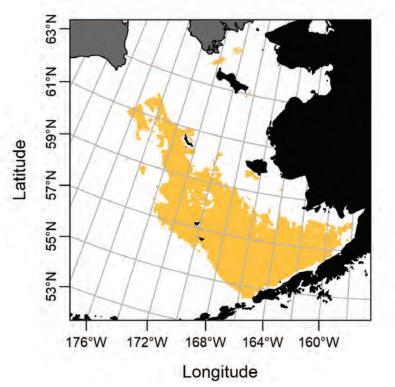


Figure E-278 EFH area of EBS adult yellowfin sole, winter

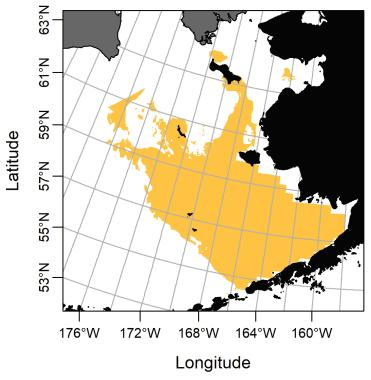


Figure E-279 EFH area of EBS adult yellowfin sole, spring

E.4 References

- Harris, J., E. A. Laman, J. L. Pirtle, M. C. Siple, C. N. Rooper, T. P. Hurst, and C. L. Conrath. 2022. Advancing model-based essential fish habitat descriptions for North Pacific species in the Aleutian Islands. U.S. Dep. Commer., NOAA Tech. Memo. NMFS-AFSC-458, 406 p. https://doi.org/10.25923/ffnc-cg42
- Laman, E. A., J. L. Pirtle, J. Harris, M. C. Siple, C. N. Rooper, T. P. Hurst, and C. L. Conrath. 2022. Advancing model-based essential fish habitat descriptions for North Pacific species in the Bering Sea. U.S. Dep. Commer., NOAA Tech. Memo. NMFS-AFSC-459, 538 p. https://doi.org/10.25923/y5gc-nk42

Appendix F Adverse Effects on Essential Fish Habitat

F.1 Fishing Effects on Essential Fish Habitat

F.1.1 Overview

This appendix addresses the requirement in Essential Fish Habitat (EFH) regulations (50 Code of Federal Regulations [CFR] 600.815(a)(2)(i)) that each FMP must contain an evaluation of the potential adverse effects of all regulated fishing activities on EFH. This evaluation should consider the effects of each fishing activity on each type of habitat found within EFH. FMPs must describe each fishing activity, review and discuss all available relevant information (such as information regarding the intensity, extent, and frequency of any adverse effect on EFH; the type of habitat within EFH that may be affected adversely; and the habitat functions that may be disturbed), and provide conclusions regarding whether and how each fishing activity adversely affects EFH.

The EFH regulations base the evaluation of the adverse effects of fishing on EFH on a 'more than minimal and not temporary' standard (50 CFR 600.815). Fishing operations may change the abundance or availability of certain habitat features (e.g., the presence of living or non-living habitat structures) used by managed fish species to accomplish spawning, breeding, feeding, and growth to maturity. The outcome of these changes depends on the characteristics of the fishing activities, the habitat, fish use of the habitat, and fish population dynamics. The duration and degree of fishing effects on habitat features depend on the intensity of fishing, the distribution of fishing with different gears across habitats, and the sensitivity and recovery rates of habitat features. The fishing effects model developed for this evaluation takes all of those variables into consideration (Smeltz et al. 2019).

F.1.2 Evaluation of fishing effects on EFH

The fishing effects (FE) model was developed by the NMFS Alaska Regional Office – HCD and scientists at Alaska Pacific University for the 2017 EFH 5-year Review. Updates and corrections to the model were made in 2022. The full FE model description can be found in the technical memorandum 2022 Evaluation of Fishing Effects on Essential Fish Habitat (Zaleski et al. 2023). The technical memorandum also includes the full process for estimating habitat disturbance within the core EFH areas (upper 50th percentile of EFH) modeled for each species or species complex within this FMP and the result of those estimates.

The full evaluation of the estimated fishing effects on species' core EFH areas are in the FE Report (Zaleski et al. 2023). It includes a description of the stock assessment author review process, whereby stock authors were provided with the FE model output and requested to quantitatively or qualitatively evaluate if the estimated habitat disturbance was adversely affecting EFH more than minimally and not temporarily. The FE Report includes each stock author's evaluations in Appendix 5. For the BSAI groundfish species or species complexes, 15 had estimates of habitat disturbance $\geq 10\%$ of their core EFH area. No stock authors concluded that fishing effects were more than minimal and not temporary for their species or recommended to elevate their species to the Council for possible mitigation to reduce fishing effects to EFH.

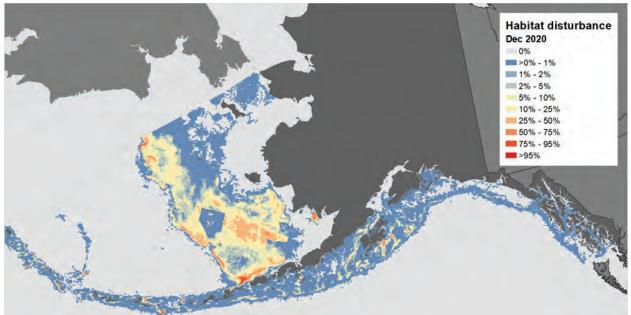


Figure F-1 Eastern Bering Sea cumulative percentage habitat disturbed. All gears combined.



Figure F-2 Aleutian Islands cumulative percentage habitat disturbed. All gears combined.

F.2 Non-fishing Activities that may Adversely Affect Essential Fish Habitat

The waters, substrates, and ecosystem processes that support EFH and sustainable fisheries are susceptible to a wide array of human activities and climate-related influences unrelated to the act of fishing. These activities range from easily identified, point source discharges in watersheds or nearshore coastal zones to less visible influences of changing ocean conditions, and increased variability in regional temperature or weather patterns. Broad categories of such activities include mining, dredging, fill, impoundments, water diversions, thermal additions, point source and nonpoint source pollution, sedimentation, introduction of invasive species, and the conversion of aquatic habitat that may eliminate, diminish, or disrupt the functions of EFH. For Alaska, non-fishing impacts are reviewed in the Non-Fishing Impacts Report, which NMFS updates during an EFH 5-year Review.

F.1.1 Non-Fishing Impacts and EFH 5-year review from 2018-2023

The most recent report, *Impacts to Essential Fish Habitat from Non-Fishing Activities in Alaska* (Limpinsel et al. 2023), presents a brief history of the Magnuson-Stevens Act and the language, provisions, and purpose supporting conservation of EFH. The report emphasizes the growing importance and implementation of Ecosystem Based Fisheries Management. This iteration recognizes climate change as an anthropogenic threat influencing EFH. Chapter 2 provides a discussion on how greenhouse gas emissions are warming the Arctic and influencing the atmosphere, ocean, and fisheries across Alaska.

Chapters 3, 4 and 5 of this report address watersheds, estuaries and nearshore zones, and offshore zones, starting by highlighting the more commonly recognized physical, chemical, and biological processes that make each zone distinct. Each chapter discusses ecosystem processes, EFH attributes, sources of anthropogenic impacts that could compromise EFH, and proposes conservation recommendations to reduce the severity of those impacts. This report reflects the best available science.

F.1.1 Regulatory Alignment

The purpose of this report is to assist in the identification of activities that may adversely impact EFH and provide general EFH conservation recommendations to avoid or minimize adverse impacts. Section 305(b) of the Magnuson-Stevens Act requires Federal agencies to consult with NMFS on any action that they authorize, fund, or undertake, or propose to authorize, fund, or undertake, that may adversely affect EFH. Each Council shall comment on and make recommendations to the Secretary of Commerce, through NMFS, and any Federal or State agency concerning any such activity that, in the view of the Council, is likely to substantially affect the habitat, including essential fish habitat, of an anadromous fishery resource under its authority. If NMFS or the Council determines that an action authorized, funded, or undertaken, or proposed to be authorized, funded, or undertaken, by any State or Federal agency would adversely affect any EFH, NMFS shall recommend to the agency measures that can be taken to conserve EFH. Within 30 days after receiving EFH conservation recommendations from NMFS, a Federal agency shall provide a detailed response in writing regarding the matter. If the response is inconsistent with NMFS's recommendations, the Federal agency shall explain its reasons for not following the recommendations.

EFH conservation recommendations are non-binding to Federal and state agencies. EFH consultations do not supersede regulations or jurisdictions of Federal or state agencies. NMFS has no authority to issue permits for projects or mandate measures to minimize impacts of non-fishing activities. Most non-fishing activities identified in this report are subject to numerous Federal, state, and local environmental laws and regulations designed to minimize and mitigate impacts to fish, wildlife and habitat.

F.2 Cumulative Effects of Fishing and Non-fishing Activities on EFH

This section summarizes the cumulative effects of fishing and non-fishing activities on EFH. Cumulative impacts analysis is Component 5 of the ten EFH components. The cumulative effects of fishing and non-fishing activities on EFH were considered in the 2005 EFH EIS, but insufficient information existed to accurately assess how the cumulative effects of fishing and non-fishing activities influence ecosystem processes and EFH. The 2017 5-year Review reevaluated potential impacts of fishing and non-fishing activities on EFH using recent technologies and literature, and the current understanding of marine and freshwater fisheries science, ecosystem processes, and population dynamics (Simpson et al. 2017). Cumulative impacts analysis was not a component of focus for the 2023 EFH 5-year Review. The 2017 evaluation is summarized below and includes updated references for the new reports.

Historical fishing practices may have had effects on EFH that have led to declining trends in some of the criteria examined in the EFH EIS (see Table 4.4-1 in NMFS 2005). For fishing impacts to EFH, the FE model calculates habitat disturbance at a monthly time step since 2003 and incorporates susceptibility and recovery dynamics, allowing for an assessment of cumulative effects from fishing activities. During the 2017 EFH 5-year Review, the effects of fishing activities on EFH were considered as minimal and temporary or unknown. This conclusion is similar to the 2022 evaluations (Zaleski et al. 2023).

The cumulative effects from multiple non-fishing anthropogenic sources are increasingly recognized as having synergistic effects that may degrade EFH and associated ecosystem processes that support sustainable fisheries. Non-fishing activities may have potential long term cumulative impacts due to the long term additive and chronic nature of the activities combined with climate change (Limpinsel et al. 2023). However, the magnitude of the effects of non-fishing activities cannot currently be quantified with available information. NMFS does not have regulatory authority over non-fishing activities, but frequently provides recommendations to other agencies to avoid, minimize, or otherwise mitigate the effects of these activities.

Fishing and each activity identified in the analysis of non-fishing activities may or may not significantly affect the function of EFH. The synergistic effect of the combination of all of these activities is also cause for concern. Unfortunately, available information is not sufficient to assess how the cumulative effects of fishing and non-fishing activities influence the function of EFH on an ecosystem or watershed scale. The magnitude of the combined effect of all of these activities cannot be quantified, so the 2017 EFH 5-year Review concluded that the cumulative level of concern is unknown.

F.3 Appendix F References

- Limpinsel, D., S. McDermott, C. Felkley, E. Ammann, S. Coxe, G.A. Harrington, S. Kelly, J.L. Pirtle, L. Shaw, and M. Zaleski. 2023. Impacts to Essential Fish Habitat from Non-Fishing Activities in Alaska: EFH 5-year review from 2018-2023. National Marine Fisheries Service, Alaska Region, Juneau, Alaska. U.S. Dep. Commerce, NOAA Tech. Memo. NMFS-F/AKR-30, 26 p. https://doi: 10.25923/9z4h-n860
- National Marine Fisheries Service (NMFS). 2005. Final Environmental Impact Statement for Essential Fish Habitat Identification and Conservation in Alaska. March 2005. NMFS PO Box 21668, Juneau, AK 99801
- Simpson, S. C., Eagleton, M. P., Olson, J. V., Harrington, G. A., and Kelly, S. R. 2017. Final Essential Fish Habitat (EFH) 5-year Review, Summary Report: 2010 through 2015. U.S. Dep. Commer., NOAA Tech Memo. NMFS-F/AKR-15, 118 p. https://doi.org/10.7289/V5/TM-F/AKR-15
- Smeltz, T.S., Harris, B., Olson, J., and Sethi, S. 2019. A seascape-scale habitat model to support management of fishing impacts on benthic ecosystems. Canadian Journal of Fisheries and Aquatic Sciences, 2019, 76(10): 1836-1844, https://doi.org/10.1139/cjfas-2018-0243
- Zaleski, M., T. S. Smetlz, S. Rheinsmith, J. L. Pirtle, and G. Harrington. 2023. 2022 Evaluation of Fishing Effects on Essential Fish Habitat. NOAA Technical Memorandum NMFS-F/AKR-29, 208 p. https://doi.org/10.25923/c2gh-0w03

Appendix H Research Needs

H.4 Essential Fish Habitat Research and Information Needs

One of the required components of the EFH provisions of each FMP is to include research and information needs. Each FMP should contain recommendations for research efforts that the Councils and NMFS view as necessary to improve upon the description and identification of EFH, the identification of threats to EFH from fishing and other activities, and the development of conservation and enhancement measures for EFH.

H.4.1 Alaska EFH Research Plan

A new Alaska EFH Research Plan that revises and supersedes earlier plans will guide research to support the next EFH 5-year Review and other fishery management information needs where advancements in habitat science are helpful (Pirtle et al. 2023). The Alaska EFH Research Plans have included five long term research goals that remain consistent with minor, meaningful updates since 2005. EFH research recommendations were informed during the 2023 EFH 5-year Review by contributing researchers, stock assessment scientists, and Council advisory bodies. These recommendations were summarized as three objectives for the new Alaska EFH Research Plan.

In addition, as part of the 2023 EFH 5-year Review, each stock assessment author provided a stockspecific evaluation of EFH research needs. Table 1 identifies these needs by species. These research needs also contributed to the research objectives in the revised Alaska EFH Research Plan. These long term research goals, timely objectives, and species specific recommendations are informative as updates to the EFH research recommendations in the BSAI Groundfish FMP.

H.4.2 EFH Research Recommendations

Five long-term research goals have been included in Alaska EFH Research Plans since 2005 (e.g., Sigler et al. 2017, Pirtle et al. 2023)—

- 1. Characterize habitat utilization and productivity at regional scales;
- 2. Assess sensitivity, impact, and recovery of disturbed benthic habitat;
- 3. Improve modeling and validation of human impacts on marine habitat;
- 4. Improve information regarding habitat and seafloor characteristics; and
- 5. Assess coastal and marine habitats facing human development.

These goals represent the need to understand habitat characteristics and their influence on observed habitat utilization and productivity for fishes and invertebrates. These goals also emphasize the importance of understanding human impacts on habitat (e.g., fishing, coastal development, and ongoing climate change), how these impacts in turn affect habitat utilization and productivity, and assessing the consequences of these impacts at regional scales.

To achieve these goals the complementary role and equal importance of targeted field and laboratory experiments, long-term monitoring, and analytical work should be emphasized to model and map the progressive levels of EFH information (EFH component 1) and impacts at a regional scale (EFH components 2, 4, and 5). In particular:

• Field and laboratory experiments are necessary to understand ecological mechanisms that underlie habitat association, vital rates and productivity, and how human activities (including fishing, development, and climate change) cause changes in habitat conditions and resulting

utilization and productivity. In particular, understanding causality is not possible without experimental support. Understanding ecological mechanisms (i.e., causality) is also necessary to predict the likely impact of human impacts that have not previously been observed;

- Long-term monitoring is necessary to understand habitat utilization and productivity at regional scales;
- Analysis including statistical and mathematical modeling is needed to map the geographic distribution of the area of occupied habitat (EFH) for life stages of targeted FMP species and their prey and is also necessary to identify changes in habitat utilization likely resulting from human activities and climate change.

Without these three elements, applied habitat research cannot be successful.

In addition to the five long term research goals, three objectives are emphasized as important for research progress and preparation for future EFH 5-year Reviews and are described in the Alaska EFH Research Plan (Pirtle et al. 2023). These objectives were informed by recommendations from contributing researchers, stock assessment scientists, and Council advisory bodies during the 2023 EFH 5-year Review and are written with consideration of research needs across FMPs.

Objective 1: Improve EFH information for targeted species and life stages

The first objective seeks to improve EFH information for species and life stages that were identified as requiring further research during the 2023 EFH 5-year Review, as well as other targeted FMP species that were not updated in 2023 (i.e., salmon ocean life stages and scallops) under EFH component 1. Studies should focus on methods development with practical application to improve EFH information for a select set of species life stages, where the following pathways are recommended:

- 1. Additional field data: Collecting and incorporating additional field data in the models used to identify and describe EFH, beyond the large-mesh bottom trawl summer survey data that were used primarily during the 2017 and 2023 EFH 5-year Reviews. The importance of including alternative gear types to the extent practicable is emphasized, including longlines, pots, small-mesh and pelagic trawls, focusing on under-sampled life stages and habitats. The application of alternative data sources such as predator stomach contents and fishery-dependent catch and effort data is also encouraged. Sampling may also be used to improve understanding of seasonal variation in habitat use. This will presumably involve measuring (via paired experiments) or estimating a fishing-power correction between multiple sampling gears. When analyzed properly, these additional data sources can provide complementary information to characterize habitat profiles for life stages of targeted FMP species.
- 2. **Demographic processes driving variation over time:** Research focused on identifying processes that drive shifts in habitat use and productivity is recommended. This may involve hindcasting and forecasting methods, including (but not limited to) fitting models with covariates that vary over time, conditioning predictions upon spatio-temporal residuals, incorporating information about trophic interactions, and separately analyzing numerical density and size information. This might also involve process research, e.g., incorporating information about individual movement from tags, behavioral and eco-physiological experiments, or other process research. This likely requires methodological development and testing and could be focused on a few case-study species or species' life stages that are likely to be shifting substantially, for consideration during the future 5-year Reviews.
- 3. **Improved methods to integrate both monitoring and process research:** Continued development of new analytical methods to integrate process research is recommended when identifying species habitat utilization, vital rates, and productivity. Analytical methods might include individual- and agent-based models (IBMs) that "scale up" laboratory measurements, particularly when IBM output is used as a covariate or otherwise combined with survey and other

species sampling information. This process research might include juvenile survival, growth, and movement experiments and habitat-specific observations. Ideally, these new methods would include process information and monitoring data simultaneously, rather than either a. seeking to validate an IBM via comparison with monitoring data without explicitly incorporating these data, or b. fitting to monitoring data without incorporating field or laboratory experimental data.

Objective 2: Improve fishing effects assessment

The second objective addresses the ongoing need to develop and improve methods to assess fishing impacts on habitat utilization and productivity (EFH component 2). Research pathways might include:

- 1. Advance methods to assess fishing impacts: It is often helpful to compare results from a variety of analytical methods and approaches. Advancing the existing Fishing Effects model (Smeltz et al. 2019) is recommended as well as developing new analytical approaches to address potential impacts of fishing to EFH.
- 2. **Cumulative effects:** Methods development is recommended to identify the cumulative effect of fishing and non-fishing human activities to EFH, including ongoing climate change (EFH component 5).

Objective 3: Improve understanding of nearshore habitat and forage species

The third objective acknowledges that additional research is needed regarding critical nearshore life stages and for the prey species that represent an important component of habitat suitability and EFH. Research may include the following pathways:

- 1. **Nearshore habitat:** Ongoing and expanded scientific efforts to understand habitat utilization and productivity into nearshore environments (EFH component 1). This nearshore habitat is critical for juvenile life stages of many targeted FMP species (e.g., Pacific cod, flatfishes, salmonids) and prey species (EFH component 7) and is also subject to substantial impacts from human development. Improved understanding of nearshore habitat is intended to support the EFH consultations that are done near areas with human development (urban areas as well as shipping activities) (EFH components 4 and 5). Understanding nearshore habitat may also support improved understanding of recruitment processes and population connectivity. Data are available in the Nearshore Fish Atlas of Alaska and ShoreZone, and analytical methods have already been demonstrated (e.g., Grüss et al. 2021), but there remains substantial work to scale these methods to more species and within geographic areas of specific interest.
- 2. **Prey species:** Increased efforts are recommended to understand habitat utilization and productivity for those species that represent the primary prey for targeted FMP species (EFH component 7). This can include pelagic forage fishes (e.g., herring, eulachon, sand lance, etc.), juvenile stages of numerically abundant species (e.g., pollock, Pacific cod, salmonids), as well as invertebrates (e.g., Euphausiids, snow crab). Improved understanding of habitat-specific densities (i.e., Level-2 EFH information) can then be used as a covariate for understanding habitat suitability for their predators (i.e., targeted FMP species).

As part of the 2023 EFH Review, each stock assessment author provided a stock-specific evaluation of EFH research needs. Table 1 identifies these needs by species and FMP. These research needs also contributed to the research objectives in the revised Alaska EFH Research Plan (Pirtle et al. 2023).

 Table 1. Stock assessment author research recommendations for Bering Sea/Aleutian Island groundfish species.

 These include focus areas of research and identify data sources for future EFH map iterations.

| Bering Sea / Aleutian Island Species | Research Notes from Stock Assessment Authors |
|--|--|
| arrowtooth flounder | Incorporate other data sources like longline survey and IPHC survey data to supplement the slope bottom trawl survey. When evaluating FE, referencing habitat specificity variables in the climate vulnerability assessment and the habitat assessment prioritization for Alaska stocks could allow for a more targeted approach. |
| Atka mackerel | Further stratification of data in time and space may allow for patterns to become apparent at local scales. |
| flathead sole- Bering flounder complex | Investigate impacts to the habitat/environment on early life history and recruitment distribution. |
| Greenland turbot | Incorporate AFSC longline survey data in addition to the bottom trawl survey data. They also suggested forming a small team to reevaluate life stage breaks and look at spatially varying growth differences. |
| Kamchatka flounder | Incorporate AFSC longline survey data in addition to the bottom trawl survey data. |
| northern rock sole | Northern rock sole have exhibited changes in growth over time, so length-based categories may need to be addressed. |
| northern rockfish | Continue research on observing and modeling stock densities in untrawlable grounds, particularly in the Aleutian Islands and Bering Sea slope. |
| other flatfish complex | Group life history stages by age rather than length where possible. |
| other rockfish complex | Incorporate AFSC longline survey data. |
| Pacific ocean perch | Continue research on observing and modeling stock densities in untrawlable grounds, particularly in the Aleutian Islands and Bering Sea slope. |
| rougheye/ blackspotted rockfish complex | Continue research on observing and modeling stock densities in untrawlable grounds, particularly in the Aleutian Islands and Bering Sea slope. |
| sablefish | Incorporate longline survey data in future EFH analyses. Gather more data on life history patterns and habitat utilization: spawning locations, larval dispersal, juvenile nursery areas, and/or ontogenetic movement patterns. Utilize FE model outputs for areas aside from the regional requirements. |
| shortraker rockfish | Incorporate other data sources like longline survey and IPHC survey data to supplement the slope bottom trawl survey. When evaluating FE, referencing habitat specificity variables in the climate vulnerability assessment and the habitat assessment prioritization for Alaska stocks could allow for a more targeted approach. |

H.4.3 References

- Grüss, A., J. L. Pirtle, J. T. Thorson, M. R. Lindeberg, A. D. Neff, S. G. Lewis, and T. E. Essington. 2021. Modeling nearshore fish habitats using Alaska as a regional case study. Fisheries Research 238: 105905 https://doi.org/10.1016/j.fishres.2021.105905
- Pirtle, J. L., J. T. Thorson, S. R. Bayer, T. P. Hurst, M. E. Matta, and M. C. Siple. 2023. Alaska Essential Fish Habitat Research Plan: A Research Plan for the National Marine Fisheries Service's Alaska Fisheries Science Center and Alaska Regional Office. U.S. Dep. Commer., NOAA Tech. Memo. NMFS-F/AKR-33, 17 p. https://doi.org/10.25923/sf79-ym32
- Sigler, M. F., M. P. Eagleton, T. E. Helser, J. V. Olson, J. L. Pirtle, C. N. Rooper, S. C. Simpson, and R. P. Stone. 2017. Alaska Essential Fish Habitat Research Plan: A research plan for the National Marine Fisheries Service's Alaska Fisheries Science Center and Alaska Regional Office. AFSC Processed Report 2015-05, 22 p. Alaska Fish. Sci. Cent., NOAA, Natl. Mar. Fish. Serv., 7600 Sand Point Way NE, Seattle WA 98115. https://apps-afsc.fisheries.noaa.gov/Publications/ProcRpt/PR2017-05.pdf
- Smeltz, T. S., B. Harris, J. Olson, and S. Sethi. 2019. A seascape-scale habitat model to support management of fishing impacts on benthic ecosystems. Canadian Journal of Fisheries and Aquatic Sciences 76(10): 1836-1844 https://doi.org/10.1139/cjfas-2018-0243