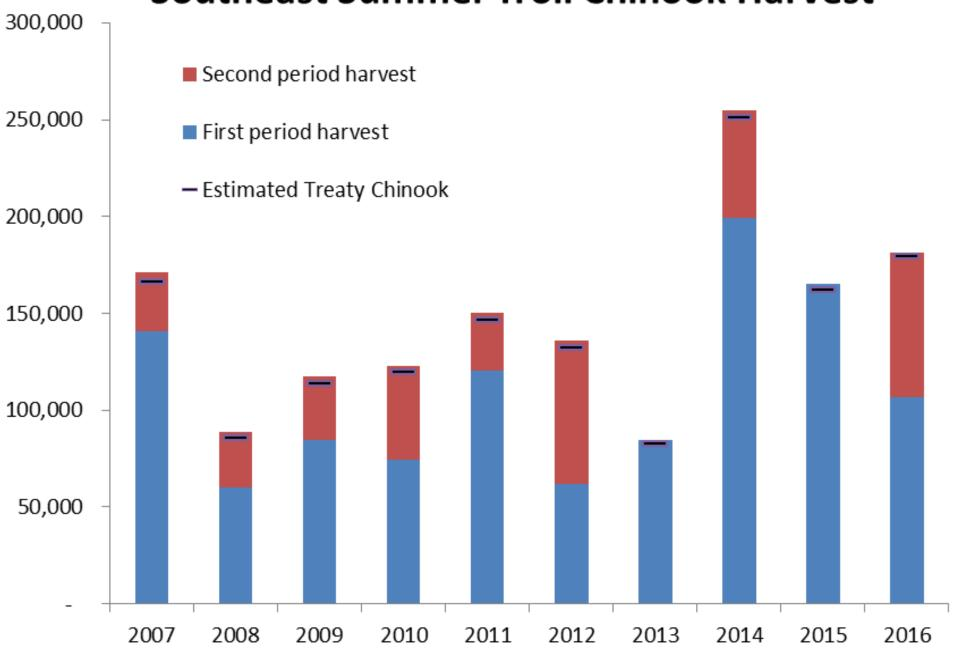
## ALASKA DEPARTMENT OF FISH AND GAME Report to the NPFMC Agenda Item B-3



### **Southeast Summer Troll Chinook Harvest**

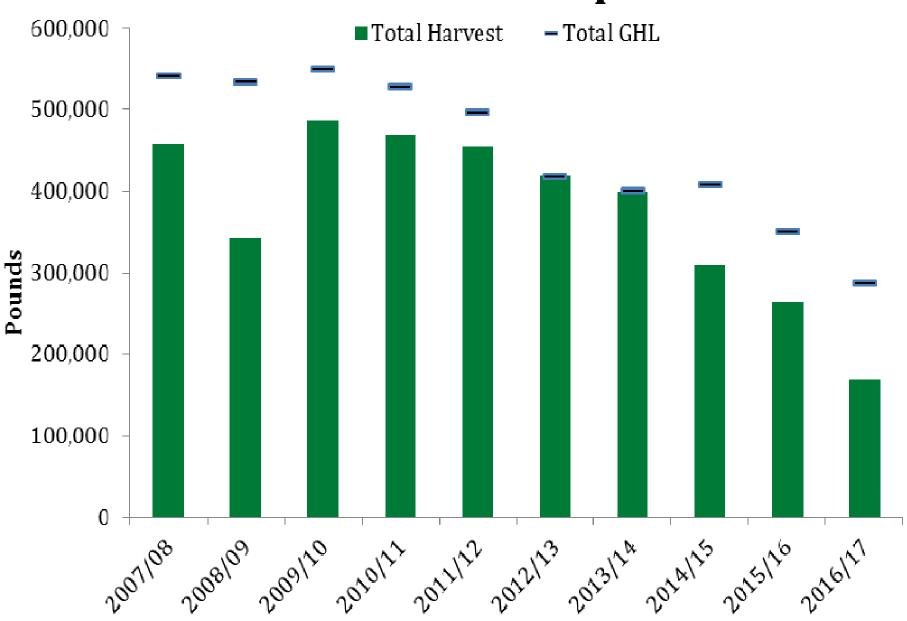


### Scallop Guideline Harvest Levels

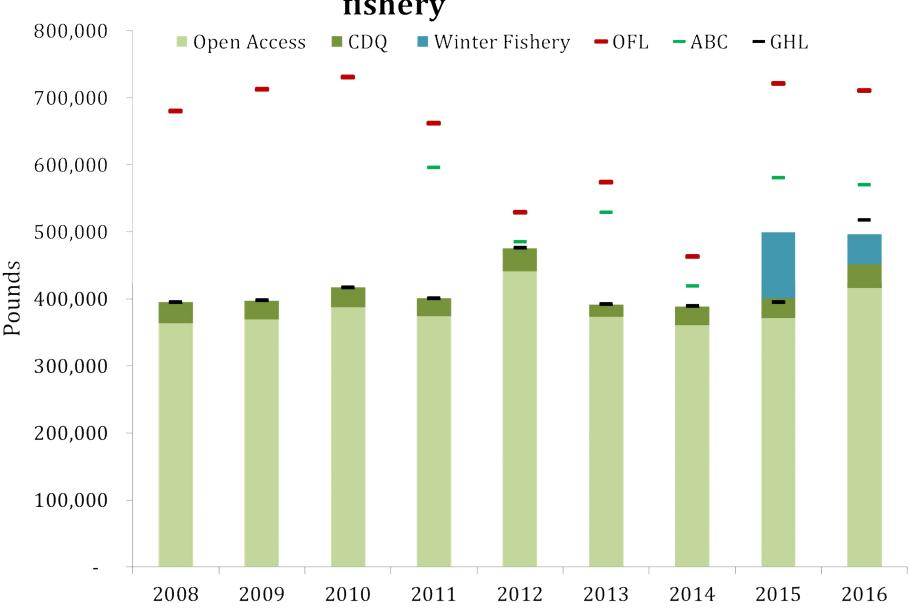
|                   |                                 |                                 | Bycatch Limits (number of crab) |                    |  |
|-------------------|---------------------------------|---------------------------------|---------------------------------|--------------------|--|
| Registration Area |                                 | GHL (pounds of shucked meat)    | Tanner Crab                     | King Crab          |  |
| YAKUTAT           | Area D                          | 120,000                         | N/A                             | N/A                |  |
|                   | District 16                     | 25,000                          | N/A                             | N/A                |  |
| PRINCE WILLIAM SO | UND                             |                                 |                                 |                    |  |
|                   | East Kayak                      | Closed for the 2016/17 season   |                                 |                    |  |
|                   | West Kayak                      | 6,300                           | 1,561                           | N/A                |  |
| COOK INLET        |                                 | 10,000                          | 3,933                           | 30                 |  |
| KODIAK            | Northeast District              | 55,000                          | 20,816                          | 25                 |  |
|                   | Shelikof District               | 75,000                          | 43,477                          | 50                 |  |
|                   | Southwest District <sup>1</sup> | 25,000                          | 12,000                          | 50                 |  |
|                   | Semidi District <sup>1</sup>    | Exploratory Area (Commissioner' | s Permit)                       |                    |  |
| ALASKA            | 160° to 161° W. long            | 7,500                           | monitored in:                   | monitored inseason |  |
| PENINSULA         | Unimak Bight <sup>1</sup>       | 15,000                          | 12,000                          | 50                 |  |
| DUTCH HARBOR      | Bering Sea waters               | 5,000                           | 5,000                           | 10                 |  |
|                   | Pacific Ocean waters            | 5,000                           | 5,000                           | 10                 |  |
| BERING SEA        |                                 | 7,500                           | 260,000                         | 500                |  |
|                   |                                 |                                 | C.opilio & hybrids              |                    |  |
|                   |                                 |                                 | 300,000                         |                    |  |

<sup>&</sup>lt;sup>1</sup>Commissioner's Permit required to harvest scallops in these areas.

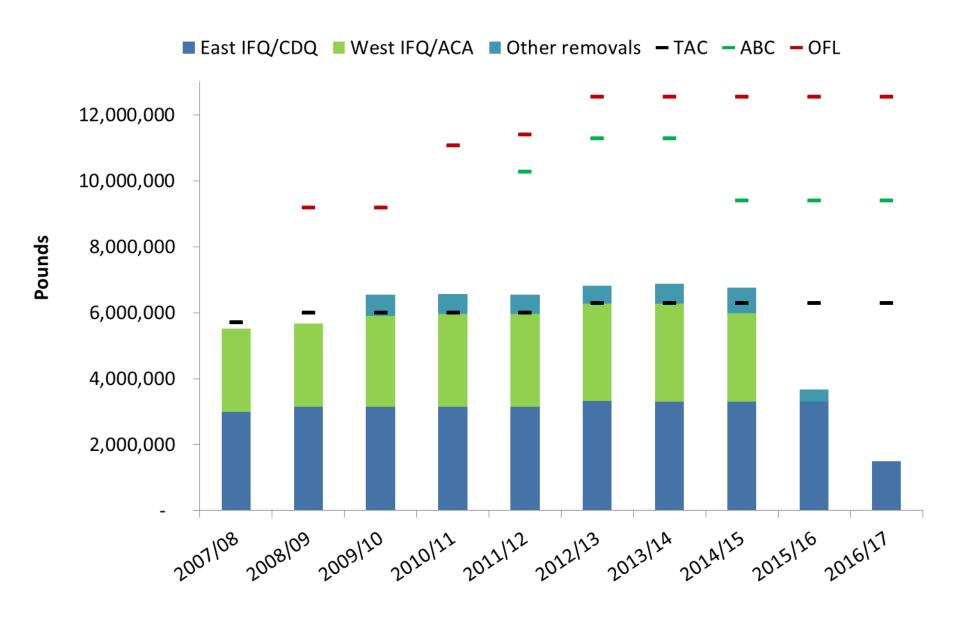
## Statewide Scallop Harvest



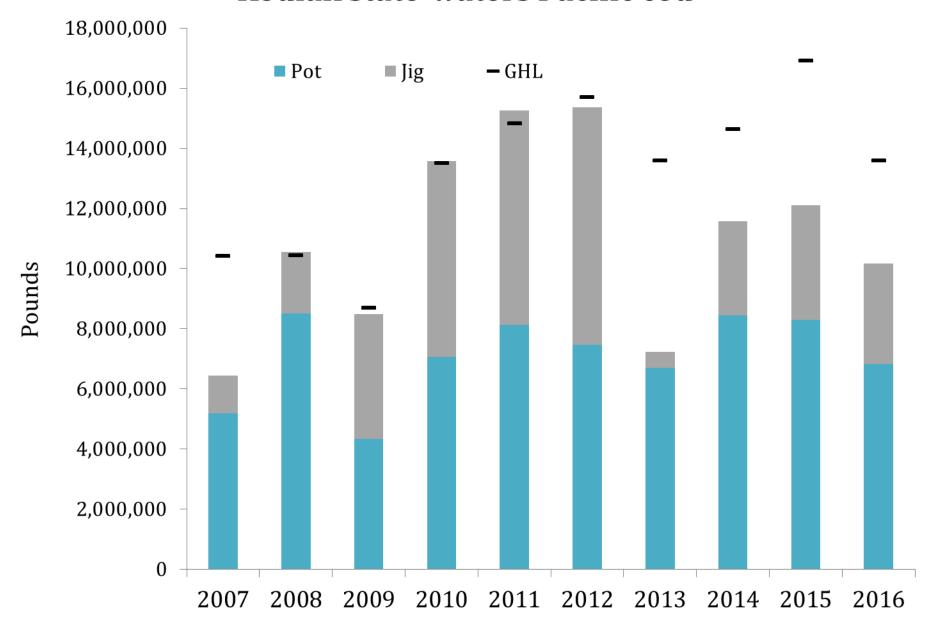
# Norton Sound open access, winter and CDQ fishery



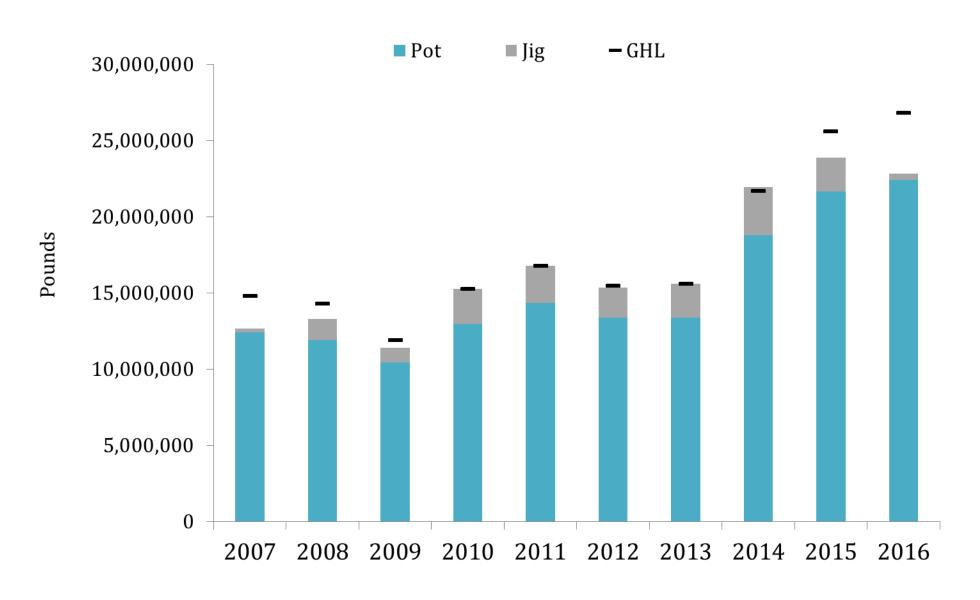
### **Aleutian Islands Golden King Crab**



#### **Kodiak state-waters Pacific cod**



### South Alaska Peninsula state-waters Pacific cod



## Board of Fisheries 2016/17 Agenda Change Request

ACR 8 – Change Aleutian Islands golden king crab fishery season closure date from May 1 to May 15 (5 AAC 34.610).