COOK INLET SALMON FMP AMENDMENT: FINAL ACTION

DOUG DUNCAN, NMFS AKRO RICHARD BRENNER, NMFS AKRO MARCUS HARTLEY, NORTHERN ECONOMICS MIKE DOWNS, WISLOW RESEARCH



4/6/2023

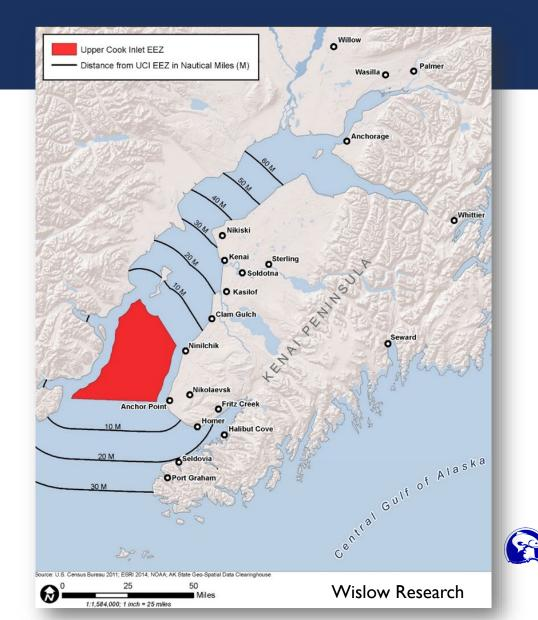




FINAL ACTION

- Amend the Salmon FMP and Federal regulations to include the upper Cook Inlet EEZ salmon fishery
 - SSC Review
 - Enforcement Committee
 - AP Review
 - Council Final Action





2

ACTION HISTORY AND UPDATES

- The Cook Inlet EEZ was excluded from the Salmon FMP
- UCIDA et al., v. NMFS held that the Cook Inlet EEZ must be included
- Council worked on this from 2017 to 2020
- Recommended closure to commercial salmon fishing in Dec. 2020
- Implemented as Amendment 14 (86 FR 60568, November 3, 2021)





ACTION HISTORY AND UPDATES

- Amendment I4 was challenged and vacated in June 2022
 - Inconsistent with MSA to the extent it relied on State management to achieve FMP goals, no Fed. management to achieve OY
 - Did not include Cook Inlet EEZ recreational fishery
- A new amendment must be implemented by May 1,2024
 - April 2023 Council final action
 - NMFS rulemaking ~I year





PURPOSE AND NEED (PG. 6)

The Council intends to amend the Salmon FMP to manage salmon fishing in the Federal waters of upper Cook Inlet. Federal management must be consistent with the Magnuson-Stevens Act, including the required provisions for an FMP specified in section 303(a). This proposed action is necessary to bring the Salmon FMP into compliance with the Magnuson-Stevens Act consistent with the 2016 Ninth Circuit decision and the recent summary judgment opinion of the Alaska District Court in UCIDA et al. v. NMFS.





NINTH CIRCUIT DECISION

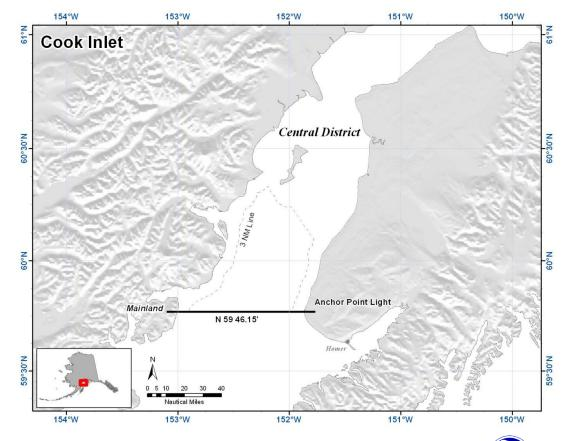
- "The North Pacific Council has jurisdiction over the federal waters of Cook Inlet."
- "But, the federal government cannot delegate management of the fishery to a State without a plan, because a Council is required to develop FMPs for fisheries within its jurisdiction requiring management and then to manage those fisheries "through" those plans."
- "The Magnuson-Stevens Act unambiguously requires a Council to create an FMP for each fishery under its authority that requires conservation and management."



ALTERNATIVES (PG. 6)

Alternative I: No Action.

- Alternative 2: Federal management of the EEZ with specific management measures delegated to the State.
- Alternative 3: Federal management of the EEZ without delegation.
- Alternative 4: Federal management of the EEZ, closed to commercial salmon fishing.





ALTERNATIVES CONSIDERED BUT NOT MOVED FORWARD FOR ANALYSIS (2.7, PG. 137)

- Cook Inlet Salmon Committee, stakeholders worked 2018 to 2020
- Final amendment recommendation (1.4.1, pg. 48)
- Delegated management that extended Federal management into State waters

- The Council did not adopt this alternative because:
 - Outside of Council/NMFS jurisdiction



Outside of action scope



REQUESTS FOR TRIBAL CONSULTATION

- Request for formal Tribal Consultation
 - Chickaloon Village Traditional Council 3/17
- Tribal requests for information
 - Tikahtnu Forum 2/24
 - Kenaitze/Salamatof Hunting Fishing and Gathering Commission 3/7
 - Cook Inlet Tribal Fisheries Group 3/30





The perspectives shared here are intended to characterize the range of discussion and feedback received at these meetings. They do not indicate consensus, and may not be representative of all groups.





- Tribes throughout the Cook Inlet region are diverse and may have different perspectives, interests, and/or priorities
- Tribal members and representatives indicated that they did not have sufficient time to organize for consultations and develop formal positions on the issues
- At least two tribal groups said that Council and NMFS outreach was not adequate and requested the decision be delayed to allow for substantive tribal consultation





- Cultural importance of salmon
- Concerns about salmon stock health across Cook Inlet
- Sockeye stocks healthy, other stocks struggling
- Cook Inlet salmon fisheries complex and challenging
- Tribal members participate in all Cook Inlet salmon fisheries
- Discussion of what amount of salmon is needed





- Concerns about existing State management
- Difficulty getting concerns addressed
 - Ninilchik Subsistence fishery
- Uncertain that Federal management would not be better
- General support for Alts 3 and 4 federal trust responsibility
- Acknowledgement of Federal MSA process shortcomings
- Federal responsibility to improve salmon stock health





NEW AND CHANGED ELEMENTS

- Data from 2019, 2020, and 2021
- Alternative elements and analysis for the saltwater recreational fishery
- Options for defining Maximum Sustainable Yield (MSY) and Optimum Yield (OY)
- Options for the Annual Process for Determining the Status of Stocks
 - Plan Team or a different approach
- Refined description of Alternative 3 and consolidated elements
- Option for a date certain fishery closure for Alternative 3



WHAT IS THE SAME

- Big picture management approach of Alternatives 2 and 3
- Status Determination Criteria (SDC) and Annual Catch Limit (ACL) methodology
- Accountability measures





ALTERNATIVE I – NO ACTION / STATUS QUO (2.3, PG. 69)

- No changes to existing management of the fishery
 - not in FMP, management deferred to the State
- Not a viable Council choice
- Will be in place for 2023 fishing season





ALTERNATIVE 2 – DELEGATED MANAGEMENT (2.4, PG. 77)

- Delegates specific management authorities to the State
- Retains federal management responsibilities
- Regular Council management cycle
- The State carries out inseason management
- Process for MSA consistency review
- Applicable only to the EEZ







ALTERNATIVE 2 – MANAGEMENT MEASURES DELEGATED TO THE STATE (2.4.3, PG. 79)

- Escapement Goals
- Fishing Seasons
- Closed Waters
- Management Area, District, Subdistrict
- Legal Gear (drift net configuration)

- Inseason Management
- Limited Entry Permits
- Recordkeeping and Reporting
- Recreational Management
- Recreational Limits
- Other

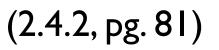


ALTERNATIVE 2 – FEDERAL MANAGEMENT MEASURES

- Status Determination Criteria – Tier System
- Annual Catch Limits
- Accountability Measures
- Essential Fish Habitat
- Recordkeeping and Reporting

- Standardized Bycatch Reporting
- Legal Gear (drift gillnet)







FEDERAL MANAGEMENT TERMS

Status Determination Criteria (SDC)

- Overfishing fishing mortality rate too high
- Overfished stock too small
- Overfishing limit (OFL)
- Acceptable biological catch (ABC)
- Annual Catch Limits (ACL)
- Elements above common to Alternatives 2 and 3
- Total Allowable Catch (TAC) ALTERNATIVE 3 ONLY





"reference points" or "harvest specifications"

ALTERNATIVES 2 AND 3 – SDC, MSY, AND OY

I will be discussing:

- The proposed tier system used to categorize stocks/stock complexes to set Status Determination Criteria and Harvest Specifications.
- Pre-season Forecasts
- Considerations for MSY and OY





ALTERNATIVES 2 AND 3 – TIER SYSTEM

- Proposed **Tiers** for stocks: same as previously presented to SSC
- Tier I: Stocks for which there is a relatively complete accounting of spawners and subsequent returns. (e.g. Kenai and Kasilof sockeye salmon; Late-Run Kenai Chinook).
- Tier II: Stocks managed as a complex. Generally, escapement indices exists for an <u>indicator stock</u> in the complex, but there is insufficient data to construct a spawner-recruitment analysis or complex-wide run forecasts (e.g., "Other" sockeye salmon; coho salmon).
- Tier III: No reliable large-scale estimates of escapements or stock-specific harvests (e.g., pink and chum salmon).



ALTERNATIVES 2 AND 3 – TIER SYSTEM

Preseason Forecasts

- Pre-season forecasts used for annual Status Determination Criteria and to inform annual harvest specifications.
- Example: Proposed ABC
- ABC pre-season (EEZ) = (Pre-season forecast run size) (Predicted State harvest based pre-season forecast and harvest rate during recent generation) (lower bound of escapement goal)
- A range of options for constructing pre-season forecasts depending upon available data
- Plan Team or SSC may wish consider various options other than lower bound of escapement goal



ALTERNATIVES 2 AND 3 – MSY AND OY

MSY and **OY** Considerations for Alternative 3

- Section 2.4.6 and 2.5.4
- Definitions of MSY and OY do not affect calculations of ABC or OFL, etc.
- Definitions are a requirement of Regional Council as established by Magnuson-Stevens Act.





• Option I: Define MSY in the EEZ for each stock or stock complex

• MSY =
$$Y_{EEZ}$$
 = max(0, $R_t - G_t - C_{state,t}$)

- R_t = annual run size of a stock or stock complex
- G_t = escapement goal for a stock (e.g., lower bound of escapement goal)
- C_{state} = Catch in state fisheries
- Pros: Stock-specific MSY; EEZ-specific
- Cons: Fishery is mixed stock; Only a portion of stock harvest in EEZ





Option 2: Define MSY for <u>all</u> of Upper Cook Inlet (not just EEZ) for each stock/complex.

• MSY =
$$Y_t = max(0, R_t - G_t)$$

- Pros: Stock-specific MSY; Considers the stock throughout Upper Cook Inlet
- Cons: Fishery is mixed stock;





- Sub-Option: <u>Aggregate MSY</u> across all stocks (and tiers). Could be for EEZ or entire Upper Cook Inlet.
- National Standard I : "Stocks may be grouped into complexes for various reasons, including where stocks in a multispecies fishery cannot be targeted independent of one another."

- Pros: Acknowledges mixed-stock fishery.
- Cons: Not stock specific and may not be comparable to ABC/OFL; Sums across tiers and a range of un-certainty about run size and escapements.





Optimum Yield

- Defined on the basis of MSY, as reduced by any relevant social, ecological, or economic factors.
- Both MSY and OY are defined on the basis of achieving spawning escapement goals
- Stocks cannot be targeted individually in the EEZ; OY must be reduced (from MSY) to account for these various factors and specified for the EEZ fishery as a whole.





- OY Option I:
- The OY range for the Cook Inlet EEZ salmon fishery could be <u>the fishery's catch</u> which, when combined with the catch from all other salmon fisheries in Cook Inlet, results in a post-harvest abundance within the escapement goal range for each applicable stock or stock complex.





- OY Option 2:
- The OY range for the Cook Inlet EEZ salmon fishery could be <u>the range of sum ACLs established</u> for the Cook Inlet EEZ fishery across years. ACLs incorporate the OFL control rule established for each stock as well as the yield potentially available to EEZ over time based on historical fishing patterns in upper Cook Inlet.





- OY Option 3:
- The OY range for the Cook Inlet EEZ salmon fishery could be <u>the range between the average of</u> the three lowest years of total estimated EEZ salmon harvest and the three highest years of total estimated EEZ salmon harvest from 1999 to 2021. Represents a broad range of recent conditions in the fishery that may also be reasonably foreseeable in the future. This results in an OY range of approximately 370,000 to 1,795,000 salmon of all species.





ALTERNATIVE 2 – SALTWATER REC FISHERY

- EEZ recreational management and bag limits
- Could not be different for AK residents and non-residents
- Harvest accounted for in SDC
- Standardized bycatch reporting methodology
 - statewide harvest survey
 - creel surveys
 - charter logbooks





ALTERNATIVE 2 – NEW OPTION (2.4.7, PG. 93)

- Annual process for determining the status of stocks
 - Option I: Establish a Salmon Plan Team
 - Option 2: Establish a Peer Review Process that works in conjunction with the Council's Scientific and Statistical Committee (SSC)





ALTERNATIVE 2 – ELEMENTS AND OPTIONS (2.4.8, PG. 99)

If the Council selects Alternative 2, it will need to specify:

- Monitoring, recordkeeping, and reporting (update)
 - Option I: Federal Fisheries Permit (FFP), Federal Logbook, Fish ticket or eLandings reporting
 - Option 2: add additional measures to Option I

(Sub-option) Retention of groundfish

- Sub-option I: Full retention of groundfish
- Sub-option 2: No retention of groundfish



Logbook and fish ticket or eLandings reporting to fufill SBRM requirement for EEZ commercial fishery

		Nov. – Mar.	April	Jun. – Oct.
	Plan Team or Agency	Develop SAFE, preseason ABC/OFL based on forecasts or tier 3 (number of meetings as needed)		
Next fishing	SSC		Recommend ABC/OFL	
year	AP/Council		Adopt ABC/OFL	
	ADFG			Manage EEZ fishery
Previous fishing year	Plan Team or Agency	Determine final ABC/OFL/SDC based on realized runs (number of meetings as needed)		
	SSC		Review final ABC/OFL/SDC	

ALTERNATIVE 3 – FEDERAL MANAGEMENT (2.5, PG. 106)

- Direct management of EEZ by NMFS & Council
- Annual Council process
- EEZ TAC set preseason by Council for commercial fishery
- EEZ bag limits set by Council for recreational fishery
- EEZ harvests reduced if State harvests increase
- Annual EEZ fishery expected, but EEZ could be closed for conservation or management concerns (2.5.2.3, pg. 115)



Applicable only to the EEZ



ALTERNATIVE 3 – ELEMENTS

- Management Policy and Objectives (2.5.1, pg. 106)
 - Specific to Cook Inlet, adapted from existing Salmon FMP approach (updated)
- SDC and ACL through Tier system (2.5.2, pg. 109)
- Accountability Measures (2.5.3, pg. 117)
 - Inseason management tools and postseason management review





ALTERNATIVE 3 – TAC SETTING (2.5.2.1, PG. 113)

- Set at the species level
- Use information about stock harvest composition
- Account for management uncertainty, social, economic, and other ecological factors
- Set at or below ABC
- Fishery closed when TAC for one or more species projected to be exceeded by another EEZ opening

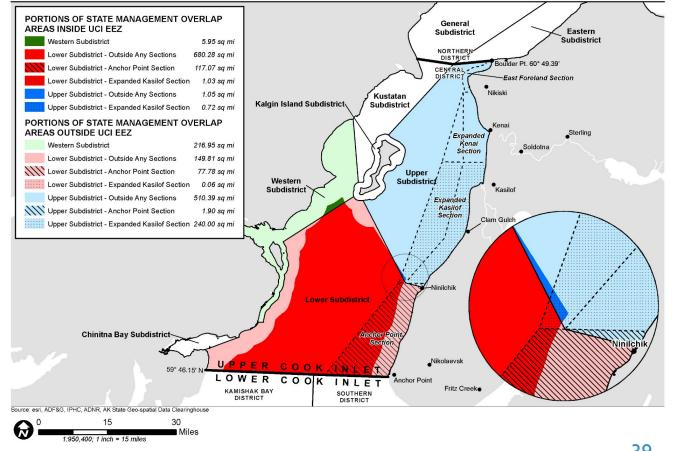


mixed stock fishery, weak stock management



ALTERNATIVE 3 – ELEMENTS

- Management Area and Statistical Area Boundaries (2.5.10, pg. 129)
 - Entire UCI EEZ
 - Add EEZ identifier to existing State stat areas





ALTERNATIVE 3 – ELEMENTS WITH OPTIONS (2.5.9, PG. 128)

Commercial fishing periods

- Option I: Mondays 7am to 7pm and Thursdays 7am to 7pm beginning the third Monday in June or June 19 whichever is later. (same days as State drift gillnet fishery) Closed when a TAC is reached.
- Option 2: Establish independent Federal fishing periods and specify that the Cook Inlet EEZ salmon drift gillnet fishery could not be open concurrently with the adjacent State waters salmon drift gillnet fishery. Closed when a TAC is reached.
- Fix a EEZ commercial fishery season closure date (optional)
 - Option I: July 9



Option 2: other date



ALTERNATIVE 3 – ELEMENTS

- Legal Commercial Fishing Gear (2.5.11, pg. 129)
 - Targeting consistency with State regs
- Prohibitions (2.5.12, pg. 130)
 - No existing federal gillnet regulations for AK
 - Focus on catch accounting
- Commercial Fishery Inseason Management (2.5.13, pg. 130)
- Use of the Join Protocol Committee (2.5.14, pg. 132)





ALTERNATIVE 3 – ELEMENTS WITH OPTIONS (2.5.15, PG 132)

- Federal commercial limited entry*
 - Option I: FFP to participate
 - Option 2: FFP and intent to develop a limited entry program

* a CFEC S03H permit would still be required to land fish in AK





ALTERNATIVE 3 – ELEMENTS WITH OPTIONS (2.5.6, PG 125)

If the Council selects Alternative 3, it will need to specify:

- Commercial monitoring, recordkeeping, and reporting measures
 - Option I: FFP, Federal Processor Permit, Federal Salmon Buyer Permit, Federal Logbook, eLandings, vessel monitoring system. Optional retention of groundfish.
 - Option 2: add additional measures to Option I





ALTERNATIVE 3 – ELEMENTS WITH OPTIONS (2.5.8, PG. 127)

- Recreational salmon fishery management
 - Option I: Delegate management to the State (ADF&G)*
 - Option 2: Federal management
 - Sub-Option I:Adopt current State bag limits
 - Sub-Option 2: Define separate Federal bag limits
 - Sub-Option 3: Authority to close the sport fishery, if required





*³/₄ majority Council vote required, State must accept

ALTERNATIVE 3 – ELEMENTS WITH OPTIONS (2.5.7, PG 127)

Standardized bycatch reporting methodology

- Commercial fishery
 - Federal logbook
 - eLandings
- Recreational fishery
 - creel surveys
 - statewide harvest survey
- charter logbooks



ALTERNATIVE 3 – ELEMENTS WITH OPTIONS (2.5.5, PG. 122)

- Annual process for determining the status of stocks
 - Option I: The Council would establish a Salmon Plan Team to produce a SAFE Report.
 - Option 2: Do not establish a plan team. NMFS would prepare a SAFE Report.





		Nov. – Jan.	Feb.	Mar.	April	May	Jun. – Oct.
Next fishing year	Plan Team or Agency	Develop SAFE, preseason ABC/OFL based on forecasts or Tier 3					
	SSC		- Review SAFE - Recommend ABC/OFL		Recommend ABC/OFL		
	AP/Counc il		Recommend proposed TAC		Recommend final TAC		
	NMFS			Publish proposed harvest specifications		Publish final harvest specifications	Manage EEZ fishery
Previous fishing year	Plan Team or Agency	Determine final ABC/OFL/SDC based on realized runs					
	SSC		Review post-season ABC/OFL/SDC				

ALTERNATIVE 4 – COOK INLET EEZ CLOSED TO COMMERCIAL SALMON FISHING (2.6, PG. 104)


- Would apply West Area prohibition on commercial fishing to the Cook Inlet EEZ
- Cook Inlet EEZ closed to commercial salmon fishing
- Commercial salmon fishing would continue in State waters where State management processes continue without Federal involvement
- Not viable





ENVIRONMENTAL ASSESSMENT (3, PG. 134)

- Updated Section 3.1.1 with most recent years of escapement
 - Tables 3-2 and 3-3
 - Kenai late-run Chinook below escapement goals from 2019 to 2021
 - Coho indicator stock below goal in 2019
 - Other sockeye indicator stock below goal in 2019 and 2020
- Updated Section 3.1.2 with proposed SDC for most recent years
 - Tables 3-5 to 3-12



 Error in Table 3-8 – goal target not adjusted to account for missing escapement data, likely no overfishing occurred in 2021

ENVIRONMENTAL ASSESSMENT (3, PG. 134)

- Consideration of recreational removals in Alts 1, 2, and 3
 - Less than 0.01% of EEZ harvests (estimated annual average harvest of 66 salmon)
 - Addition would not change SDC or escapement conclusions (already accounted)





ENVIRONMENTAL ASSESSMENT

- Expanded discussion of impacts of Alt 3 in Section 3.1.3, pg. 169
- Challenging to analyze with certainty
 - Difficulty forecasting TACs
 - Current EEZ harvest proportions are estimates
 - Variability in salmon run timing and size
 - Forgoing EEZ fishing or focusing on EEZ fishing?
- Salmon surplus to escapement expected to be harvested in State water fisheries when possible



ENVIRONMENTAL ASSESSMENT

- ESA-listed salmon (3.2, pg. 173)
- Marine mammals (3.3, pg. 175)
 - Continued concern about Cook Inlet belugas
 - Salmon are important prey
 - Vessel traffic potential disturbance and displacement
 - Generally, seasonality of fisheries limits overlap





ENVIRONMENTAL ASSESSMENT

- Habitat (3.5, pg. 198)
 - No new impacts from the commercial EEZ fishery
 - No additional impacts from the recreational EEZ fishery

- Cumulative effects (3.6, pg. 199)
 - No new impacts
 - No significant impacts expected





OVERVIEW OF THE RIR (SECTION 4, PG. 210 – 368)

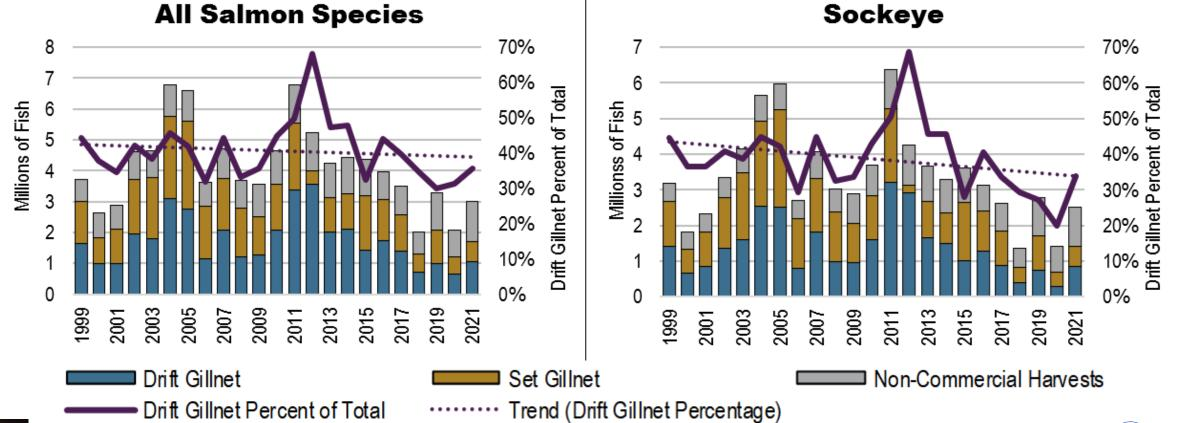
- Section 4.1 (pg. 210): Statutory Authority—no revisions were undertaken
- Section 4.2 (pg. 211): **Purpose and Need**—no revisions were undertaken
- Section 4.3 (pg. 211): Alternatives—minor text edits
- Section 4.4 (pg. 211): Methodology—minor text edits
- Section 4.5 (pg. 212): Salmon Fisheries Utilizing the EEZ—revised to include both the Drift Gillnet Fishery and Saltwater Sport Fishery
- Section 4.6 (pg. 314): Other Potentially Affected Fisheries—updated to include data through 2021
- Section 4.7 (pg. 328): Analysis of Impacts—updated
- Appendix 15 (pg. 506): Community Fisheries Engagement Indices—updated



Appendix 16 (pg. 519): **Upper Cook Inlet Exclusive Economic Zone** Harvest—new appendix added.



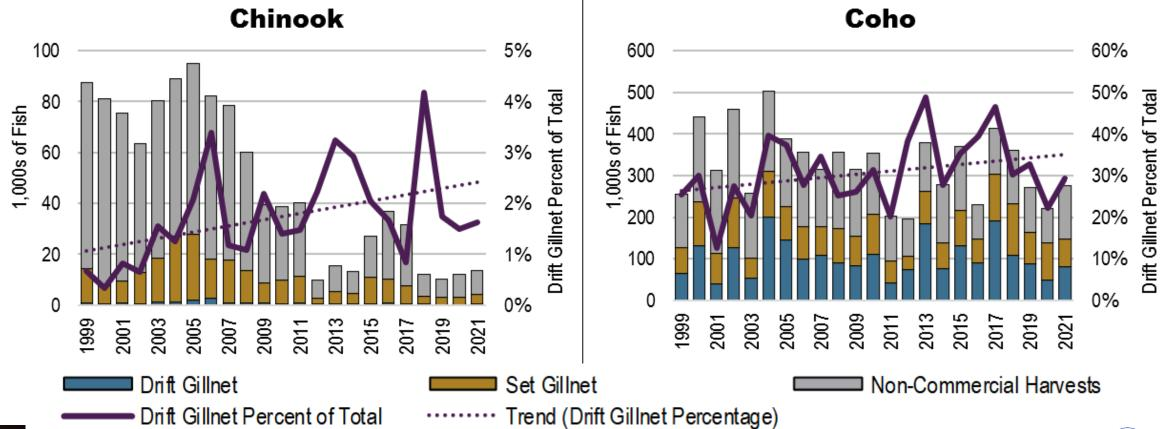
FIGURE 4-6. SALMON HARVEST (IN NUMBERS OF FISH) IN UPPER COOK INLET BY FISHERY AND SPECIES, 1990-2021 (PG. 224)



Note: Non-commercial salmon fisheries include the sport, personal use, and subsistence/educational fisheries in both salt and fresh water north of the Anchor Point line.

55

FIGURE 4-6. SALMON HARVEST (IN NUMBERS OF FISH) IN UPPER COOK INLET BY FISHERY AND SPECIES, 1990-2021 (CONTINUED)



E

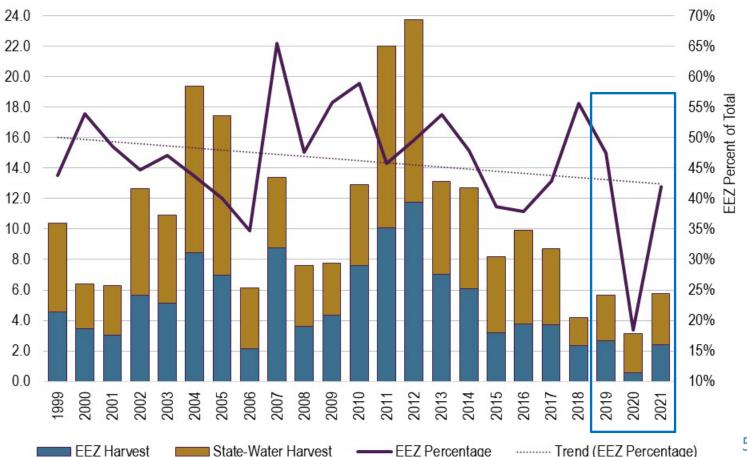
Note: Non-commercial salmon fisheries include the sport, personal use, and subsistence/educational fisheries in both salt and fresh water north of the Anchor Point line.

56

FIGURE 4-9. APPROXIMATE PERCENT OF TOTAL SALMON HARVESTS (IN POUNDS) IN THE UCI SALMON DRIFT GILLNET FISHERY INSIDE THE EEZ, 1999–2021. (PG. 227)

Millions of Pounds

- EEZ splits are approximated based on percentage estimates in Table 4-4.
- Blue outline shows the updated data.
 - EEZ Percentage 2020 was the lowest recorded (18.5%)
- Overall percentage harvested in the EEZ has been declining since 1999.
 - Average since 1999 = 47.2%
 - Average 2007–2014 = 52.4%
 - Average since 2015 = 41.0%
 - Average since 2019 = 39.1%



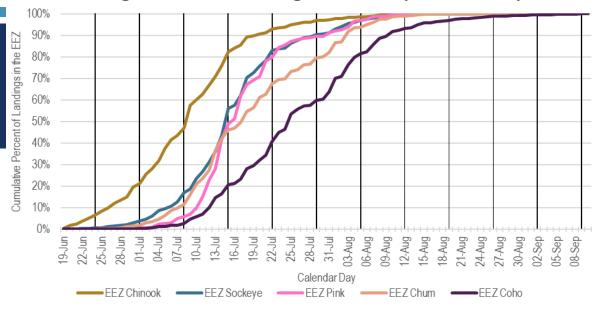


57

Average cumulative landings in the EEZ (2013 to 2021)

FIGURE 4-12. AVERAGE CUMULATIVE LANDINGS IN THE EEZ (2013 TO 2021) BY SEASON DAY AS A PERCENTAGE OF TOTAL EEZ LANDINGS. (PG. 230)

- Figure 4-12 (above) only includes harvests in the EEZ. It is similar to Figure 4-1 (below from page 216) which includes all harvests in the UCI.
- In an average year milestone percentages are realized a few days sooner in the EEZ than in the UCI fishery as a whole
 - **75%** of EEZ Chinook are taken by July 14th v. July 17th in all waters
 - 75% of EEZ Sockeye are taken by July 20th v. July 22nd in all waters
 - **75%** of EEZ Pink are taken by July 21st v. July 25th in all waters
 - 75% of EEZ Chum are taken by July 27th v. July 26th in all waters
 - 75% of EEZ Coho are taken by Aug 3rd v. Aug 4th in all waters



Average cumulative landings in the UCI (2009 to 2021)

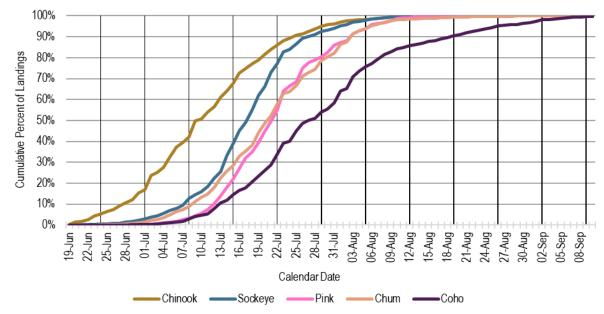




FIGURE 4-14. NUMBER OF ACTIVE S03H PERMITS BY RESIDENT TYPE, 1975–2021. (PG. 232)

- Blue outline shows the updated data.
- The number of active permits in 2020 (364) and 2021 (343) were the lowest since the beginning of limited entry.
- In 2020, residents as a percent of total active permits were the highest since 1975 at 77.2%
 - 2021 saw a slightly lower level(76.4%)—2nd highest percentage

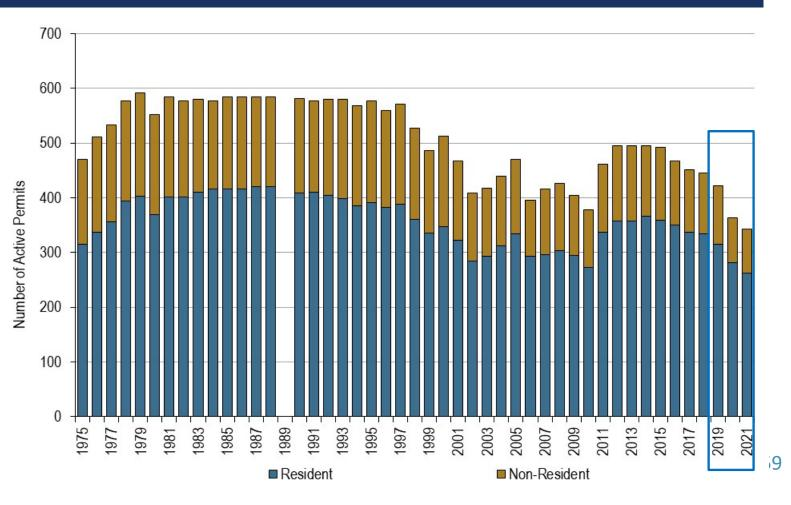
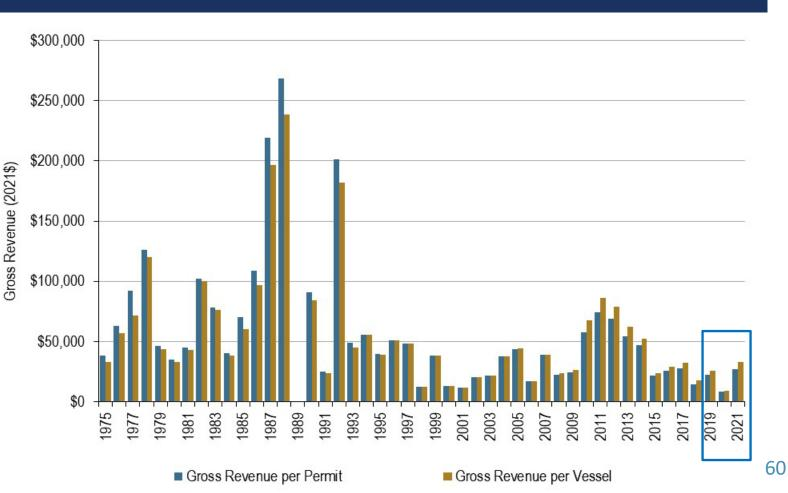




FIGURE 4-22. GROSS REVENUE (INFLATION ADJUSTED) PER ACTIVE PERMIT AND VESSEL IN THE UCI SALMON DRIFT GILLNET FISHERY, 1975–2021 (PG. 228)

- Blue outline shows the updated data.
- Revenue is adjusted for inflation to 2021\$
- Average revenues in 2020 were the lowest since limited entry began in 1975.
- Average revenues in 2019 and 2021 were comparable to average revenue since 2004 if the high revenue years from 2010–2014 are excluded.





UPDATES TO SECTION 4.5.1.5: FISHING COMMUNITIES (PG. 254)

- Updates since December 2022 Council review
 - Alaska community demographic indicators updated with 2020 decennial census data (Table 4-24, Pg. 277)
 - Total population, Alaska Native residents, minority residents, residents living in group quarters
 - Per capita, median household, and median family income; low-income residents as percent of total population
 - Seldovia Census Designated Place (CDP) data have been added





UPDATES TO SECTION 4.5.1.5: FISHING COMMUNITIES (CONT.)

- Updates since December 2022 Council review (continued)
 - Institutional indicators for selected Alaska communities updated with 2022 Alaska Department of Commerce, Community, and Economic Development data (Table 4-25, Pg. 278)
 - Type of municipal government, ANCSA regional and village corporation affiliation, and federally recognized Tribe and Tribal government
 - Salamatof Tribe and CDP notes have been added





UPDATES TO SECTION 4.5.1.5: FISHING COMMUNITIES (CONT.)

- Updates since December 2022 Council review (continued)
 - Minor updates/edits have been made in the Community Engagement in Subsistence and Personal Use Salmon Fisheries in or near Upper Cook Inlet (Section 4.5.1.5.5, Pg. 292-295)
 - Example: addition of more detailed cross-references to specific permit holders noted in other sections of the RIR





UPDATES TO SECTION 4.5.1.5: FISHING COMMUNITIES (CONT.)

- Bottom line on Fishing Communities section updates:
 - Following updates, there are no substantive differences in overall patterns of community engagement or dependency compared to those described in the previous analysis reviewed by the AP and Council in December 2022.





SECTION 4.5.2 SALTWATER SPORT SALMON FISHERY IN THE UCI

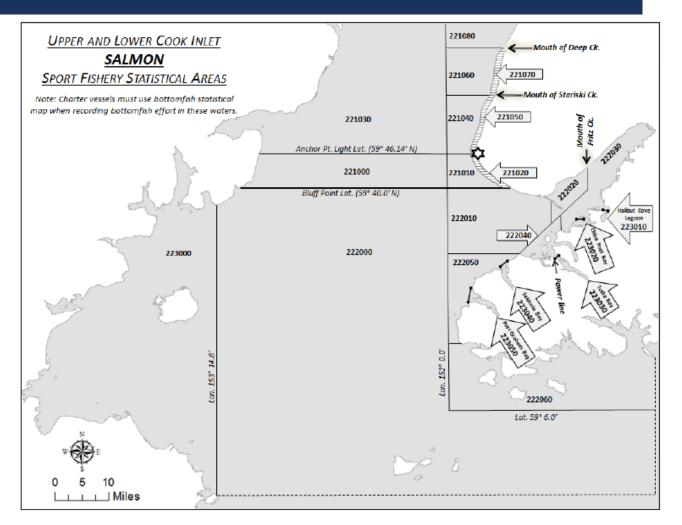
- Saltwater Sport Salmon Fishery in the UCI is now considered directly affected by the action.
- Section 4.5.2 describes:
 - Management of sport fisheries
 - Estimates of saltwater sport harvest in the UCI and participation
 - Describes communities involved in the sport harvest of salmon in the UCI





OVERVIEW OF PARTICIPATION AND HARVEST REPORT IN THE UCI SALTWATER SPORT FISHERY (SEE FIGURE 4.46 ON PAGE 302)

- Reporting areas do not differentiate between
 State and Federal waters
- Figure shows ADF&G Salmon Sport Fishing
 Statistical Areas for guides/charter operators
 who report harvest via logbooks
- Non-guided sport fishing data in the UCI use the Statewide Harvest Survey, which defines UCI as:
 - "North of Bluff Point and Chinitna Point, including saltwaters by Anchor River, Whiskey Gulch, Deep Creek, Ninilchik River"





METHODOLOGY USED TO ESTIMATE VESSEL-BASED HARVESTS OF SALMON IN THE UCI

- Methodology relies heavily on logbook data from 2015–2021, and was developed by ADF&G's Sportfish Division. See Appendix 16 (pg. 519)
 - Annual guided vessel-based harvests of Chinook, Coho, Sockeye and "other salmon" is reported in logbooks and is assumed to be reliable.
 - Only includes harvests from statistical areas north of the Anchor Point Line.
 - Use estimated proportions from logbook data to estimate harvests non-guided vessel based salmon in the UCI and in the EEZ.
- A similar methodology to estimate shoreline harvests in the UCI was unavailable
 - Shoreline harvests as reported in Sportfish Harvest Survey are taken as actual harvest, noting that the shoreline between Anchor Point and Bluff Point is virtual inaccessible by land.



Freshwater sport harvest estimates are similarly unadjusted from the Sportfish Harvest Survey

SUMMARY OF TABLE 4-33. ESTIMATES OF SALTWATER SPORTFISH SALMON HARVESTS IN THE UCI BY ACTIVITY TYPE, 2015–2021 (PG. 303)

Angler Type	Years	Chinook	Coho	Sockeye	Other	Total
Guided Vessel-Based Harvests	Average 2015–2021	549	52	2	28	631
Unguided Vessel-Based Harvests	Average 2015–2021	598	26	4	26	653
Shoreline Harvests (unguided)	Average 2015–2021	53	340	410	174	978
All Saltwater Sport Harvests	Average 2015–2021	I,200	418	417	228	2,262





TABLE 4-34. ESTIMATES OF SALTWATER SPORTFISH SALMON IN THE EEZ OF UPPER COOK INLET, 2015 –2021 (PG. 304)

Year	2015	2016	2017	2018	2019	2020	2021	Average
Chinook	59	60	71	125	28	36	30	58
Coho	15	3	13	12	5	0	0	7
Sockeye	0	0	0	0	3	0	0	0
Total	74	63	84	137	36	36	30	66

As shown in Table 4-35 (pg. 304)

- EEZ harvests of Chinook in the UCI are $\approx 4.7\%$ of total saltwater sport harvest of Chinook
- EEZ harvests of Coho in the UCI are ≈ 1.9% of total saltwater sport harvest of Coho
- EEZ harvests of Sockeye in the UCI are ≈ 0.1% of total saltwater sport harvest of Sockeye





THE UPPER COOK INLET SALMON GUIDE POOL (PG 301)

- For purposes of the analysis we define the UCI Salmon Guide Pool
- The UCI Salmon Guide Pool includes....
 - All guides who had at least one salmon trip (salmon effort) in the UCI charter salmon fishery in one or more of the charter logbook salmon statistical areas that are north of the Anchor Point Line in the years from 2015–2021.
 - Guide Pool is determined on an annual basis





TABLE 4-36. NUMBER OF GUIDES IN THE UPPER COOK INLET SALMON GUIDE POOL BY YEAR (2015–2021) (PG 304)

- There were an average of 74 Guide Pool members from 2015-2021
- In an average year, 89% of guide pool members made non-salmon trips in the UCI—a non-salmon trip is a trip in which salmon is not actively targeted.
- In an average year, 39% of guide pool members made "Salmon-Only" trips in the UCI





TABLE 4-37. NUMBERS OF TRIPS OF UPPER COOK INLET GUIDE POOL MEMBERS BY TRIP TYPE AND YEAR (2015–2021) (PG 305)

- An average of 477 guided salmon trips in the UCI were taken from 2015–2021
 - Only 9% of these trips were "Salmon-Only" Trips
- Guide-Pool Members averaged 1,901 guided non-salmon trips in the UCI
 - Non-salmon trips comprised 80% of all Guide-Pool trips in the UCI





TABLE 4-38. NUMBERS OF RESIDENT AND NON-RESIDENT ANGLER-DAYS IN THE UPPER COOK INLET BY TRIP TYPE AND YEAR (2015–2021) (PG 305)

- From 2015–2021 there was an annual average of 2,240 guided salmon angler-days in the UCI.
 - 35% of guided salmon days in the UCI were Alaska residents and 65% were non-residents
- Guide Pool Members had annual average of 10,549 angler days on non-salmon trip from 2015–2021
 - I 5% of these non-salmon angler-days were Alaska residents and 85% were nonresidents



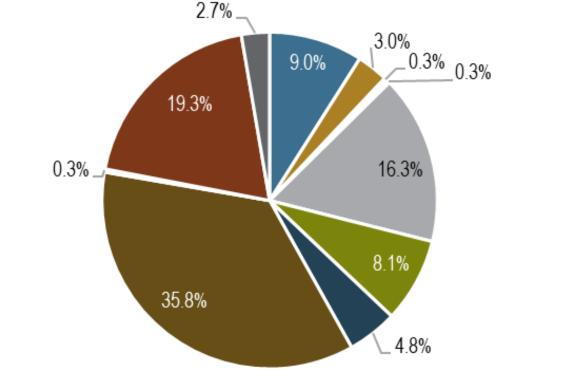
- This section focuses on:
 - The communities of residence of individuals in the UCI Salmon Guide Pool
 - Trip-ending communities or ports of landing for relevant UCI saltwater salmon sport charter fishery trips that appear in the data during the 2015–2021 period





Distribution by State 0.2% 14.9% Alaska 0.7% 1.5% Oregon Washington Other States = Unknown 82.7% Distribution within Alaska 4.3% _____ 3.2% Kenai Peninsula Borough 17.8% Municipality of Anchorage MatSu Borough Other Alaska 74.8%

Distribution within Kenai Peninsula Borough

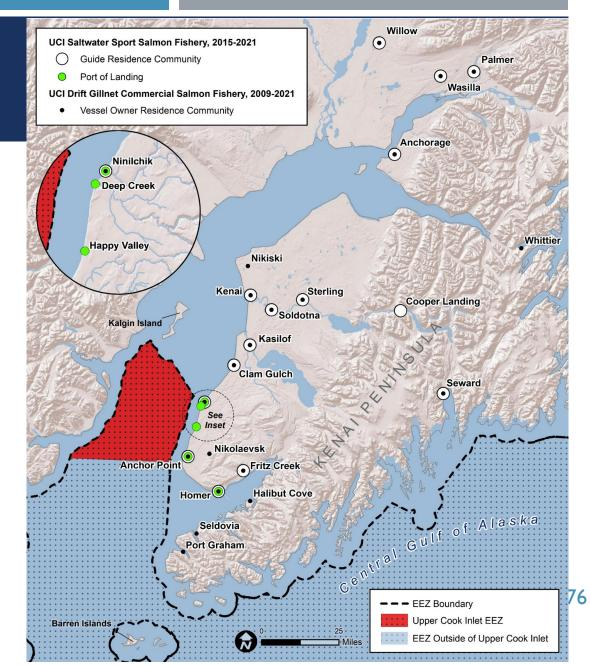


- Anchor Point
- Clam Gulch
- Cooper Landing
- Fritz Creek
- Homer
- Kasilof
- Kenai
- Ninilchik
- Seward
- Soldotna
- Sterling



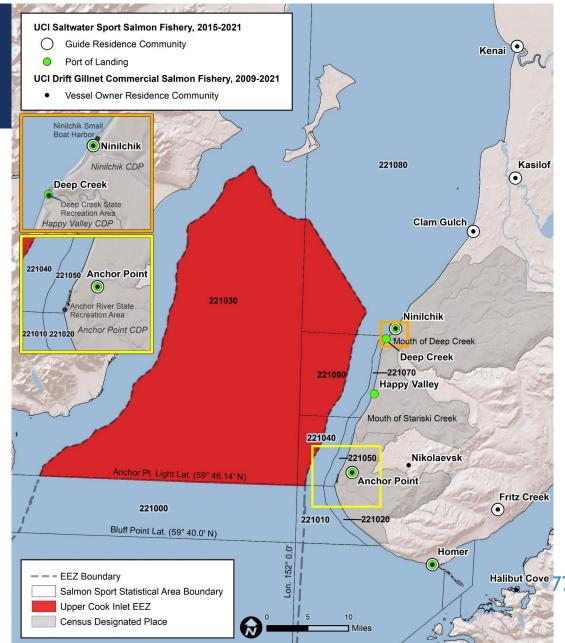
COMMUNITIES OF RESIDENCE OF GUIDE POOL GUIDES (Fig. 4-47, Pg. 308)

- Of the 15 communities shown within the map extent of Figure 4-48 (Pg. 310):
 - All but one that are UCI saltwater salmon sport charter fishery guide pool residence communities are also UCI drift gillnet commercial salmon fishery vessel ownership address communities (white circle, no black dot = Cooper Landing)
 - Conversely, five communities that are UCI drift gillnet commercial salmon fishery vessel ownership address communities are not UCI saltwater salmon sport charter fishery guide pool residence communities (black dot, no white circle = Halibut Cove, Nikiski, Port Graham, Seldovia, and Whittier)





- Figure 4-49 (Pg. 311) shows the trip-ending communities/ports of landing for relevant saltwater sport salmon trips:
 - Three of the five trip ending communities/ports of landing are also UCI drift gillnet commercial salmon fishery vessel ownership address communities and are UCI saltwater salmon sport charter fishery guide residence communities (white circle, green ring, black dot = Anchor Point, Homer, and Ninilchik)
 - The other two trip ending communities/ports of landing are neither (solid green only = Deep Creek and Happy Valley)





- A series of tables provide information on level of guide participation and distribution of trip ending location across communities:
 - The number of guide pool member UCI saltwater salmon sport charter fishery trips by place of guide residence (Table 4-41, Pg. 312).
 - As shown, the guide residence communities with greatest number of trips (excluding the "other states" aggregate category) on an annual average basis 2015-2021 include Ninilchik (110,) Anchorage (77), Kasilof (54), and Soldotna (49).
 - Over half of all guides (53 out of 95) used Deep Creek as a UCI salmon trip-ending community on an annual average basis 2015-2021 (Table 4-42, Pg. 313).





- The five trip ending communities/ports of landing vary widely in their port infrastructure and local availability of fishery support service providers:
 - Homer has extensive port facilities that support a large multi-fishery and multi-area fleet.
 - Ninilchik has a small boat harbor.
 - At Anchor Point, Happy Valley, and Deep Creek, sport charter boats are launched by tractor across the beach.





- The five trip ending communities/ports of landing vary widely in their port infrastructure and local availability of fishery support service providers (continued):
 - The Anchor Point and Deep Creek beach launch areas are part of Anchor River State Recreational Area and Deep Creek State Recreational Area, respectively, that both include campgrounds (and tractor-assisted launching services that are provided under permit by a private firm).
 - The unincorporated communities of Anchor Point and Happy Valley are CDPs, Deep Creek is not.





- The five trip ending communities/ports of landing vary widely in their port infrastructure and local availability of fishery support service providers (continued):
 - Despite the relative lack of port or other adjacent community infrastructure, 60 percent of all UCI saltwater sport salmon trips ended at Deep Creek (334 out of 557) on an annual average basis 2015-2021 (Table 4-43, Pg. 313).
 - Together, Deep Creek and Happy Valley were the trip ending communities/ports of landing for over 80 percent of all UCI saltwater sport salmon trips (456 out of 557) made on an annual average basis 2015-2021 (Table 4-43, Pg. 313).





- Annual average estimates of number of salmon harvested from the Upper Cook Inlet EEZ during UCI saltwater sport salmon trips 2015-2021 (from Reimer 2023 [EA/RIR Appendix 16]) allow an order-of-magnitude view of the fishery
 - King (Chinook) = 58.4 fish
 - Coho (Silver) = 6.9 fish
 - Sockeye (Red) = 0.4 fish
- Estimates include both guided and unguided sport trips
 - Unguided trips are assumed to have been geographically distributed in the same relative proportions across statistical areas as guided trips recorded in logbook data.





SECTION 4.7: IMPACTS OF ALTERNATIVE: IMPACTS OF ALTERNATIVE 2

- Annual Council process
- If no post-season ACLs are exceeded and no overfishing is occurring, then harvests are not expected to differ from Status Quo
- If ACLs are exceeded or overfishing is occurring, the Council would request the State to take remedial measures
- Participants in the EEZ will need a Federal Fishing Permit and use Federal logbooks





SECTION 4.7: IMPACTS OF ALTERNATIVE: IMPACTS OF ALTERNATIVE 3

- Annual Council process
- Forecast based TACs for the EEZ will be set conservatively to account for increased uncertainty
- EEZ will be closed when an EEZ TAC is reached, even if reached before a date-certain closure (if selected)





TABLE 4-45. AVERAGE CUMULATIVE CATCH IN THE EEZ (2013 TO 2021) ON SELECTED DAYS AS A PERCENTAGE OF TOTAL EEZ LANDINGS (PG 331)

Potential Impacts of Date-Certain Closures of the EEZ

Date	% of EEZ Chinook	% of EEZ Sockeye	% of EEZ Coho	% of EEZ Chum	% of EEZ Pink		
July 7	28.1%	6.2%	0.5%	0.9%	3.6%		
July 9	57.6%	18.7%	4.8%	6.9%	16.1%		
July 15	82.3%	56.0%	20.5%	48.9%	46.1%		
July 21	91.2%	78.3%	34.2%	77.9%	62.8%		
July 27	95.9%	88.9%	57.2%	88.5%	76.3%		

Lower harvest levels for the UCI drift gillnet fleet are likely on average, with increases in State waters salmon harvests



IMPACTS OF ALTERNATIVE 3 (CONTINUED)

- Federal Fishing Permits (FFP), Federal Logbooks and a working Vessel Monitoring System (VMS) transponder would be required of vessels that operate in the EEZ.
 - As shown in Table 4-48 (pg. 341) 16% of active vessels from 2015–2021 have an FFP
 - As shown in Table 4-51 (pg. 341) 8% of active vessels from 2015–2021 have a VMS
 - Installation of a certified VMS transponder is expected to cost nearly \$4,000, but ≈ 75% of these costs would likely be eligible for reimbursement.





TABLE 4 10 & TABLE 4-11. NUMBER OF ACTIVE PROCESSORS, CATCHER SELLERS, AND DIRECT MARKETER IN THE UCI DRIFT GILLNET SALMON FISHERY (PG. 235)

Processor Category	2009	2010	2011	2012	2013	2014	2015	2016	2017	2018	2019	2020	2021	2009–2021 Average
Shorebased Processors	16	16	13	11	14	12	12	11	12	11	14	9	9	12
Catcher-Sellers	NA	4	5	5	5	5	10	7	5	4	4	4	3	5
Direct Marketers	9	5	4	3	6	6	8	8	10	8	7	4	7	7

- Under Alternative 3 Shorebased Processors would need a Federal Processing Permit FPP for the UCI Drift Gillnet Salmon Fishery to accept EEZ Salmon and would be required to utilize ELandings.
- Under Alternative 3 Catcher Sellers, and Direct Marketers would be required to obtain Federal Registered Buyer Permit to market salmon harvested in the EEZ, and would be required to use ELandings.



QUESTIONS?

 Workgroup staff available for questions – Doug Duncan (NMFS), Richard Brenner (NMFS), Marcus Hartley (Northern Economics), Mike Downs (Wislow Research)









Thank you



Doug Duncan Doug.Duncan@noaa.gov

