



#### Pacific Ocean Perch GOA Plan Team

#### Nov 2023

Maia Sosa Kapur Pete Hulson Ben Williams Bridget Ferriss



#### Stock Overview

GOA Pacific Ocean Perch (Sebastes alutus) Tier

3a

Area

GOA (mostly central & western)

**Status** 

Not overfished/not overfishing

Assessment Type

Operational Update




#### SSC/CIE Comments



**Explore Selex** 



**Explore M** 



Think about...


Compositional data weights
Design vs. Model-Based
Surveys
Weight-at-age inputs



#### highlighting reproducibility



afscassess package(s)



standalone 2023\_analysis.R



templated.Rmd

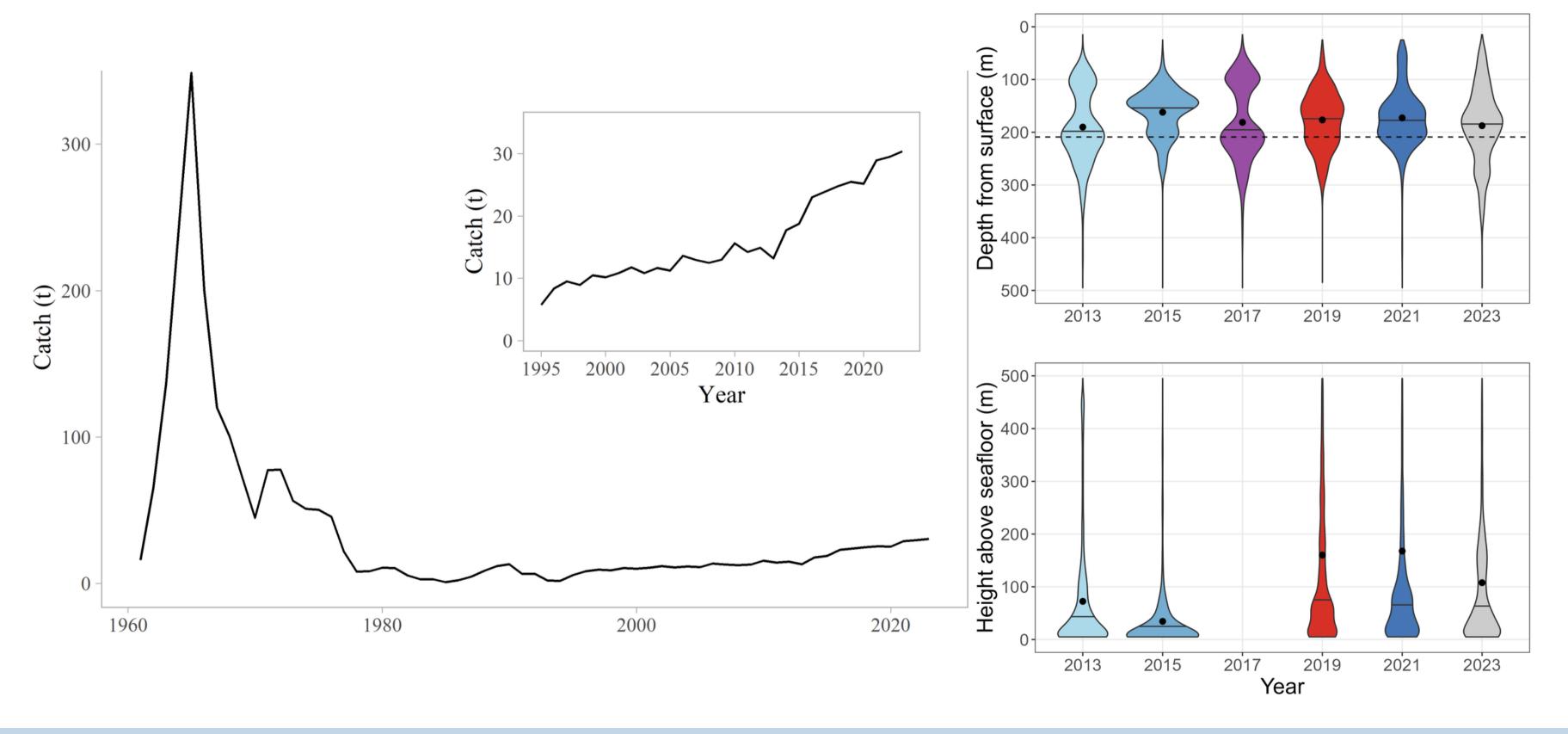


## Data Summary

Source	Data	Years			
U.S. trawl fishery	Catch biomass	1977-2023			
	Catch length composition	1963-1977, 1991-1997			
	Catch age composition	1990, 1998-2002, 2004, 2005, 2006, 2008, 2010, 2012, 2014, 2016, 2018, 2020, <mark>2022</mark>			
GOA bottom trawl survey	Survey biomass (design-based)	1990-1999 (triennial), 2001- <mark>2023</mark> (biennial)			
	Survey age composition	1990, 1993, 1996, 1999, 2003, 2005, 2007, 2009, 2011, 2013, 2015, 2017, 2019, <mark>2021</mark>			

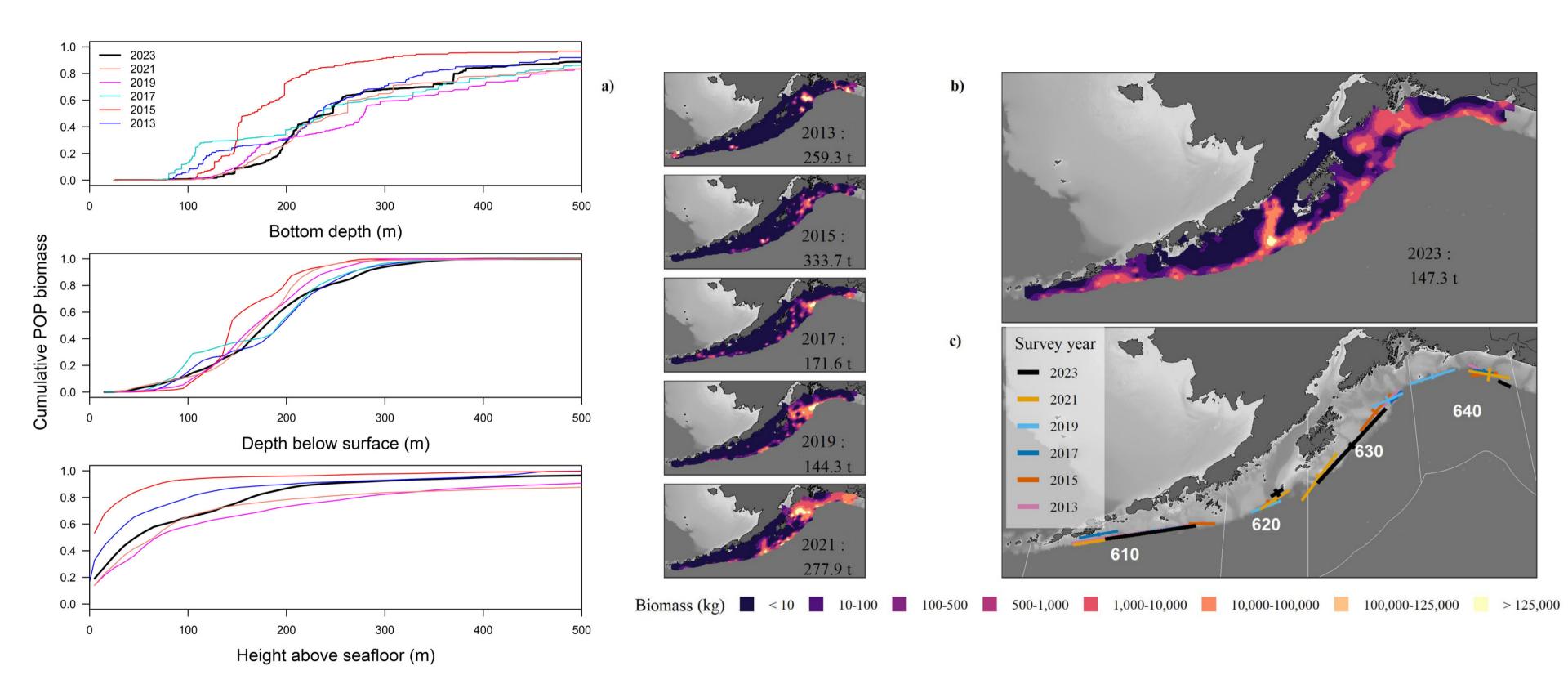


#### Catches - low but rising

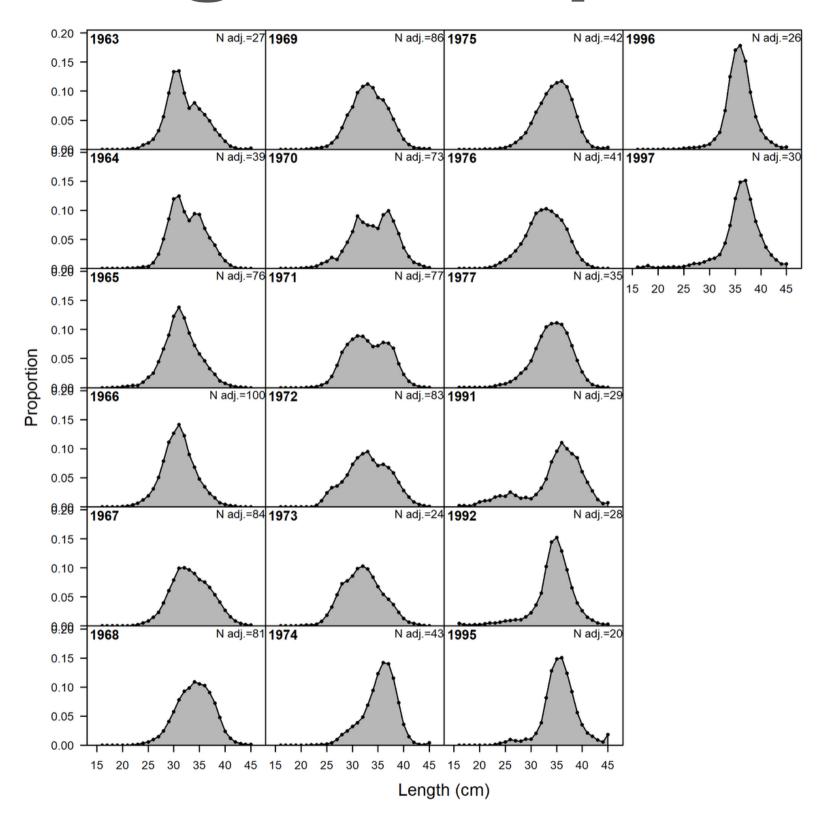




#### Acoustic Trawl Survey\*

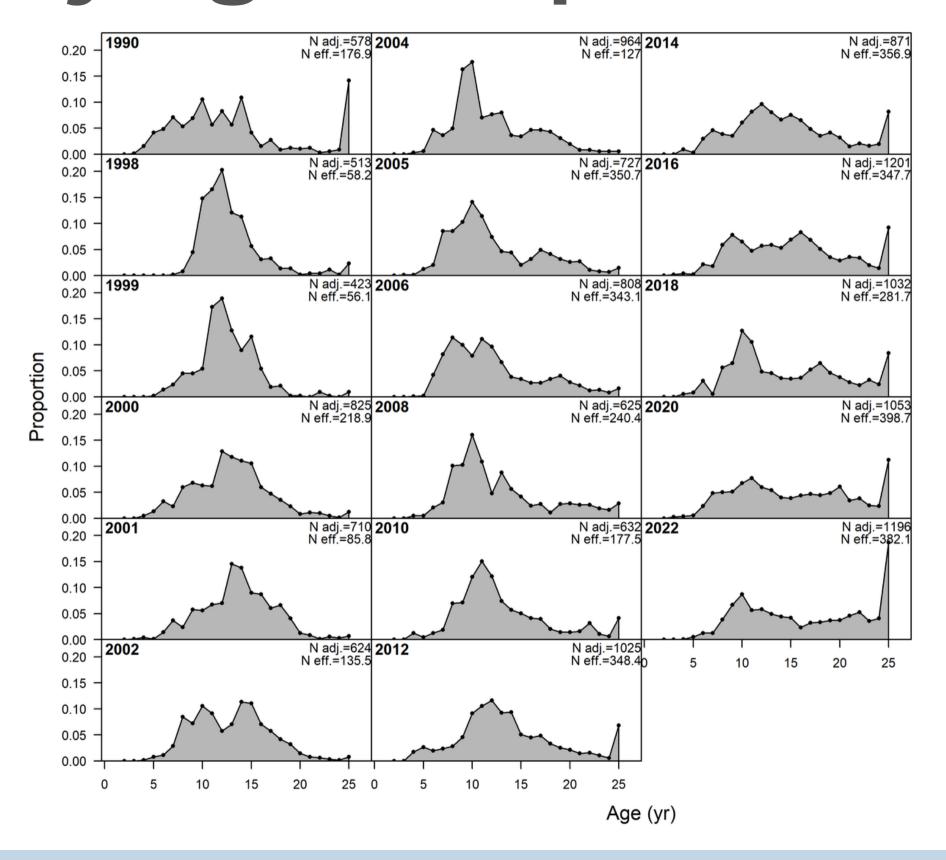


#### Fishery Length Composition Data



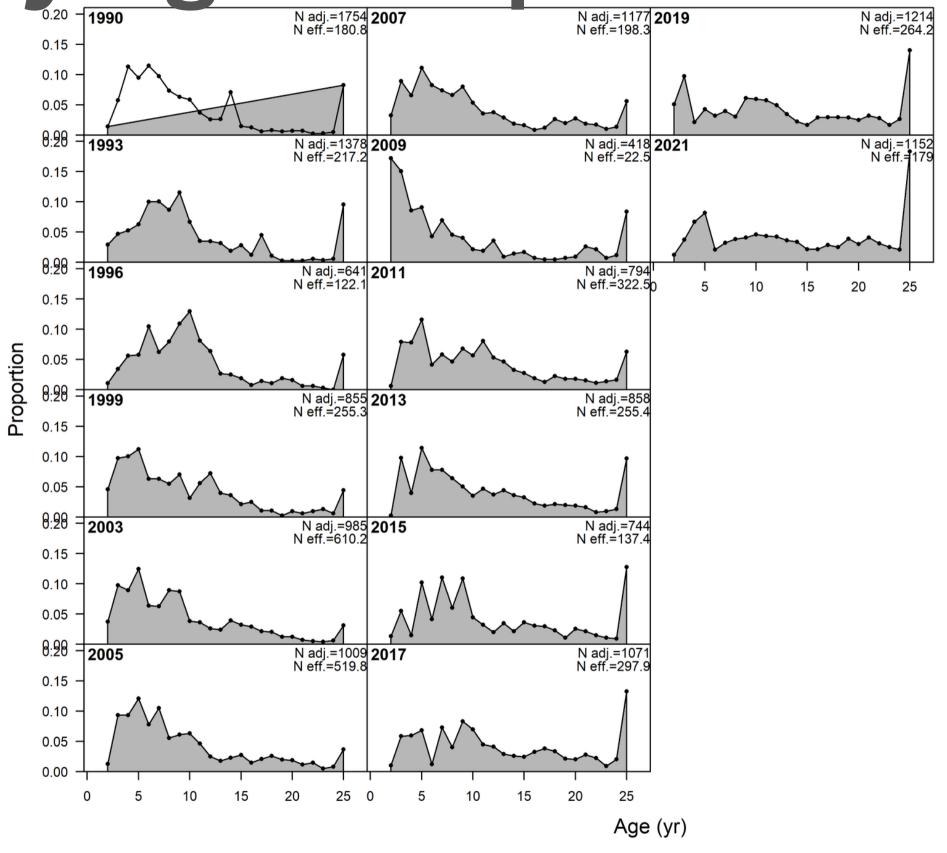


#### Fishery Age Composition Data



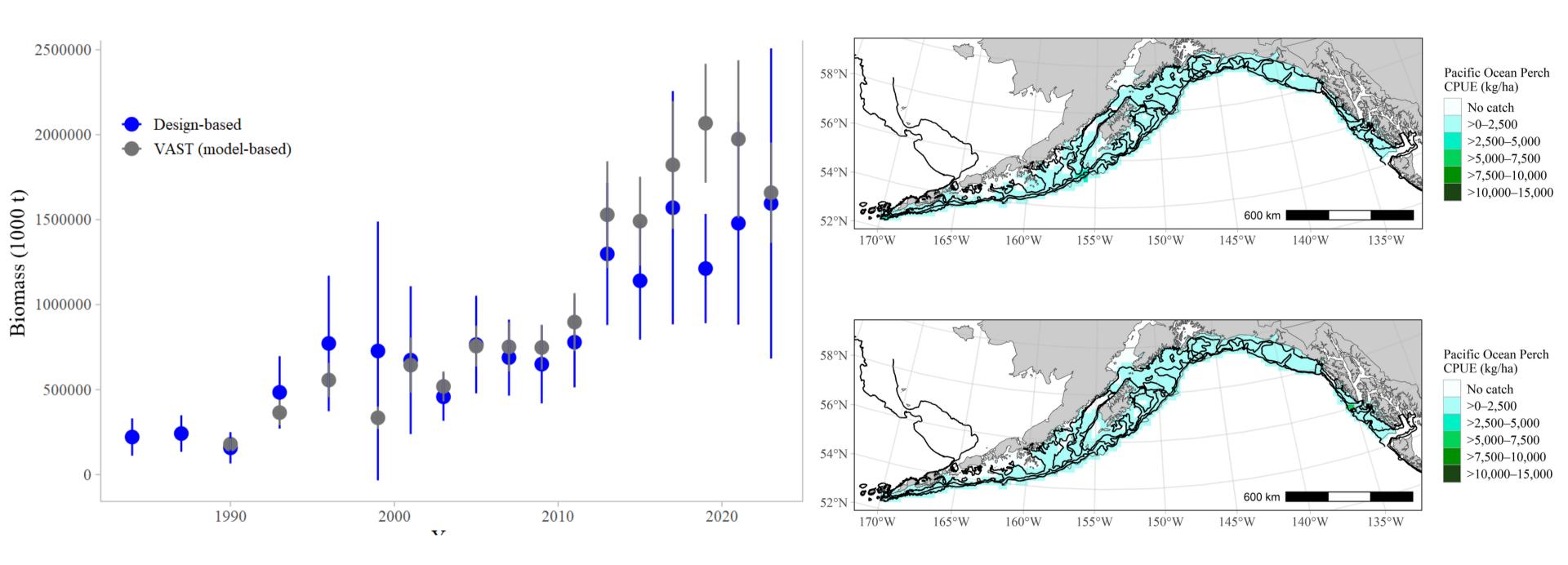


Survey Age Composition Data





#### GOA Trawl Survey Data





#### Model Summary

No changes from 2021 (Hulson et. al) **Software** 

Bespoke ADMB Model

General

Single-sex, age
structured (29+)
Logistic maturity, fit to
data
Time blocked fishery
selex

**Approach** 

Operational update
Size-age matrices
updated
Time on SS explorations



#### Model Results

**Model fits** 

Parameters & Derived Quants

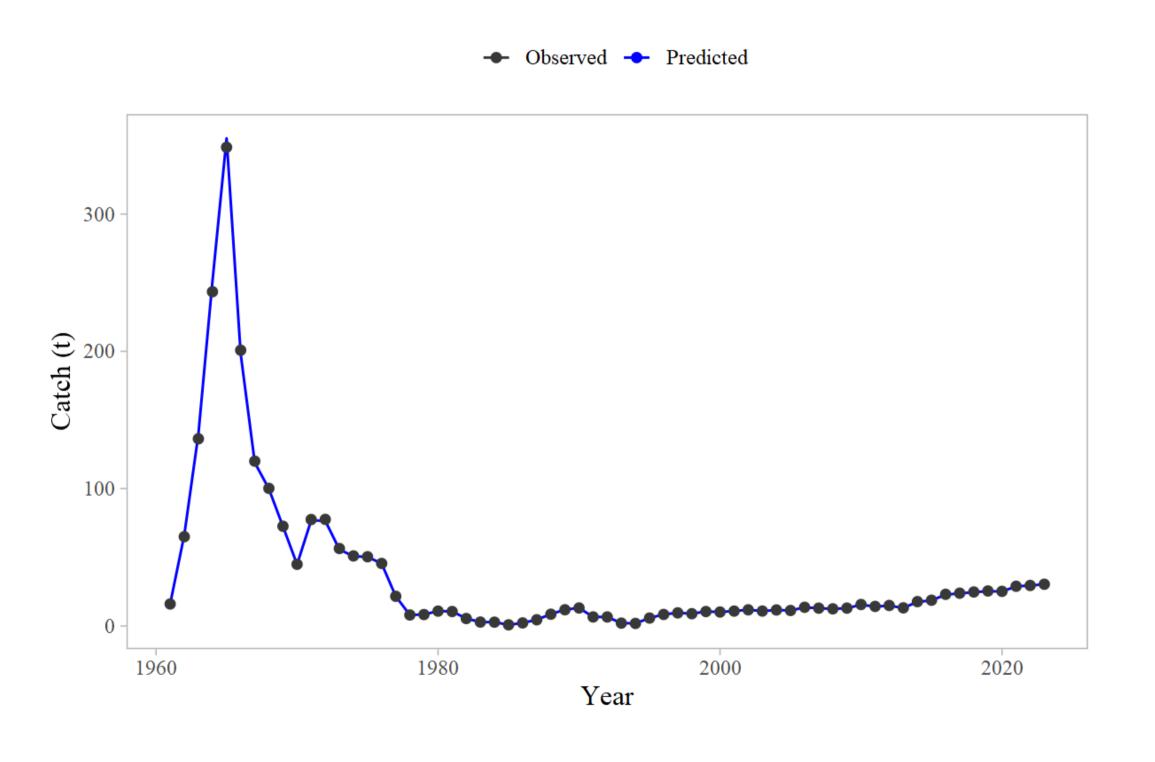
Retrospectives, sensitivities

Projections & Risk Table

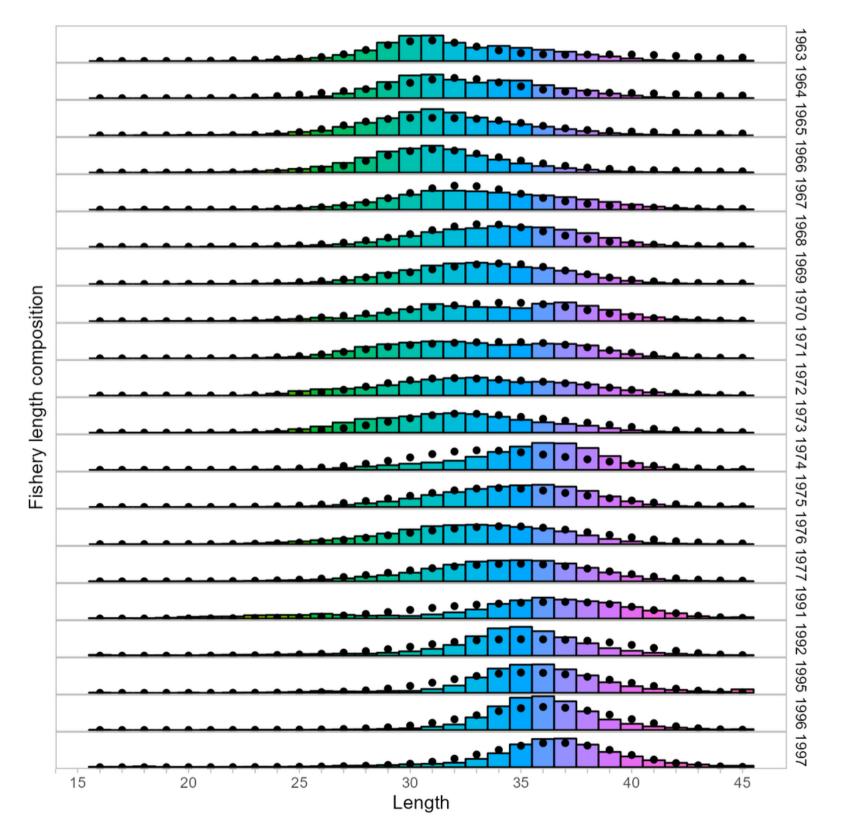
Gaps/Research



#### Model Fit: Catches

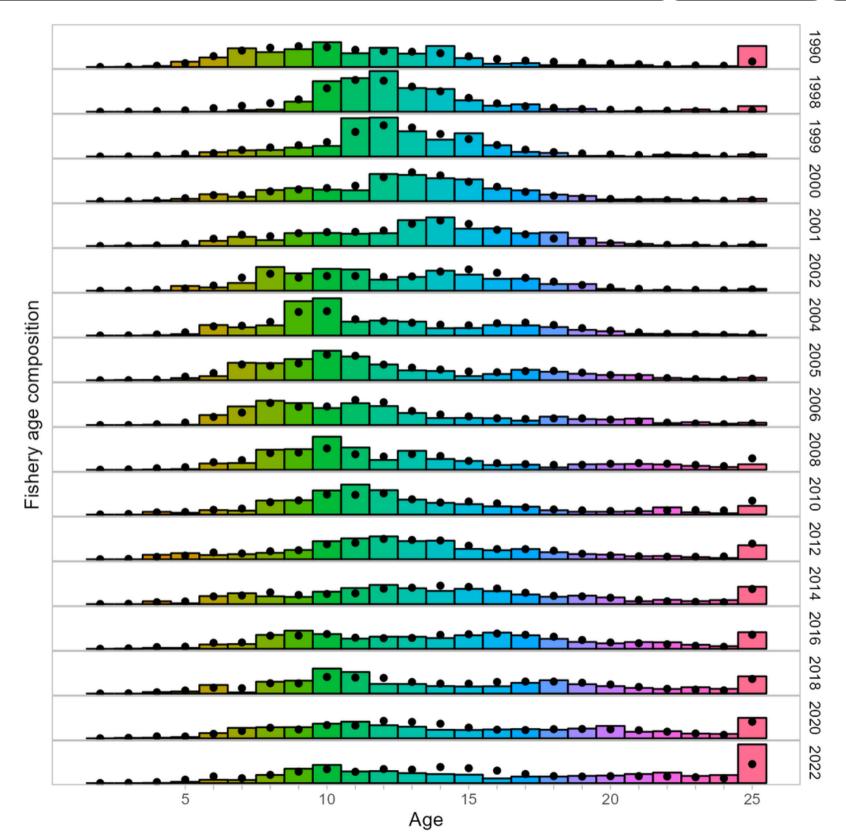


## Model Fit: Fishery Lengths



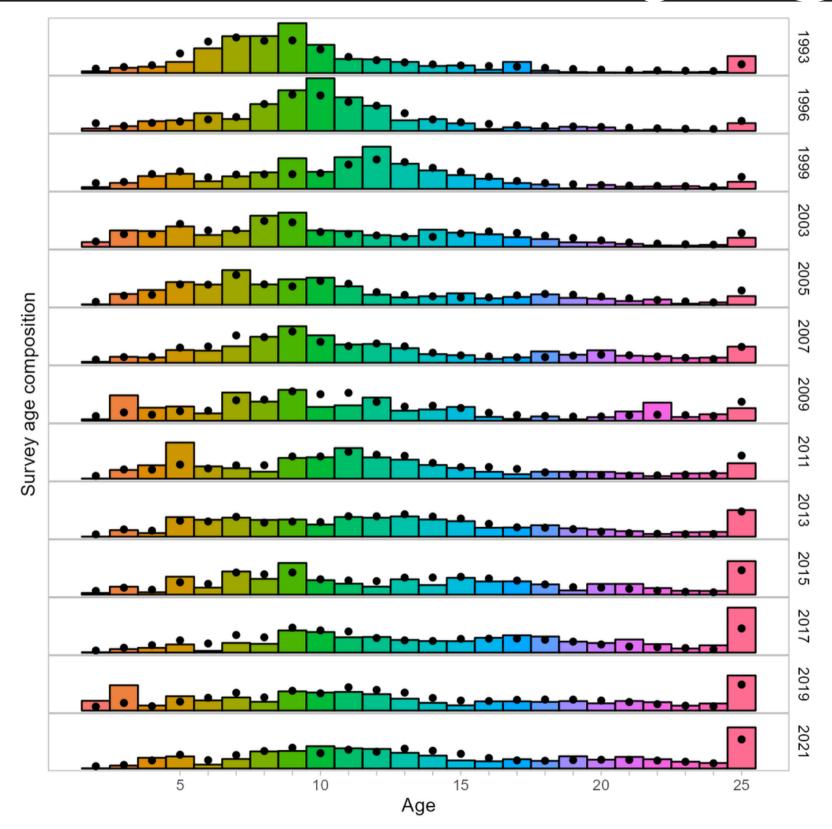


#### Model Fit: Fishery Ages



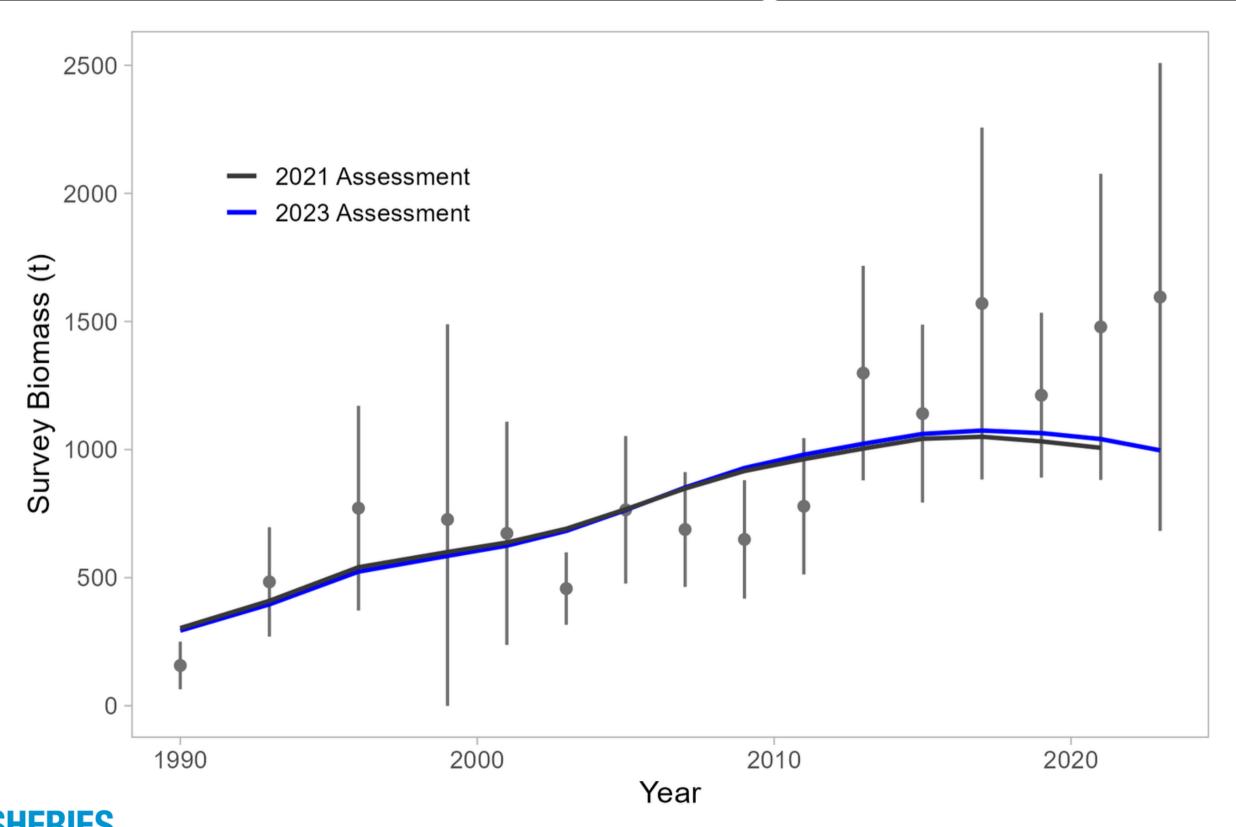


#### Model Fit: Survey Ages

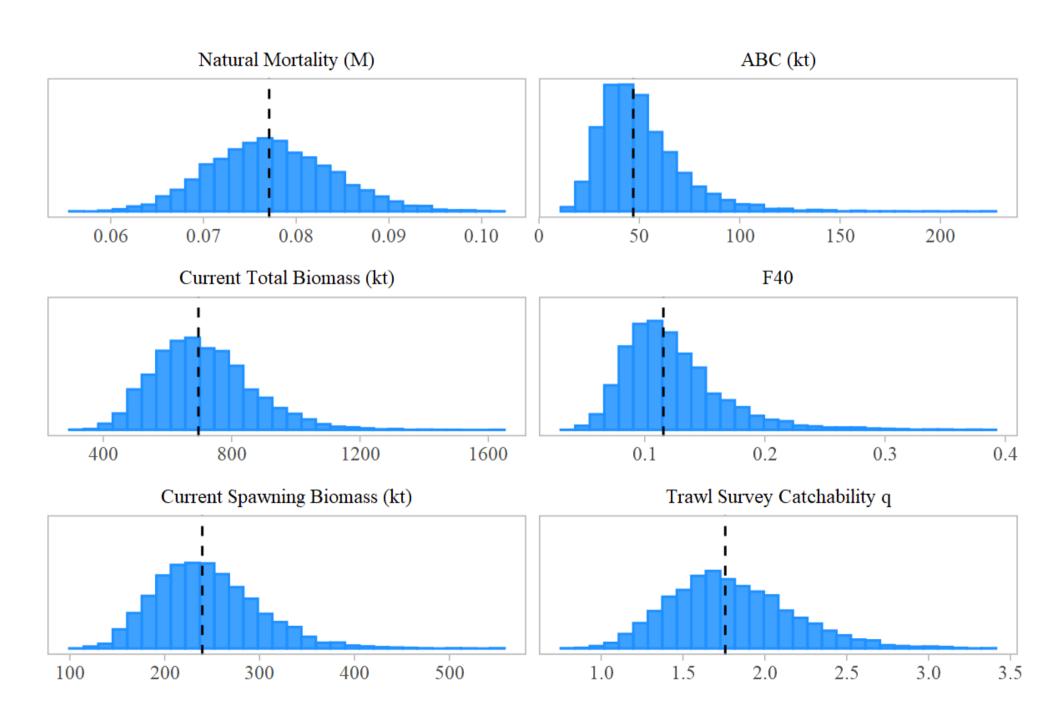




#### Model Fit: Survey Biomass



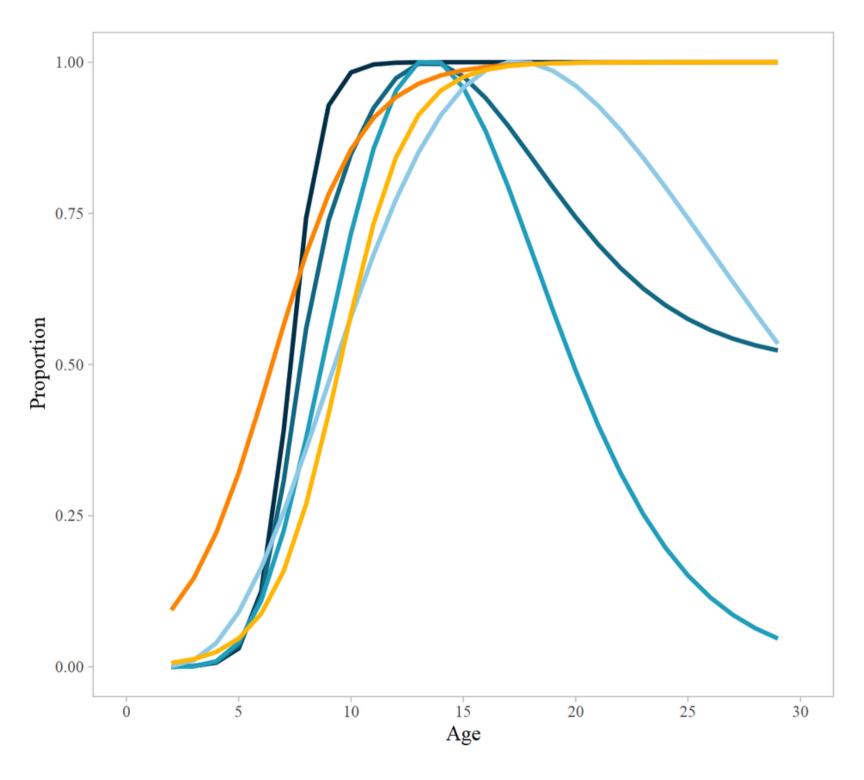
#### Key Parameters





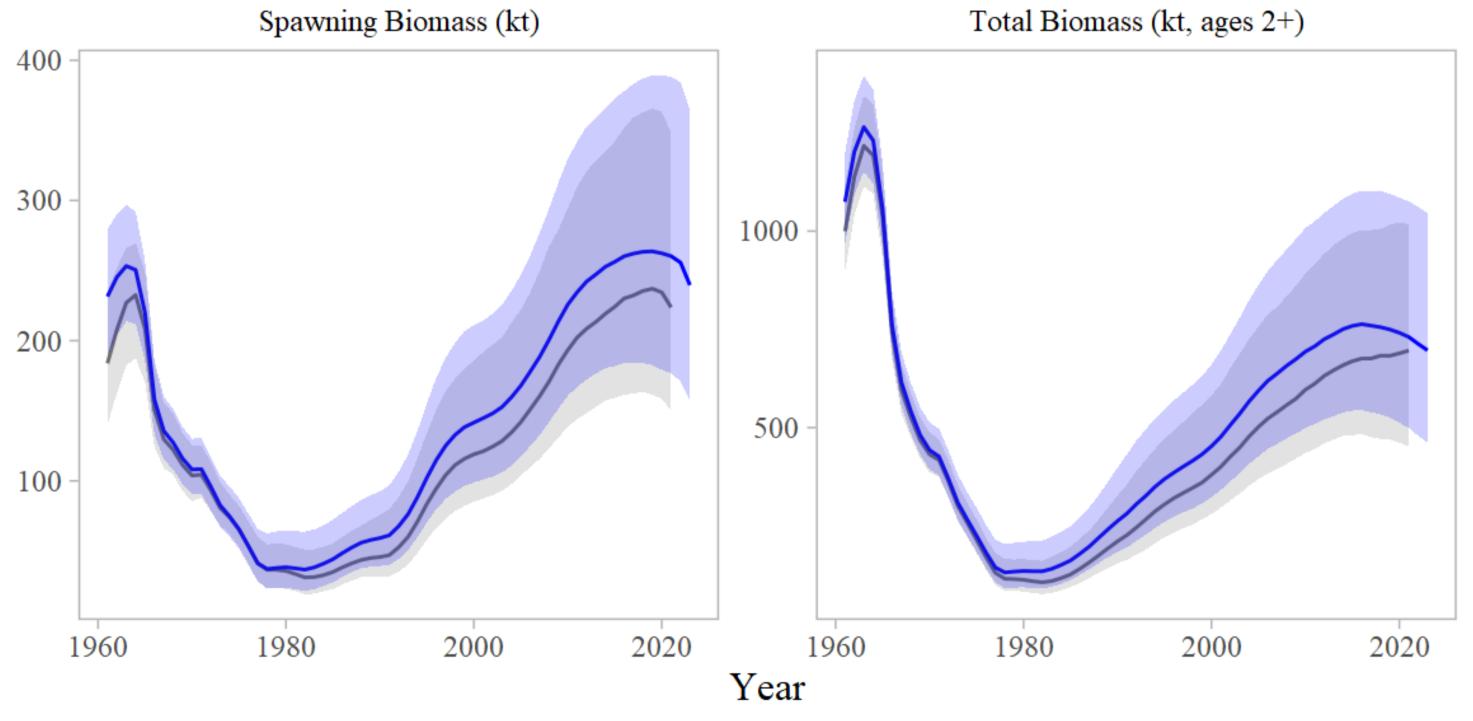
#### Selectivity Curves





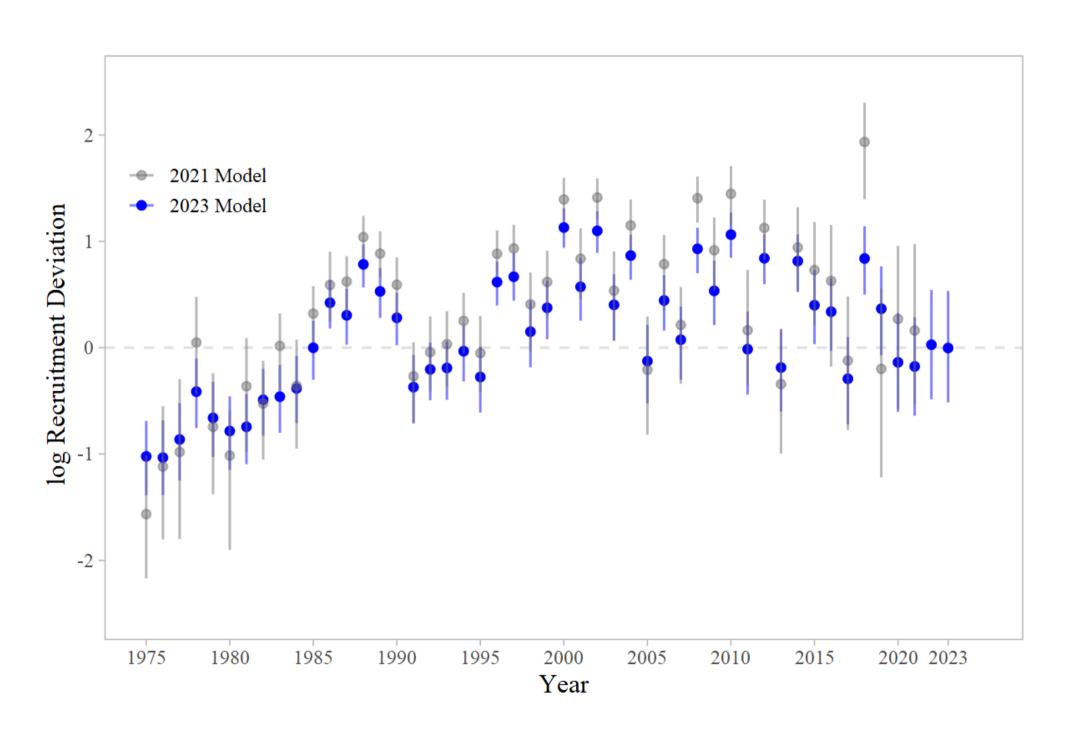


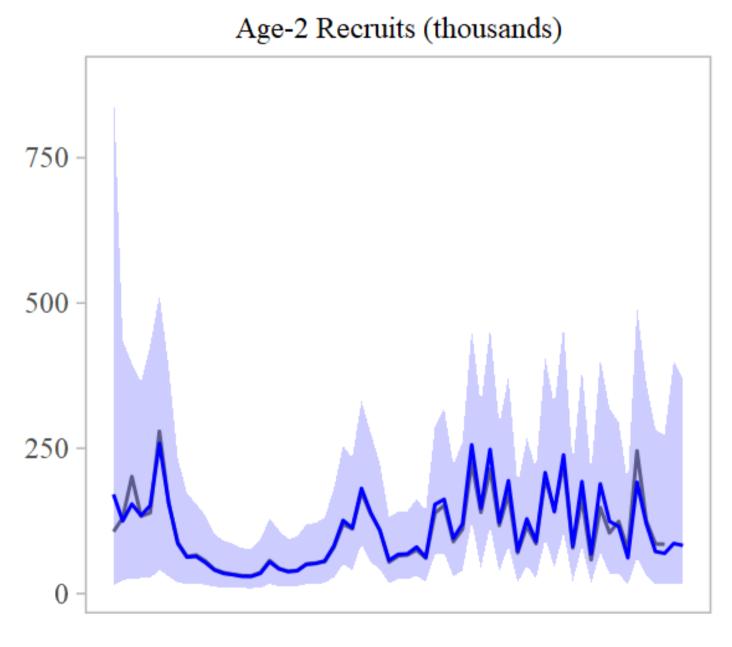
#### Time Series: SSB & Total Biomass





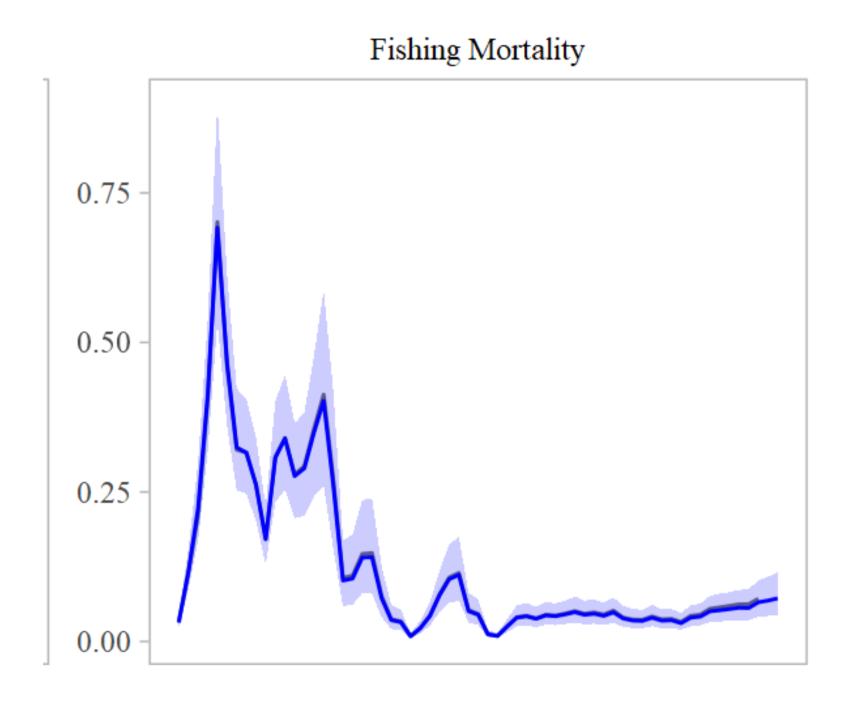
#### Time Series: Recruitment





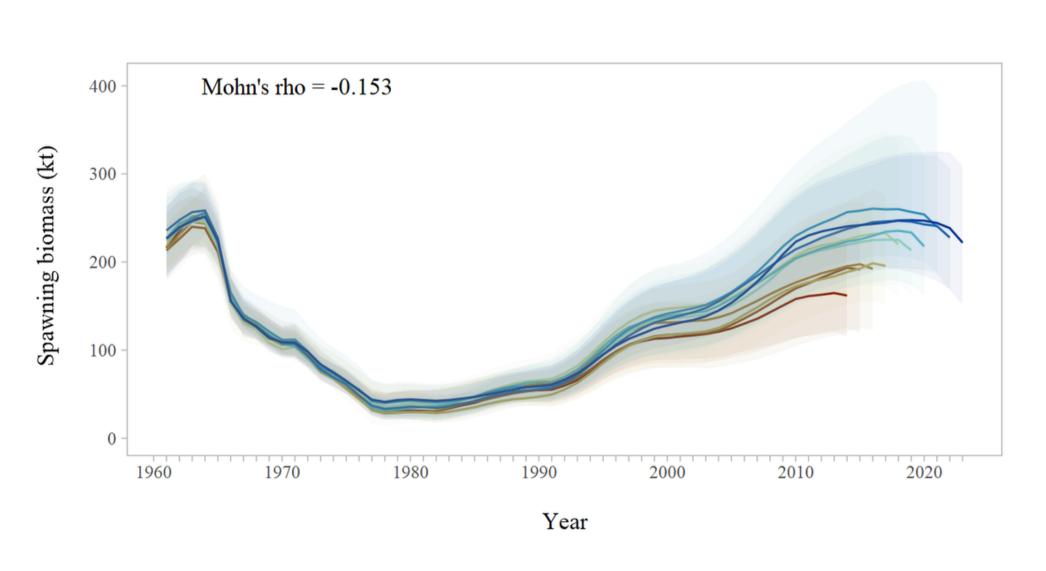


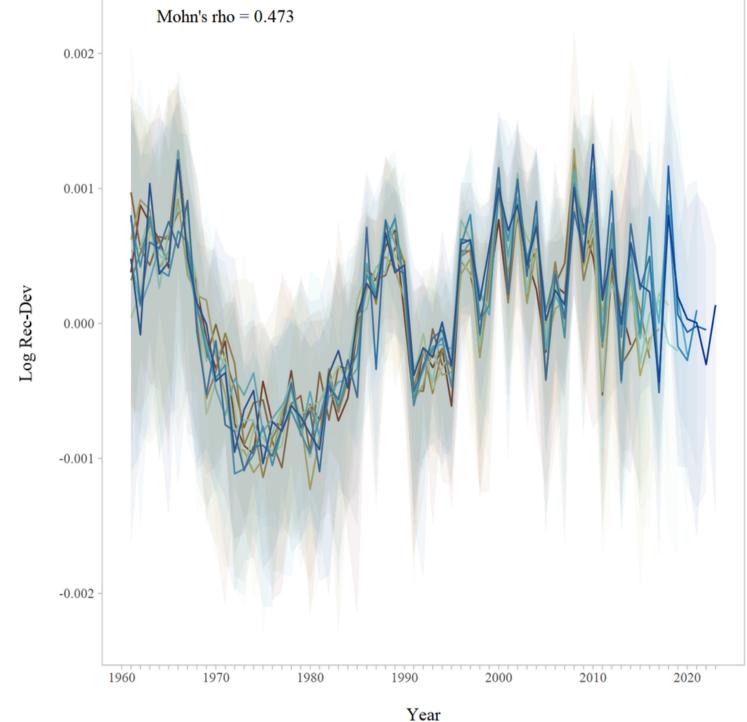
#### Time Series: Fishing Mortality





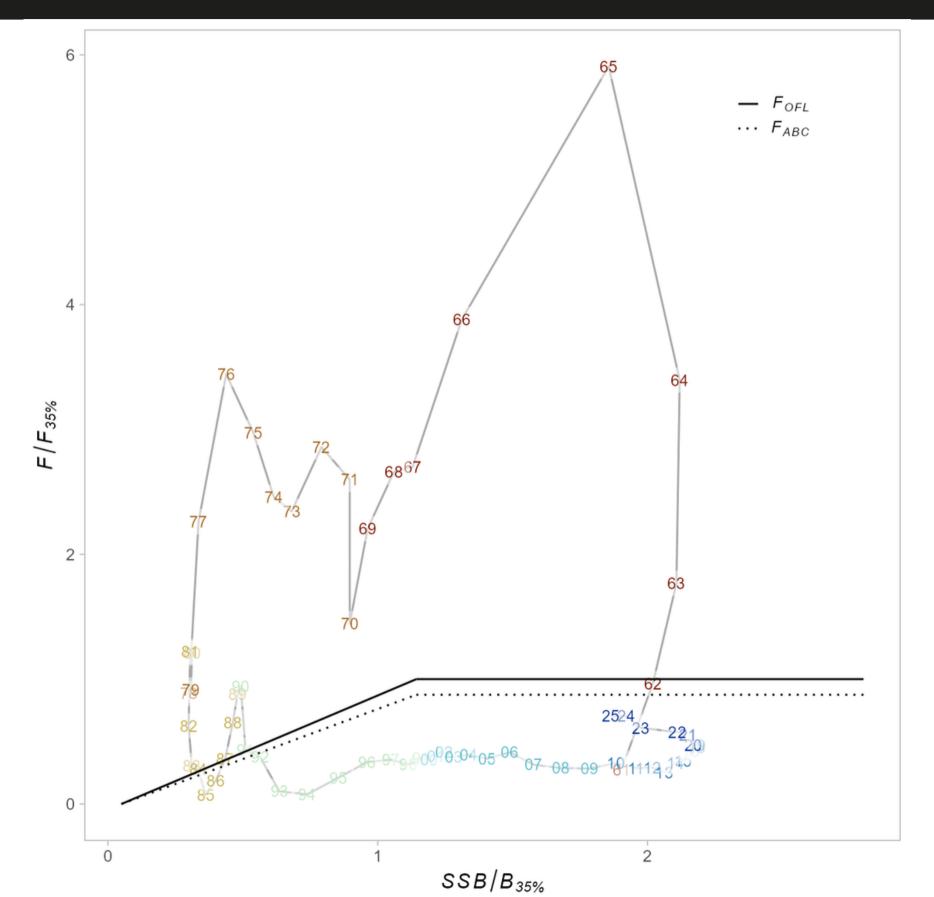
#### 10-year Retrospectives







#### Phase Plane



#### Risk Table



**Assessment** 

Level 2 strong, negative retro



#### **PopDy & Fishery**

Level 2

above-avg. recruitment, underfit surveys



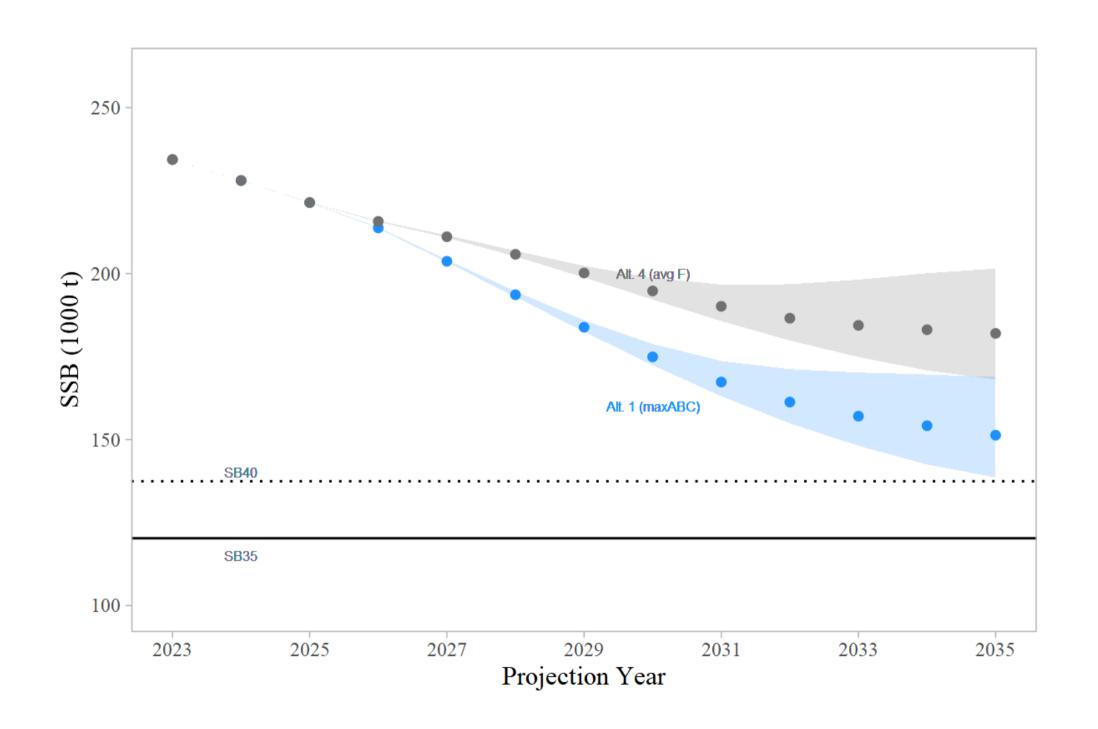
#### **Environment**

Level 1

moderate thermal conditions



## Projection



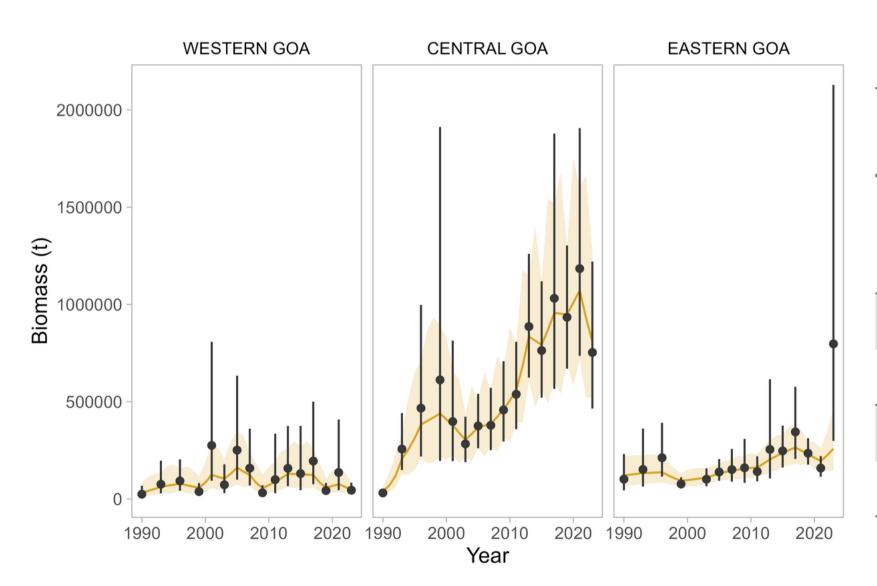


#### Harvest Recommendation

	As estimated or specified <i>last</i> year for:		As estimated or recommended <i>this</i> year for:	
Quantity/Status	2023	2024	2024*	2025*
M (natural mortality)	0.075	0.075	0.074	0.074
Tier	3a	3a	3a	3a
Projected total (age 2+) biomass (t)	636,129	621,249	650,027	628,753
Projected female spawning biomass (t)	210,795	205,713	228,030	221,384
${f B}_{I00\%}$	331,917	331,917	343,618	343,618
$B_{40\%}$	132,767	132,767	137,447	137,447
B <sub>35%</sub>	116,171	116,171	120,266	120,266
$F_{OFL}$	0.12	0.12	0.12	0.12
maxF <sub>ABC</sub>	0.10	0.10	0.10	0.10
F <sub>ABC</sub>	0.10	0.10	0.10	0.10
OFL (t)	44,302	43,117	47,466	45,835
maxABC (t)	37,193	36,196	39,719	38,354
ABC (t)	37,193	39,196	39,719	38,354
	As determined <i>last</i> year for:		As determined this	
			year for:	
Status	2022	2023	2023	2024
Overfishing	No	n/a	No	n/a
Overfished	n/a	No	n/a	No
Approaching overfished	n/a	No	n/a	No



#### Apportionment



REMA-derived apportionment (%)		4.5	72.4	23.1		100
Year	Quantity	Western	Central	W. Yakutat	E. Yakutat/ SEO	Total
2024	ABC (t)	1,787	28,757	2,110	7,065	39,719
2025	ABC (t)	1,726	27,768	2,038	6,822	38,354
2024	OFL (t)	39,023			8,443	47,466
2025	OFL (t)	37,682			8,153	45,835



# Data Gaps & Future Research

- Transition to SS Model
- Deeper exploration of selex & data weighting





## Thank you maia.kapur@noaa.gov





